

SPECIAL JOINT MEETING WITH THE MENLO PARK PLANNING COMMISSION AGENDA

Date: 6/20/2023 Time: 5:00 p.m.

Locations: Zoom.us/join - ID# 890 3919 2702,

City Council Chambers

751 Laurel St., Menlo Park, CA 94025 and

Belle Haven Branch Library

413 lvy Dr., Menlo Park, CA 94025

City Councilmember Combs will be participating from: 739 St. Charles Ave. NE Atlanta, GA 30306

Members of the public can listen to the meeting and participate using the following methods. If you have issues viewing the meeting, please email the city clerk at jaherren@menlopark.gov.

How to participate in the meeting

- Submit a written comment online up to one-hour before the meeting start time:
- city.council@menlopark.gov
- Access the meeting real-time online at:

Zoom.us/join - Meeting ID 890 3919 2702

• Access the meeting real-time via telephone at:

(669) 900-6833

Meeting ID 890 3919 2702

Press *9 to raise hand to speak

Watch meeting:

- Cable television subscriber in Menlo Park, East Palo Alto, Atherton and Palo Alto: Channel 26
- City Council Chambers
- Belle Haven Branch Library available in English and Spanish

Subject to Change: The format of this meeting may be altered or the meeting may be cancelled. You may check on the status of the meeting by visiting the city website menlopark.gov. The instructions for logging on to the webinar and/or the access code is subject to change. If you have difficulty accessing the webinar, please check the latest online edition of the posted agenda for updated information (menlopark.gov/agendas)

Special Session

- A. Call To Order
- B. Roll Call
- C. Closed Session

City Council and Menlo Park Planning Commission Joint Special Meeting Agenda June 20, 2023

Page 2

C1. Closed session conference with labor negotiators pursuant to Government Code §54957.6 regarding labor negotiations with the Service Employees International Union Local 521 (SEIU), American Federation of State, County, and Municipal Employees Local 829 (AFSCME), and Confidential employees

Agency designated representatives: City Manager Justin I.C. Murphy, Administrative Services Director Brittany Mello, Assistant City Manager Stephen Stolte, City Attorney Nira Doherty, Special Counsel Charles Sakai

Not a California Environmental Quality Act (CEQA) project.

- D. Call To Order
- E. Roll Call
- F. Study Session
- F1. Receive an overview and provide feedback on the draft General Plan Environmental Justice and Safety Elements and provide direction/confirmation for next steps (Staff Report #23-142-CC) (Informe de Personal #23-142-CC) (Presentation)

 Not a CEQA project.

G. Adjournment

At every regular meeting of the commission, in addition to the public comment period where the public shall have the right to address the commission on any matters of public interest not listed on the agenda, members of the public have the right to directly address the commission on any item listed on the agenda at a time designated by the chair, either before or during the commission's consideration of the item.

At every special meeting of the commission, members of the public have the right to directly address the commission on any item listed on the agenda at a time designated by the chair, either before or during consideration of the item. For appeal hearings, appellant and applicant shall each have 10 minutes for presentations.

If you challenge any of the items listed on this agenda in court, you may be limited to raising only those issues you or someone else raised at the public hearing described in this notice, or in written correspondence delivered to the City of Menlo Park at, or before, the public hearing.

Any writing that is distributed to a majority of the commission by any person in connection with an agenda item is a public record (subject to any exemption under the Public Records Act) and is available by request by emailing the city clerk at jaherren@menlopark.gov. Persons with disabilities, who require auxiliary aids or services in attending or participating in commission meetings, may call the City Clerk's Office at 650-330-6620.

Agendas are posted in accordance with California Government Code §54954.2(a) or §54956. Members of the public can view electronic agendas and staff reports by accessing the city website at menlopark.gov/agendas and can receive email notification of agendas by subscribing at menlopark.gov/subscribe. Agendas and staff reports may also be obtained by contacting the city clerk at 650-330-6620. (Posted: 6/15/2023)

AGENDA ITEM F-1 Community Development



STAFF REPORT

City Council
Meeting Date: 6/20/2023
Staff Report Number: 23-142-CC

Study Session: Receive an overview and provide feedback on the

draft General Plan Environmental Justice and Safety Elements and provide direction/confirmation

for next steps

Recommendation

Staff recommends that the City Council and Planning Commission receive an overview and provide feedback on the City's draft General Plan Environmental Justice and Safety Elements and provide direction/confirmation for next steps.

Policy Issues

The City is committed to advancing equity and addressing potential environmental health risks in Menlo Park. This is in line with Senate Bill 1000 (2016) which requires the adoption or review of an Environmental Justice Element (or environmental justice goals, policies and programs in other elements) upon the adoption or revision of two or more General Plan elements. The City is developing its first Environmental Justice Element and concurrently updating the Safety Element for compliance with Senate Bill 379 (2015) and State-required topics such as climate change adaptation and resiliency, and increased attention to wildfire and evacuation routes. The City adopted a Housing Element for the 2023 to 2031 planning period (6th Cycle) Jan. 31 and is currently addressing comments from the California Department of Housing and Community Development (HCD) received April 7. Proposed modifications to the Housing Element are anticipated to be discussed by the City Council at its June 27 meeting.

Background

The Housing Element for the 2023 to 2031 planning period, the preparation of the Environmental Justice Element, and the update of the Safety Element, collectively known as the Housing Element Update project, is a City Council priority. Beginning in 2021, the project has been a multiyear effort led in combination by staff and a team of consultants managed by the M-Group (see Attachment A for project webpage). At the onset of the project, the City Council identified three main goals of the project: balanced community, affordability focused and social justice. The City also committed to development of Menlo Park's first Environmental Justice Element to advance equity and protect human health.

On Dec. 12, 2022, the City published the draft Environmental Justice and Safety Elements, following before outreach and engagement efforts discussed further in this report. The draft Environmental Justice and Safety Elements are provided as Attachments B and C, respectively. Along with the publication of the draft elements, an executive summary was prepared in English and Spanish (Attachment D).

On Jan. 31, the City Council adopted the 2023 to 2031 Housing Element (Attachment E) and certified the subsequent environmental impact report (SEIR), which covers the Housing Element Update project.

On Feb. 9 and 10, two community meetings, one in English and one in Spanish, were held at the Belle Haven Branch Library. These meetings provided an overview of the Environmental Justice and Safety Elements; revisited findings from community input to date; reviewed and discussed goals, policies and programs; and provided a forum for sharing and receiving feedback on the draft Elements. Nearly 100 individuals in total attended the meetings. The English and Spanish meeting presentation slides and video, as well as the information packets distributed, are provided as Attachments F through K.

Environmental Justice Element overview

The purpose of the Environmental Justice Element (commonly abbreviated as EJ Element) is to identify and address public health risks and environmental justice concerns, as well as foster the wellbeing of Menlo Park residents living in underserved or disadvantaged communities, discussed below. The element focuses on fair treatment and meaningful involvement for people of all races, cultures, incomes, and national origins with respect to the development, adoption, implementation and enforcement of environmental laws, regulations and policies.

The EJ Element's purpose and focus aligns with the regulatory context for EJ Elements established by State law. Further, there is a concept known as the "social determinants of health" that drives the goals, policies, and programs of the EJ Element and reflects what the City and community seek to prioritize for environmental justice. The regulatory context for EJ Elements and the social determinants of health are summarized below. Please refer to the Introduction section of the draft EJ Element for additional detail.

Regulatory context

There are several state laws that guide EJ Element development, outlined below.

- Senate Bill 1000 (SB 1000) 2016
 - Local governments are required to analyze whether or not they have "Disadvantaged Communities"—the State of California-defined term—or "Underserved Communities"—the Menlo Park-preferred term—in their jurisdictions, and if there are, then the agency must develop an Environmental Justice Element.
 - Throughout the EJ Element, "Underserved Communities" is used and is understood to be the same as the State-defined term "Disadvantaged Communities," which is only used when quoting or referring to state law.
 - There are seven topic areas required to be addressed by EJ Element goals, policies and programs, as shown in Table 1 below.

Table 1: EJ element topic areas				
Topic area	Description			
Prioritize the needs of underserved communities	The EJ Element is a document that seeks to reduce or remove local disparities and inequities that exist by addressing and improving the social determinants of health in the underserved community neighborhoods.			
Reduce pollution exposure	Pollution exposure occurs daily in nearly every community and can cause or worsen negative health outcomes. Menlo Park is striving for a physical environment that supports everyone's good health and quality of life.			
Improve access to public facilities	Quality access to public facilities and recreation opportunities has health-supporting benefits and encourages stronger connections between community members and their local government.			
Promote food access	Having good food access means that food is affordable, nutritious, and within an accessible distance from home.			
Promote safe and sanitary housing	Housing that is stable, in good repair, and suitable to different lifestyles is essential for individual and community wellbeing.			
Promote physical activity	A physically active lifestyle has health-supporting benefits.			
Promote civic engagement	Creating transparency and increasing public engagement in local government planning and decision-making processes encourages more balanced policies and outcomes, and promotes awareness for all community members.			

- Assembly Bill 1553 (AB 1553) 2001
 - The Governor's Office of Planning and Research (OPR) is the coordinating agency for environmental
 justice efforts and defines environmental justice as "the fair treatment of people of all races, cultures,
 and incomes with respect to the development, adoption, implementation and enforcement of
 environmental laws, regulations and policies." Menlo Park's EJ Element follows OPR guidance for EJ
 Element development.
- Health and Safety Code Section 39711
 - The California Code defines disadvantaged communities and gives the California Environmental Protection Agency (EPA) the responsibility for identifying such communities for investment opportunities. Menlo Park's EJ Element uses the California Code definition for disadvantaged communities and uses the EPA's tools for analysis, in conjunction with public input.¹

Drivers of environmental injustice and social determinants of health

Every aspect of people's lives has implications for their health. Beyond access to and quality of health care, the characteristics of the neighborhoods where people live, work, play, learn and pray influence their

1

¹ Health and Safety Code Section 39711(a) provides in part that "disadvantaged communities" shall be identified based on geographic, socioeconomic, public health, and environmental hazard criteria, and may include, but are not limited to, either of the following: (1) Areas disproportionately affected by environmental pollution and other hazards that can lead to negative public health effects, exposure, or environmental degradation. (2) Areas with concentrations of people that are of low income, high unemployment, low levels of homeownership, high rent burden, sensitive populations, or low levels of educational attainment

behaviors, experiences, and physical health in different ways. Health is heavily influenced by factors in a community that are not typically addressed by the health care system. These community and location-based factors make up the "social determinants of health" (refer to Figure EJ-1 on Page EJ-10 within the draft EJ Element, Attachment B, for an illustrative graphic). Some people live in relatively healthy neighborhoods with characteristics that mostly support healthy living, such as landscapes that promote active lifestyles, access to medical care, clean housing and availability of nutritious food. On the other hand, relatively less healthy neighborhoods have a combination of physical, social, and economic conditions that can create significant barriers to health such as unhealthy housing, poor access to healthy food, inadequate or poorly maintained public spaces, unsafe streets, under-resourced schools and concentrated poverty. This complex web of social determinants of health points to a common outcome: poorer and racialized people generally live shorter lives in worse health and under worse conditions than more affluent people who are not racialized. The EJ Element is a document that seeks to reduce or remove local disparities and inequities that exist by addressing and improving the social determinants of health in the underserved community neighborhoods.

Identifying underserved communities

Disadvantaged communities, a defined term, are areas throughout California that suffer from a combination of economic, health and environmental burdens. These burdens include poverty, pollution, and social and health indicators of risk and stress. Throughout the EJ Element, "Underserved Communities" is used and is understood to be the same as the State-defined term "Disadvantaged Communities," which is only used when quoting or referring to state law. In accordance with OPR's EJ Element guidelines, which recommend a "thorough screening analysis" and incorporation of community outreach, the project team evaluated the entire city and identified two underserved communities, Belle Haven and the Bayfront, generally the portion of Menlo Park located north of US-101 and within City Council District 1. Belle Haven and the Bayfront suffer from a combination of economic, health and environmental burdens; are disproportionately more Hispanic and Black than the rest of the city; and are made up of households that have been historically underrepresented in the planning process (and civic processes generally) in Menlo Park². For more information, please refer to the existing setting section and Appendix EJ-A, Neighborhood Profiles of Environmental Justice Considerations, within the draft EJ Element (Attachment B).

Draft Environmental Justice element structure, goals, policies and programs
The Environmental Justice Element is an entirely new element for Menlo Park's General Plan and is organized into the following sections:

- Existing setting: This section identifies neighborhoods in Menlo Park that have concentrations of poverty and pollution that lead to disproportionately high rates of poor health outcomes. These neighborhoods are designated as "Underserved Communities" in the document.
- Environmental Justice outreach: This section provides an overview of key findings from community engagement performed throughout the development of the element, as well as a discussion of engagement methodology.
- Goals, policies and programs: This section includes actions the City will take to prioritize underserved communities and address the environmental injustices identified through the existing conditions analysis and community engagement.
- Appendices: The appendices include supporting documents that provide more details on methodology or additional reports produced as part of the development of the element.

² Communities of color are disproportionately living in low and moderate-resource areas. Within Menlo Park, the Hispanic/Latinx population consists of over half of the population living in low or moderate resource areas but only makes up seven percent of the population living in high resource areas (ABAG/MTC Housing Needs Data Report, April 2021).

The draft EJ Element has seven overarching goals and associated policies and programs that support the goals, similar to other General Plan elements. Below is a description of the goals, policies, and programs that comprise the EJ Element.

- Goals: Broad actions Menlo Park will pursue to work toward environmental justice.
- Policies: Focused principles to guide decision-making that Menlo Park is adopting in order to achieve goals.
- Programs: Precise steps that Menlo Park will take in furtherance of policies and goals.

The EJ Element goals listed below align with statutory requirements and create a framework within which Menlo Park-specific policies and programs are being developed.

- EJ Element Goal 1: Address unique and compounded health risks
- EJ Element Goal 2: Reduce pollution exposure and eliminate environmental inequities
- EJ Element Goal 3: Equitably provide appropriate public facilities to individuals and communities
- EJ Element Goal 4: Promote access to affordable, healthy and high-quality foods
- EJ Element Goal 5: Provide safe and sanitary homes for all residents
- EJ Element Goal 6: Encourage physical activity and active transportation
- EJ Element Goal 7: Create equitable civic and community engagement

Because this is the City's first endeavor to develop an EJ Element, it is acknowledged that this new long-range planning document is a starting point to evaluate and do things differently, with increased awareness, focus, intention and action toward environmental justice. It is the intent of the EJ Element to prioritize actions that will yield the greatest health improvements and the greatest reductions in health inequities in Menlo Park's Underserved Communities. Achieving these goals will also require future efforts that build on the successes and challenges experienced during implementation of the policies and programs in this EJ Element. To ensure the City can respond to these successes and challenges, as well as address the changing needs and interests of Menlo Park's Underserved Communities, the document is envisioned as a living, iterative element of the General Plan. To enable this, the EJ Element will establish an implementation and tracking plan. This plan will include guidance such as departments responsible for implementation, potential partners and anticipated funding sources; actions to track progress toward goals and regularly report that progress publicly; and processes to revise the element as needed to reinforce successes and address challenges over time.

Safety Element overview

The purpose of the Safety Element is to identify and appraise risks in the community and provide high-level strategies for mitigating risks and ensuring the wellness of the community, city services and infrastructure. The Safety Element was adopted May 21, 2013, and since then, State law requires safety elements to include climate change adaptation and resiliency and increased attention to wildfire and evacuation routes. Per the approved scope and budget, the update to the Safety Element purposely focuses on these topics in response to State law. The City has a combined Open Space and Conservation, Noise and Safety Elements document. The update work focuses on the Safety Element; the Open Space and Conservation and Noise Elements are unchanged.

Regulatory context

A Safety Element is required to identify unreasonable risks and provide policies for the protection of the community from such risks (Gov. Code § 65302(g)(1)). The traditional risks entailed are slope instability, seismic risks, flooding and fire. Since the previous Safety Element was adopted, there have been several regulatory updates, listed and summarized below.

- Senate Bill 1241 (SB 1241) 2012
 - Regarding wildfire hazards specifically, jurisdictions in a State Responsibility Area (SRA) or

jurisdictions with Very High Fire Hazard Severity Zones (VHFHSZ), are required to revise their Safety Element to include information about wildfire hazards and risks, as well as goals, policies, objectives and implementation measures for the protection of the community from unreasonable fire risk.

- Menlo Park does not fall in an SRA or VHFHSZ. SB 1241 does not apply to Menlo Park's Safety Flement
- Senate Bill 379 (SB 379) 2015
 - Jurisdictions are required to complete a vulnerability assessment; develop adaptation and resilience goals, policies and objectives; and develop a set of feasible implementation measures addressing climate change adaptation and resiliency.
- Senate Bill 1035 (SB 1035) 2018
 - Jurisdictions must review and update the Safety Element, as needed, upon each revision of the Housing Element or Local Hazard Mitigation Plan (LHMP), but not less than once every eight years.
- Senate Bill 99 (SB 99) 2019
 - Identify residential developments without at least two emergency evacuation routes.
- Other regulatory context: Assembly Bill 747 (2019) requires local jurisdictions that have not adopted a LHMP before Jan. 1, 2022 to identify evacuation routes and their capacity, safety, and viability under a range of emergency scenarios in the Safety Element. Assembly Bill 1409 (2021) added the requirement to also identify evacuation locations. Menlo Park is part of the San Mateo County Multijurisdictional LHMP adopted in 2021, before Jan. 1, 2022. Therefore, the information required by AB 747 and AB 1409 do not apply to the current update of the Safety Element. However, this analysis will be required upon the next revision of the LHMP, which is updated at least every five years.

The Safety Element is supported by San Mateo County's 2021 Multijurisdictional LHMP, the City of Menlo Park's 2030 Climate Action Plan (CAP), and San Mateo County's 2015 Emergency Operations Plan (EOP). Information for the aforementioned documents is provided in Attachments L through N.

Draft Safety Element goals, policies and programs

The update to the Safety Element includes new and modified policies and programs under the existing Safety Element Goal S1: Assure a Safe Community.³ Safety Element policies cover the topic areas listed below and specific implementing programs are associated with these topics. The list below highlights new policies and programs, but the document also includes various other modified and updated policies and programs.

- General safety
 - New Policy: mitigation and disaster recovery funding
- · Geologic and seismic safety
- Hazardous materials
- Flood control, tsunami and dam safety
- Fire safety
- Public safety and emergency response
 - New Policy: Public health; heat adaptation
 - New Programs: Senior outreach; public communication; public heat respite; heat island minimization; emergency preparedness for sensitive populations

³ The Safety Element organizes all policies and programs under one overarching goal: Goal S1 – Assure a Safe Community: Minimize risk to life and damage to the environment and property from natural and human-caused hazards, and assure community emergency preparedness and a high level of public safety services and facilities.

Safety Element revisions also include updated information regarding hazardous waste and cleanup sites. In accordance with SB 379, the Safety Element draws from the 2021 LHMP to provide a vulnerability assessment; develop adaptation and resilience goals, policies and objectives; and develop a set of feasible implementation measures addressing climate change adaptation and resiliency. In accordance with SB 99, the Safety Element includes new mapping identifying residential developments without at least two emergency evacuation routes.

Community outreach and engagement

Throughout the Housing Element Update project, community outreach and engagement have been a significant and influential component of the work to develop the EJ and Safety Elements. The City is committed to an inclusive and equitable planning process. An inclusive and equitable planning process allows community members, especially residents of underserved communities, to provide input and contribute to the development of these long range planning documents. In March 2022, the City Council approved a professional services agreement amendment to include the addition of Climate Resilient Communities (CRC) and ChangeLab Solutions to the project team for expanded community outreach and additional expertise in preparing the EJ and Safety Elements. The City of Menlo Park conducted community outreach and engagement on its own as well as partnering closely with CRC, an organization that is intentionally focused and specialized in outreach and engagement efforts for underserved communities. Outreach has included community meetings, pop-ups, English-Spanish translation/interpretation services, monolingual meetings in English or Spanish, door-to-door canvassing, surveys and more. Whenever possible, outreach has been conducted with the intent to "meet people where they are" to increase participation, engagement, and build relationships with the community. The below list highlights community outreach and key documents release dates for the EJ and Safety Elements completed thus far.

- March through June 2021: Countywide LHMP Plan outreach events (12), including one focus group on sustainability and resiliency with Spanish language translation, and another focused on East Palo Alto, Belle Haven and North Fair Oaks; two virtual public workshops covering risk assessment and a review of the draft plan; and public meetings throughout the county, which reached over 600 people combined
- June 2021: CRC community event for the Countywide LHMP
- July 2021: Housing Element Update project introduction webinar
- August 2021: Housing Element Update project survey
- August 2021: Virtual community meeting: Housing Equity, Safety and Environmental Justice
- August 2021: Pop-up events: downtown farmers market (2), Belle Haven Shopping Center, Mi Tierra Linda
- April 2022: Neighborhood profiles of Environmental Justice considerations released
- April 2022: Hybrid community meeting: Introduction to Environmental Justice and Safety
- May 2022: CRC-led outreach meetings in Belle Haven (3)
- May through July 2022: Environmental Justice and Safety survey
- December 2022: Draft Environmental Justice and Safety Elements released
- February 2023: Community meetings: Environmental Justice and Safety Elements (2)

Analysis

Study sessions outline

To complement and build upon completed community outreach and engagement activities, two study sessions are proposed with focus on the Environmental Justice and Safety Elements. The study sessions are described below.

- Study session one (June 20)
 - The purpose of the first study session is to present an overview of the Environmental Justice and

Safety Elements; the regulatory context that guides the elements; the community outreach and engagement completed thus far; and the feedback themes received. The project team will present a recommended refinement framework for transforming the community feedback received on the public review drafts into action through a revised draft of each element. The project team seeks guidance/confirmation from the City Council and Planning Commission regarding the recommended refinement framework and next steps. The elements would be revised over the summer and tentatively brought for consideration by the Planning Commission and City Council in fall 2023.

- Study session two (tentatively fall 2023)
 - The purpose of the second study session is to present the revised draft elements, which would incorporate the community feedback, including recommended policies and programs and prioritization. The project team seeks guidance/confirmation from the City Council and Planning Commission that the revised elements are reflective of community and City Council and Commission feedback. Following study session two, additional refinements, as needed, would be made to the elements. Subsequently, the Planning Commission would make a recommendation regarding adoption of the elements to the City Council, and the City Council would be the final reviewing/approving body.

Since the release of the draft EJ and Safety Elements in December 2022, a number of individuals have submitted written comment to the City regarding the draft elements and the feedback is provided as Attachment O. These written comments are in addition to feedback collected at earlier outreach efforts and also through CRC's network of engaged community partners and leaders, including the Belle Haven Climate Change Community Team (CCCT). CRC facilitates three CCCTs in the communities of East Palo Alto, North Fair Oaks and Belle Haven. These cross-sector community groups are composed of residents, faith leaders, nonprofit organizers, and youth representatives focused on addressing climate resilience projects and programming needs at the neighborhood level. The Belle Haven CCCT has been engaged throughout the EJ and Safety Elements preparation.

To complement the feedback provided at the most recent February 2023 community meetings, CRC prepared a document with a collection of community-suggested revisions to the draft EJ Element policies and programs that reflects what CRC has heard through outreach thus far (Attachment P). This working document is based off the policies and programs presented in the draft EJ Element, has been supplemented with many community-suggested policies and programs and text revisions, and encapsulates all feedback the project team has received through the process in various forms. This extensive document was created with the intent for subsequent refinement and prioritization efforts and the recommended refinement framework is discussed further in this report.

Environmental Justice Element feedback themes

The below list highlights themes from public feedback received on the draft EJ Element, organized by the seven EJ Element goals. The project team has prepared these themes to summarize and reflect the large collection of individual comments leading up to study session one, including feedback provided at the February 2023 community meetings where participants were encouraged to share their thoughts and suggestions generally organized by EJ Element goal. Certain themes may relate to more than one goal, but are generally presented under the goal where most commenters expressed their feedback. This is intended to offer insight into what the priorities are for each goal, which aligns with statutory requirements.

Goal 1: Address unique and compounded health risks

- Asthma and other respiratory issues are community concerns that are increasing with more construction.
- Heat-related health concerns can be supported with increased access to air-conditioned public spaces

especially during heat waves.

• Danger to pedestrians, particularly children, can be minimized with more school crossing guards.

Goal 2: Reduce pollution exposure and eliminate environmental inequities

- The rapid development of new buildings in and around the Belle Haven and Bayfront areas has resulted in significant concerns about pollution and traffic congestion.
- Address traffic concerns with increased signage and reevaluating signal light timing with the objective of
 making it easier for residents to get into and out of their homes. During high traffic times, the congestion
 is frustrating (e.g., cut-through traffic on Hamilton Avenue, Newbridge Street and Chilco Street).
- Address illegal dumping (e.g., Newbridge Street) and install cameras and lighting as a deterrent and to increase overall area security.
- Noise pollution is a concern, particularly from speeding cars and U.S. Highway 101.
- Address flooding and pothole issues in Belle Haven and the Bayfront.
- The City can explore providing incentives and support for air purification tools. Make it easier for community members to improve the quality of air within their homes.
- Electrify buses to reduce pollution.

Goal 3: Equitably provide appropriate public facilities to individuals and communities

- Increase the tree canopy in and around the Belle Haven and Bayfront area. There is significant
 difference in tree canopy and also tree care between the neighborhoods north and south of U.S.
 Highway 101.
 - Some individuals (e.g., elderly, disabled) need help caring for their trees and the City should assist.
 - Develop an urban forestry masterplan and measure the progress of an increasing tree canopy along the way.
 - There is interest in planting more native trees. Ensure planted trees are not sappy, high maintenance, or have aggressive roots with potential dangers to plumbing.
- The future programming and services of the Menlo Park Community Campus (MPCC) should prioritize
 educational classes and offerings tailored to the youth (e.g., tutoring and STEM—science, technology,
 engineering and mathematics—programs); this also gives a safe place for young people to gather.
 - Provide new programs and high quality education to get people excited about MPCC. Adults can also benefit from skills training (e.g., language, financial literacy and homeownership classes).
 - The City can encourage the local hiring of community members to teach classes and programs.
 - Ensure MPCC programming and amenities (e.g., gym and pool) are affordable to residents (e.g., free or reduced fees).
- There is desire for a health clinic (serving families and seniors), pharmacy, bank and affordable grocery store.
- There is segregation in terms of school-access opportunity for Belle Haven students in comparison to the rest of Menlo Park.
- Provide animal waste disposal stations, enhanced street cleaning and more stop signs.

Goal 4: Promote access to affordable healthy and high-quality foods

- Promote access to healthy and affordable foods (e.g., subsidized farmers market).
- The relatively high cost and low quality of food provided at schools is a concern.
- A farmers market located close to MPCC is desirable. Ensure options for mobile ordering and convenient pickup and have the market in a stable location close to other services.
- Stores and services geared toward persons of color and seniors are desirable.

Goal 5: Provide safe and sanitary homes for all residents

- Build new housing sensibly and spread out higher density housing citywide. Currently, Belle Haven and Bayfront have the densest housing projects; spread density elsewhere, particularly near the downtown.
- There is interest in building accessory dwelling units (ADUs) but concern for a lengthy, complicated and expensive process. High fees (e.g., utility connection fees) discourage ADU development.
- The City should help with pest management.
- There is concern for the unhoused/homelessness (e.g., near U.S. Highway 101 ramps and Bayfront).
- The City should explore rent control and/or tax breaks (e.g., property tax exemption) for low-income residents.
 - Low-income and disabled residents need more financial aid and assistance with securing housing and housing repair services.
- The City should prioritize anti-displacement measures, inclusive of newer residential properties.
- There is a perception that housing has increased in the city while education quality has decreased.
- The City should prioritize affordable housing that is suitable to families (i.e., three or more bedrooms to address overcrowding).

Goal 6: Encourage physical activity and active transportation

- · Repair sidewalks and potholes and increase accessibility.
- Increase lighting along streets and at parks. This is especially important for the safety of kids and seniors at night.
- Increase bike lanes and safe walkways.

Goal 7: Create equitable civic and community engagement

- Prioritize more resources/information for low-income individuals, especially persons living with disabilities (e.g., how to apply for below-market-rate housing; PG&E utilities payment assistance; free/subsidized transit benefits—especially bus; how to install solar panels and available subsidies).
- There is desire for increased City communication of upcoming construction projects and potential impacts, as well as existing programs and services offered and how to engage/participate.
 - Physical mail (e.g., newsletter) is felt to be effective. Many community members also read El Ravenswood and The Almanac.
 - Utilize churches and schools/teachers to help distribute messages.
 - The provision of information in multiple languages and using simple text is vital.
 - Community members can self-mobilize and connect through social media. Community members can consider having ambassadors to represent their neighborhood (e.g., Belle Haven community ambassadors).
 - There should be more engagement and attention paid to the neighborhoods north of Highway 101, especially from the City and elected/appointed officials.
 - Hold more public meetings (e.g., City Council) in Belle Haven where it is easier for those most
 affected by projects and decisions in the area to participate. Spanish language access is key and it is
 important to be considerate of fear/distrust in government, especially from immigrants.
 - Consider having a centrally located kiosk/one-stop-shop for information on City events and announcements.
 - Engage the youth to be more civically involved and to serve as neighborhood ambassadors (e.g., Menlo Park's Youth Advisory Commission).

Safety Element feedback themes

The draft Safety Element includes one overarching goal – Assure a Safe Community – with underlying topic areas. The below list highlights themes from public feedback received regarding the draft Safety Element, organized by topic area.

General safety

 Develop policies for and manage risks related to the life sciences and bio-tech industry (e.g., planning for biosafety levels), in coordination with public health officials and leaders in community safety, hazardous materials management and emergency preparedness.

Geologic and seismic safety

- The Safety Element should acknowledge the presence and regulatory impact of applicable Earthquake Zone of Required Investigation Maps (EZRIM) prepared by the California Geological Survey (CGS).
- Concerns for the HayWired Scenario⁴ and its potential impact on Menlo Park.

Public safety and emergency response

• The City's approach to disasters is reactive, but should follow the "FEMA guidelines for a Whole Community preparedness approach" and "NFPA 1600 standards for emergency/disaster management programs." The community needs a collaborative model that follows evidence-based practices.

In addition, the City received a letter from the California Governor's Office of Emergency Services (CalOES) Dec. 15, 2022, regarding the draft Safety Element. In their letter, CalOES made two comments:

- The Safety Element must include language referring to the LHMP, and direct the reader to the location of
 the LHMP. The direction component can be done by inserting a weblink to the current LHMP, or by
 including directions to where it can be found. As long as the date or year of the current LHMP is not
 referenced, the jurisdiction will only have to make this change to the Safety Element once.
- The Safety Element must clearly address sea level rise and severe weather, which were identified as medium- and high-risk hazards in Menlo Park by the LHMP.

Next steps and recommended refinement framework

This study session and the proposed second study session on EJ and Safety are opportunities for the community, Planning Commission, and City Council to provide feedback on the draft documents. The public comments and feedback received will inform the revision of the draft elements before adoption hearings. Between Study Session One and Study Session Two, the project team seeks to refine and prioritize the community feedback into policies and programs suitable for inclusion in the draft Elements. The project team is evaluating the comments on the Safety Element and their consistency with the scope of work and will be incorporating edits into a revised draft document. The themes/topics that are outside the current scope of work will be noted as part of a response to comments document. These items could be considered at a future date as part of a separate work program should the City Council desire to pursue a comprehensive update to the Safety Element. This work would require additional time, staffing and/or consultant resources, and an augment in the budget.

The project team is recommending a framework or approach for incorporating the robust community feedback into revised and actionable policies and programs for the draft EJ Element. The recommended

⁴ The HayWired scenario depicts a scientifically realistic earthquake sequence, and its cascading impacts, that starts with a magnitude 7.0 earthquake on the Hayward Fault. The scenario emphasizes connectedness: multi-hazards of an earthquake, interactions between critical infrastructure systems, and compounded effects in communities and economies. https://www.usgs.gov/programs/science-application-for-risk-reduction/science/haywired-scenario

refinement framework is listed below.

Policies

The policy framework should emphasize funding processes such as budgeting and capital improvements first. This is to ensure that underserved communities in Menlo Park are being prioritized in program implementation and in City functions.

Programs

- 1. Reorganize programs. Related programs should be:
- Categorized by topics (e.g., healthy food access, climate change, transportation),
- Placed into a logical order within a topic, and
- Cross-referenced, as applicable, across other General Plan elements (especially the Safety Element and Housing Element) and omitting duplicates.
- 2. Establish timeframes. Programs should be organized along short, medium and long-term time horizons. Each of these time horizon terms should be defined.
- 3. Develop scoring criteria for program prioritization. In order to establish a priority level, programs should be scored based on the following criteria:
- Level of urgency or need for the action (especially including community input about needs),
- Estimated level of effort or cost necessary to implement the action, and
- Anticipated impact or value of the action to the community (which can be qualitative).

Considerations

According to this refinement framework, programs that have the highest level of urgency and/or require less effort or funds to complete should be prioritized as short term. That does not mean that long term programs would necessarily be a low priority. Long term programs that have a higher impact should be high-priority programs that would span a longer time horizon and may require phases. These programs should include identification of intermediate milestones and tracking of progress over time, including communication to stakeholders.

The policy and program refinement framework can be thought of as a way to inform decisions about where to first spend time, money and resources and then define realistic/achievable timelines for implementation. Programs that cannot be achieved in the short, medium, or long term can be categorized as "future considerations." The Environmental Justice Element will include a description of this prioritization process and a recommended process for incorporating any "future considerations" of programs in updates to the Environmental Justice Element or elsewhere as appropriate.

The project team is in the process of developing a matrix that can be used as a refinement/prioritization tool. In this matrix, potential policies and programs can be grouped into categories and scored based on criteria specified above. An example program showing how each field in the matrix could be completed is provided as part of Attachment Q. The project team seeks guidance/confirmation from the City Council and Planning Commission regarding the recommended refinement framework. Community outreach will occur to advertise and invite participation for Study Session Two, when the policy and program framework and prioritization will be examined.

Impact on City Resources

As part of the fiscal year 2020-21 budget, the City Council appropriated nearly \$1.5 million from the general fund to support the Housing Element Update (including preparation of the SEIR), which is a City Council priority. On March 14, the City Council approved an amendment to the professional services agreement

with M-Group, the City's Housing Element Update project consultant, in the amount of \$75,414, for an overall contract total of \$1,547,466. The scope and budget supports the work and next steps that have been discussed, but does not provide funding for additional staffing or resources for the implementation of programs that would result from the EJ and Safety Elements. Funding for these programs would be reviewed separately and may require a budget amendment or allocation in future fiscal years.

Environmental Review

This study session item is not a project within the meaning of the California Environmental Quality Act (CEQA) Guidelines §15378 and §15061(b)(3) as it will not result in any direct or indirect physical change in the environment. As part of the Housing Element Update process (i.e., Housing Element and Safety Element updates and a new Environmental Justice Element, and associated changes), a SEIR was prepared. On Jan. 31, the City Council adopted Resolution No. 6808 certifying the SEIR and associated CEQA actions. On Feb. 1, a Notice of Determination (NOD) was filed.

Public Notice

Public notification was achieved by posting the agenda, with the agenda items being listed, at least 72 hours prior to the meeting. A Weekly Digest article was electronically distributed June 5 to advertise the upcoming June 20 and June 27 Housing Element Update project meetings. English and Spanish flyers were placed at the Main Library, Belle Haven Branch Library, and City Hall to advertise the meetings; these flyers were also distributed by CRC through their community partners and networks. English and Spanish electronic messaging boards were placed at two locations, one in Belle Haven intersection of Ivy Drive and Willow Road, and another along Ravenswood Avenue adjacent to the Main Library, to advertise the meetings. The Housing Element Update project webpage was updated to advertise the June 20 and June 27 meetings and the City has posted about the meetings via the City's Facebook, Instagram and Twitter platforms.

Attachments

- A. Hyperlink Housing Element Update project webpage: menlopark.gov/housingelement
- B. Hyperlink Draft Environmental Justice Element Published Dec. 12, 2022: menlopark.gov/files/sharedassets/public/community-development/documents/projects/housing-element-update/environmental-justice-element-20221212-public-review-draft.pdf
- C. Hyperlink Draft Safety Element Published Dec. 12, 2022: menlopark.gov/files/sharedassets/public/community-development/documents/projects/housing-element-update/safety-element-20221212-public-review-draft.pdf
- D. Hyperlink Executive Summary Menlo Park Environmental Justice and Safety Elements Published Dec. 12, 2022: menlopark.gov/files/sharedassets/public/community-development/documents/projects/housing-element-update/executive-summary-english-and-spanish-menlo-park-environmental-justice-and-safety-elements.pdf
- E. Hyperlink Housing Element Adopted Jan. 31: https://menlopark.gov/files/sharedassets/public/community-development/documents/projects/housing-element-update/city-of-menlo-park-2023-2031-housing-element.pdf
- F. Hyperlink Feb. 9 Environmental Justice and Safety Elements Community Meeting presentation slides (English): menlopark.gov/files/sharedassets/public/community-development/documents/projects/housing-element-update/20230209-environmental-justice-and-safety-elements-meetings-presentation english.pdf
- G. Hyperlink Feb. 9 Environmental Justice and Safety Elements Community Meeting video (English):

youtube.com/watch?v=g0SmETQM0Ic

- H. Hyperlink Feb. 9 Environmental Justice and Safety Elements Community Meeting information packet (English): menlopark.gov/files/sharedassets/public/community-development/documents/projects/housing-element-update/20230209-environmental-justice-and-safety-elements-meeting-info-packet english.pdf
- I. Hyperlink Feb. 10 Environmental Justice and Safety Elements Community Meeting presentation slides (Spanish): menlopark.gov/files/sharedassets/public/community-development/documents/projects/housing-element-update/20230209-environmental-justice-and-safety-elements-meetings-presentation spanish.pdf
- J. Hyperlink Feb. 10 Environmental Justice and Safety Elements Community Meeting video (Spanish): youtube.com/watch?v=r2fP0f5dwZg
- K. Hyperlink Feb. 10 Environmental Justice and Safety Elements Community Meeting information packet (Spanish): menlopark.gov/files/sharedassets/public/community-development/documents/projects/housing-element-update/20230209-environmental-justice-and-safety-elements-meeting-info-packet spanish.pdf
- L. Hyperlink San Mateo County 2021 Multijurisdictional LHMP: smcgov.org/ceo/2021-multijurisdictional-lhmp
- M. Hyperlink City of Menlo Park 2030 CAP: menlopark.gov/Government/Departments/City-Managers-Office/Sustainability/Climate-Action-Plan
- N. Hyperlink San Mateo County 2015 EOP: hsd.smcsheriff.com/sites/default/files/downloadables/1%20-%20Emergency%20Operations%20Plan.pdf
- O. Public correspondence as of staff report publication
- P. CRC summary for community suggested EJ Element revisions
- Q. Sample Refinement Framework Matrix

Report prepared by: Calvin Chan, Senior Planner

Report reviewed by:

Deanna Chow, Assistant Community Development Director

ATTACHMENT O

ID#	Date	First Name	Last Name	Affiliation
1	12/15/2022	Barbara	Kelsey	Sierra Club Loma Prieta Chapter
2	12/15/2022	Jared	Peri	California Governor's Office of Emergency Services (Cal OES)
3	12/19/2022	Erik	Frost	California Department of Conservation
4	12/21/2022	Lynne	Bramlett	MPC Ready
5	1/31/2023	Karen	Williams	
6	2/26/2023	Lynne	Bramlett	MPC Ready
7	2/27/2023	Lynne	Bramlett	MPC Ready
8	2/28/2023	Carolyn	Ordonez	
9	2/28/2023	Naomi	Goodman	
10	3/1/2023	Lynne	Bramlett	MPC Ready
11	3/2/2023	Mark	Schlocker	
12	3/9/2023	Naomi	Goodman	
13	3/9/2023	Naomi	Goodman	
14	3/9/2023	Thomas	Bolich	
15	3/10/2023	Katherine	Dumont	
16	3/10/2023	Lynne	Bramlett	MPC Ready
17	3/13/2023	Lynne	Bramlett	MPC Ready
18	4/26/2023	Barbara	Kelsey	Sierra Club Loma Prieta Chapter
19	3/30/2023	Jon	Johnston	Menlo Park Fire Protection District



SAN MATEO, SANTA CLARA & SAN BENITO COUNTIES

December 15, 2022

Menlo Park Planning Commission
Deanna Chow, Assistant Community Development Director
dmchow@menlopark.org

Tom Smith, Acting Planner Calvin Chan, Senior Planner

Subject: Menlo Park Safety Element Comments and Life Sciences / Biotech Developments

Dear Ms. Chow and Members of the Planning Department,

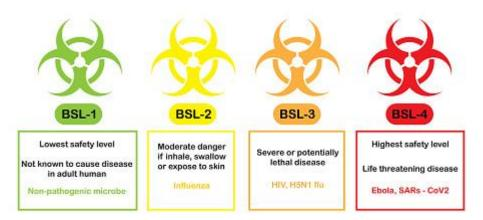
The Sierra Club Loma Prieta Chapter's Sustainable Land Use Committee (SLU) advocates on land use issues in San Mateo and Santa Clara Counties and the Sierra Club's Bay Alive Campaign advocates for healthy and climate resilient shoreline ecosystems and communities. In these roles, we offer these comments on the SAFETY ELEMENT of the General Plan.

By Ordinance 1025, Menlo Park added a Life Sciences Zoning District to its General Plan.

Life Sciences and Bio-tech has brought us many great advantages in saving lives and producing food. Bio-technology is a rapidly changing industry and new land use designation with emergent risks as it deals with a wide range of infectious agents from benign to extremely lethal. Though it comes with certain risks, these risks are not well understood.

Cities need to manage these new risks with a clear understanding of critical differences between biosafety levels (BSL) 1 through 4. This needs to be done with the assistance of the departments of public health, safety, hazardous materials and emergency preparedness. We include, below, Sierra Club's Guidelines for Biosafety Levels (BSL) in Biotech Laboratories and a short video of the differences between the basic types of bio-tech labs.

It is important to include management of these new and emergent risks in the Safety Element.



Historically, labs have been located in industrial zoning for public health reasons. In an urbanized setting, some of the biological infectious agents being studied, at BSL 2 and especially at BSL 3, and animal research could create a health emergency in the event of human error, accidents or in disasters such as serious seismic events. Furthermore, siting of such facilities in shoreline areas, identified as flood zones and high liquefaction zones, can create potential vulnerabilities for the Bay ecology and human health should public infrastructure be compromised and emergency protocols fail.

Life Sciences labs, also, make notoriously impactful neighbors. This is because the labs require lighting on continuously (24/7) and the mechanical equipment required for safety regulations has a much higher decibel rating than normal office systems. Noise is, therefore, a significant issue. Sometimes, they need alarms that are necessarily loud. The proximity to residences in East Palo Alto raises issues of equity as the setbacks, to mitigate these impacts, appear to be relatively minimal at present, causing potential safety hazards and negative impacts for existing residential neighborhoods.


East Coast cities, where bio-tech has had a long history, provide early safeguards to guide development using their zoning and other review mechanisms, because bio-hazards can be potentially more serious than many other safety issues.

We hope Menlo Park will study and establish clear and effective new safety requirements for Life Sciences developments in your safety element, including required distances, monitoring and emergency procedures. We look forward to working with you on achieving this. Thank you for your consideration.

Respectfully Yours,

Gita Dev, FAIA, Co-Chair Sustainable Land Use Committee Jennifer Chang Hetterly Bay Alive Campaign Lead

Cc: Menlo Park Planning Commission and City Council
James Eggers, Executive Director, Sierra Club Loma Prieta Chapter
Gladwyn d'Souza, Conservation Chair, Sierra Club Loma Prieta Chapter



Laboratories

This is a brief overview of biosafety levels for research laboratories, drawing from Lab Manager (www.labmanager.com) Updated Dec 27, 2021; November 15, 2021 and from the Centers for Disease Control and National Institutes of Health

In light of numerous proposed biotech developments in highly urbanized locations, this document provides a starting point for identifying issues in facilities using biological materials. Proper facility location and design for research or clinical labs, permitting, and operations are essential to ensuring that people working in the facility are protected as well as the public and the environment outside the facility.

As a matter of public health and safety, cities must be rigorous in reviewing and approving these facilities.

A biosafety laboratory is a specialized biotech laboratory that deals with infectious agents. Biosafety labs may be devoted to research or to production activities and involve working with infectious materials or laboratory animals. It is essential to pay attention to the proper siting and design of these facilities, to proper protocols in using the facilities, and to procedures in the event of emergencies and disasters. Biological safety levels (BSL) are ranked from one through four, based on the agents or organisms used in the labs. Each higher level builds on the previous level, adding constraints and barriers.

The four biosafety levels were developed to protect against a world of select agents, including bacteria, fungi, parasites, prions, rickettsial agents and viruses (the largest group).

Studying the most infectious agents also means extensive security measures must be in place **because of their virulence and potential to escape the lab and infect the surrounding population and/or environment** or for use in bioterrorism. When the work involves vertebrate animals, additional precautions and safety requirements are necessary.

The <u>Centers for Disease Control and Prevention</u> (CDC) and the <u>National Institutes of Health</u> (NIH) are the main sources for biological safety information for infectious agents. The publication *Biosafety in Microbiological and Biomedical Laboratories* https://www.cdc.gov/labs/BMBL.html is a principal reference.

Issues for City Planning Departments, County and City Departments of Public Health and Safety, City Planning Commissioners, and City Council Members to address when reviewing planning applications for developments including BIOTECH laboratories.

Incidents involving biological, chemical, physical, and radiological hazards can have a significant impact on the safety and health of workers in laboratory settings. In addition, consideration needs to be given to risks to the community and the environment in the event of accidents, disasters and building failure. This is particularly important if proposed developments are in proximity to vulnerable populations and fragile Bay ecosystems, and where risk of disruption from seismic disasters and sea level and groundwater rise is high.

- <u>Determine the Biological Safety Levels</u> While Level 1 labs are generally considered safe, Level 2 labs are not advisable where there is the potential for structural failure. San Francisco Airport and all area airports do not permit Levels 2, or above, within some Land Use Safety Compatibility Zones. In addition, structural or infrastructure failure for biosafety lab buildings on soils subject to liquefaction in seismic events, such as bay fill, should be carefully considered as it could pose a community and/or environmental safety risk.
 - Consider prohibiting Level 3, entirely, in urban and shoreline areas, because of public safety. Level 4 labs are not to be considered.
 - <u>Consider risks from flooding and public infrastructure safety</u>, including flooding and subsurface impacts from sea level and groundwater rise, for biosafety labs above Level 1.
 - Require the applicant to submit in writing the proposed BSL for the project with a provision
 that changing to a higher level BSL will not be allowed without prior review and approval by
 the city and county and may not be allowed at all if so determined by the city.
 - In the case of a speculative development where the final tenants or buyers may not be known during the city entitlements process, include the allowed BSL in the entitlements and in the EIR. After entitlement, require the developer to submit, in writing, the BSL for each company that is being considered for rental or purchase of space in the development, as they occur, before the lease or purchase is finalized, to ensure compliance.
 - Any change to the BSL level will need review at City Council level and may not be allowed. In addition, re-evaluation under CEQA may be required.
 - Require the applicant to identify the range of diseases to be studied and the agents to be used in the proposed facility.
 - Require the applicant to define emergency protocols and safety design features for the building(s) and surrounding area, including Bay wetlands.
 - Require the applicant to define safety redundancy measures for HVAC and air exhaust systems, waste disposal and storm water management systems, water quality safety, etc. in the building(s) design and long-term use
 - Require the applicant to identify if animals will be used in the research and how they will be housed, secured, and protected and waste removed.
 - Require rigorous environmental assessments for any potential air or water pollution, or waste disposal materials generated by the facility, especially airborne particles or biohazardous materials.
 - <u>Include a biological safety analysis and health impact report</u> on potential short and longterm safety impacts on the city, the bay, and the regional environment. **This should be a key component of the Environmental Impact Review process.**
 - Require a monitoring and verification program to ensure that the facility is complying with
 the city requirements and the proponent's commitments to the city and all related
 regulatory agencies (e.g. fire dept, Cal-OSHA, CDC, USDA, etc.) including inspections and

violations reports.

Reference:

<u>CDC and NIH—Biosafety in Microbiological and Biomedical Laboratories—6th Edition https://www.selectagents.gov/</u>

Level 1	Discretely level one the lawest level applies to work with agents that yoully page a minimal
<u>Level 1</u>	Biosafety level one, the lowest level, applies to work with agents that usually pose a minimal
	potential threat to laboratory workers and the environment and do not consistently cause
Biosafety level one, the	disease in healthy adults. Research with these agents is generally performed on standard open
lowest level, applies to	laboratory benches without the use of special containment equipment. BSL 1 labs are not usually
work with agents that do	isolated from the general building. Lab personnel are trained and supervised on specific
not consistently cause	procedures by trained scientists.
disease in healthy adults	
	Standard microbiology practices, e.g. mechanical pipetting and safe sharps handling, are usually
Non-pathogenic microbe	enough to protect laboratory workers and other employees in the building. Routine
Non patriogenie microse	decontamination of work surfaces occurs, and potentially infectious materials are
	decontaminated prior to disposal, generally by autoclaving. Standard microbiological practices
	also include hand washing and a prohibition on eating or drinking in the lab. Lab workers wear
	normal personal protective equipment. Biohazard signs are posted and access to the lab is
	limited whenever infectious agents are present.
Level 2	Biosafety level two covers work with agents associated with human disease, i.e., pathogenic or
	infectious organisms posing a moderate hazard. Examples are the equine encephalitis viruses
Biosafety level two covers	and HIV. Care is used to prevent percutaneous injury (needlesticks and cuts), ingestion and
work with agents	mucous membrane exposures in addition to the standard microbiological practices of BSL 1.
associated with human	Caution is used when handling and disposing of contaminated sharps. The laboratory's written
disease, i.e., pathogenic or	biosafety manual details any needed immunizations (e.g., hepatitis B vaccine or TB skin testing).
infectious organisms	Access to the lab is more controlled than for BSL 1 facilities. Immunocompromised persons with
posing a moderate hazard.	increased risk for infection may be denied admittance at the discretion of the laboratory director.
posing a moderate nazard.	
	BSL 2 labs must also provide the next level of barriers, i.e., specialty safety equipment and
Influenza, salmonella,	facilities. Work with infectious agents involves a Class II biosafety cabinet, an autoclave, and an
	eyewash station. Self-closing lockable doors and biohazard warning signs are required at access
	points
Level 3	Yellow fever, St. Louis encephalitis and West Nile virus are examples of agents requiring biosafety
	level 3 practices and controls. Work with these agents must be registered with all appropriate
There are indicated as	government agencies. These are indigenous or exotic agents that may cause serious or lethal
These are indigenous or	disease via aerosol transmission. Beyond the BSL 2 practices and equipment, work in BSL 3 labs
exotic agents that may	involves tighter access control and decontamination of all wastes in the facility.
cause serious or lethal disease via aerosol	
disease via aerosol transmission.	More protective primary barriers are used in BSL 3 laboratories, including solid-front wraparound
u ansiliission.	gowns, scrub suits or coveralls made of materials such as Tyvek® and respirators as necessary.
HIV, HSN1 flu, SARS-CoV2	Facility design incorporates self-closing double-door access separated from general building
plague, anthrax	corridors. The ventilation must provide ducted, directional airflow by drawing air into the lab
	from clean areas and with no recirculation
Level 4	Agents requiring BSL 4 facilities and practices are extremely dangerous and pose a high risk of
LCVCI 4	life-threatening disease. Examples are the Ebola virus, the Lassa virus, and any agent with
	unknown risks of pathogenicity and transmission. BSL 4 facilities provide the maximum
Agents requiring BSL 4	protection and containment, requiring complete clothing change before entry, a shower on exit,
facilities and practices are	and decontamination of all materials prior to leaving the facility.
extremely dangerous and	and accontaining of an inaccinal prior to leaving the facility.
pose a high risk of life-	The DCL Alebertane contains a Class III biological for the Containing of the Contain
threatening disease.	The BSL 4 laboratory contains a Class III biological safety cabinet or equivalent in combination
	with a positive-pressure, air-supplied full-body suit. Usually, BSL 4 laboratories are in separate
Ebola, smallpox	buildings or a totally isolated zone with dedicated supply and exhaust ventilation. Exhaust
	streams generally are filtered through high-efficiency particulate air (HEPA) filters.

From: Peri, Jared@CalOES < Jared.Peri@CalOES.ca.gov>

Sent: Thursday, December 15, 2022 3:16 PM **To:** Chow, Deanna M < DMChow@menlopark.gov>

Cc: Boemecke, Wendy@CalOES < Wendy.Boemecke@CalOES.ca.gov> **Subject:** Safety Element Update Comments- CITY OF MENLO PARK

CAUTION: This email originated from outside of the organization. Unless you recognize the sender's email address and know the content is safe, DO NOT click links, open attachments or reply.

Cal OES has reviewed the CITY OF MENLO PARK HOUSING ELEMENT UPDATE. Our office has a couple of comments.

The Safety Element addresses or will address the following hazards:

Climate Change Earthquake Flooding Wildfire

However, when reviewing your FEMA adopted Local Hazard Mitigation Plan we find that the identified medium and high risk hazards are as follows:

Earthquake Flooding Seal Level Rise Severe Weather

Below Is the link to the California Office of Planning and Research Safety Element Guidelines

General Plan Guidelines, Chapter 4: Required Elements (ca.gov)

Required Contents the safety element must, consistent with Government Code Section 65302(g), provide for the protection of the community from any unreasonable risks associated with the effects of:

- Seismically induced surface rupture, ground shaking, ground failure
- Tsunami, seiche, and dam failure
- Slope instability leading to mudslides and landslides
- Subsidence
- Liquefaction
- Other seismic hazards identified pursuant to Chapter 7.8 (commencing with Section 2690) of Division 2 of the Public Resources Code, and other geologic hazards known to the legislative body
- Flooding
- Wildland and urban fires
- Climate change

As an additional note while you are making changes to your Safety Element, we wanted to point out **some** of the steps that are required to become AB2140 complaint. The jurisdiction must update the Safety Element of their general plan to include language referring to the LHMP, and direct the reader to the location of the LHMP. The direction component can be done by inserting a weblink to the current HMP, or by including directions to where it can be found. As long as the date or year of the current HMP isn't referenced, the jurisdiction will only have to make this change to the Safety Element once. If the Safety Element has the year of the expired HMP, or the HMP is inserted into the Safety Element, it will have to be revised.

a. Sample language to add to the Safety Element includes: "The Local Hazard Mitigation Plan (LHMP) for the City of XYZ planning area was developed in accordance with the Disaster Mitigation Act of 2000 (DMA 2000) and followed FEMA's 2011 Local Hazard Mitigation Plan guidance. The LHMP incorporates a process where hazards are identified and profiled, the people and facilities at risk are analyzed, and mitigation actions are developed to reduce or eliminate hazard risk. The implementation of these mitigation actions, which include both short-term and long-term strategies, involve planning, policy changes, programs, projects, and other activities. The Local Hazard Mitigation Plan can be found at this location (Insert web link, or the actual LHMP, or guidance to where the LHMP can be located)."

Thank you for the opportunity to review and comment.

Jared Peri, Senior Emergency Services Coordinator Hazard Mitigation Planning Division

California Governor's Office of Emergency Services



Mobile: (916) 524-3470

Email: Jared.Peri@caloes.ca.gov

Program Email: <u>mitigationplanning@caloes.ca.gov</u>

From: Frost, Erik@DOC < Erik.Frost@conservation.ca.gov>

Sent: Monday, December 19, 2022 2:42 PM

To: Smith, Tom A

Cc: Chow, Deanna M; Chan, Calvin; Sung Kwon; Geoff Bradley; Asher Kohn; Turner,

Christopher R

Subject: RE: City of Menlo Park - Draft General Plan Safety Element Review

CAUTION: This email originated from outside of the organization. Unless you recognize the sender's email address and know the content is safe, DO NOT click links, open attachments or reply.

Hi Tom et al.,

Thank you for sending the City's Draft Safety Element for review. My only comment is in regard to the discussion and depiction of liquefaction and landslide hazards.

Figures S-6 and S-8 provide relevant and scientifically valid information regarding liquefaction and landslide susceptibility, however, CGS has also prepared Earthquake Zone of Required Investigation Maps (EZRIM) that cover the planning area. The Safety Element should acknowledge the presence and regulatory impact of these liquefaction and landslide zones. Additional information is available at the links below:

https://maps.conservation.ca.gov/cgs/EQZApp/app/

https://maps.conservation.ca.gov/cgs/informationwarehouse/index.html?map=regulatorymaps

If you have any additional comments or questions, please feel free to call or email.

Erik

Dr. Erik Frost

Senior Engineering Geologist | Seismic Hazards Program

From: Smith, Tom A <tasmith@menlopark.org> Sent: Tuesday, December 13, 2022 1:47 PM

To: Thornburg, Jennifer@DOC < Jennifer. Thornburg@conservation.ca.gov >; Frost, Erik@DOC

<Erik.Frost@conservation.ca.gov>

Cc: Chow, Deanna M <DMChow@menlopark.org>; Chan, Calvin <CChan@menlopark.org>; Sung Kwon <skwon@m-group.us>; Geoff Bradley <GBradley@m-group.us>; Olson, Brian@DOC <Brian.Olson@conservation.ca.gov>; Asher Kohn <akohn@m-group.us>; Turner, Christopher R <CRTurner@menlopark.org>

Subject: RE: City of Menlo Park - Draft General Plan Safety Element Review

Thanks so much for the quick reply Jennifer. I submitted the draft Safety Element document at the website below (City of Menlo Park Safety Element - Public Review Draft – 20221212.pdf) and provided a description as well as my email address.

In terms of review time, do you have a sense for when we may expect any comments or a confirmation of the document's completeness?

Thanks, Tom



Tom A. Smith Principal Planner City Hall - 1st Floor 701 Laurel St. tel 650-330-6730 menlopark.gov

From: Thornburg, Jennifer@DOC [mailto:Jennifer.Thornburg@conservation.ca.gov]

Sent: Tuesday, December 13, 2022 11:10 AM

To: Smith, Tom A <tasmith@menlopark.org>; Frost, Erik@DOC <<u>Erik.Frost@conservation.ca.gov</u>>

Cc: Chow, Deanna M < <u>DMChow@menlopark.org</u>>; Chan, Calvin < <u>CChan@menlopark.org</u>>; Sung Kwon < <u>skwon@m-group.us</u>>; Geoff Bradley < <u>GBradley@m-group.us</u>>; Olson, Brian@DOC < <u>Brian.Olson@conservation.ca.gov</u>>; Asher Kohn

<akohn@m-group.us>; Turner, Christopher R <<u>CRTurner@menlopark.org</u>> **Subject:** RE: City of Menlo Park - Draft General Plan Safety Element Review

CAUTION: This email originated from outside of the organization. Unless you recognize the sender's email address and know the content is safe, DO NOT click links, open attachments or reply.

Good morning, Tom -

We will certainly accept an electronic copy of your draft Safety Element, and any instructions or communications that might go with that.

Feel free to upload those to our Box.com intake for essential facility reviews, using this link:

https://www.conservation.ca.gov/cgs/upload-school

Please also name your files to indicate this is a draft Safety Element, so that we can recognize it and route it expeditiously.

Let me know if you need anything further.

Regards,

- Jennifer

.....



Jennifer Thornburg

Senior Engineering Geologist | California Geological Survey

California Department of Conservation

715 P Street, MS 19-01, Sacramento, CA 95814

Cell: (916) 639-6899

E: jennifer.thornburg@conservation.ca.gov



CONFIDENTIALITY NOTICE: This communication with its contents may contain confidential and/or legally privileged information. It is solely for the use of the intended recipient(s). Unauthorized interception, review, use or disclosure is prohibited and may violate applicable laws including the Electronic Communications Privacy Act. If you are not the intended recipient, please contact the sender and destroy all copies of the communication.

From: Smith, Tom A < tasmith@menlopark.org> Sent: Tuesday, December 13, 2022 8:54 AM

To: Thornburg, Jennifer@DOC < Jennifer. Thornburg@conservation.ca.gov >; Olson, Brian@DOC

<Brian.Olson@conservation.ca.gov>

Cc: Chow, Deanna M < <u>DMChow@menlopark.org</u>>; Chan, Calvin < <u>CChan@menlopark.org</u>>; Sung Kwon < <u>skwon@m-group.us</u>>; Geoff Bradley < <u>GBradley@m-group.us</u>>; Asher Kohn < <u>akohn@m-group.us</u>>; Turner, Christopher R < <u>CRTurner@menlopark.org</u>>

Subject: City of Menlo Park - Draft General Plan Safety Element Review

Good morning Jennifer and Brian,

The City of Menlo Park prepared an updated draft Safety Element of its General Plan and released it for public review yesterday, December 12. Would you be able to let us know if the Department of Conservation would accept an electronic copy of the draft Safety Element for review, or if we need to provide a mailed paper copy?

If there are any instructions regarding to whom or where we need to send the document, we would appreciate your guidance in helping to make sure we address this requirement.

Thank you, Tom Smith



Tom A. Smith Principal Planner City Hall - 1st Floor 701 Laurel St. tel 650-330-6730 menlopark.gov

From: Lynne Bramlett [mailto:lynne.e.bramlett@gmail.com]

Sent: Wednesday, December 21, 2022 2:06 AM **To:** _CCIN <city.council@menlopark.gov>

Cc: Lynne Bramlett < lynne.e.bramlett@gmail.com>

Subject: Disappointment with Safety & Environmental Justice Elements

CAUTION: This email originated from outside of the organization. Unless you recognize the sender's email address and know the content is safe, DO NOT click links, open attachments or reply.

Dear City Council,

I am out of the country and unable to attend your Dec 22 meeting to collect input on the Housing, Safety and Environmental Justice Elements.

Today, I write briefly to share my extreme disappointment with the limited public process for the Safety and Environmental Justice Elements. These should have received equal treatment with the Housing Element and all three presented in draft versions together, especially before approving Willow Village. The Safety and Environmental Justice had basically one public meeting (described as the Aug 26, 2021 one) with a public

audience mostly consisting of residents from Belle Haven. While a very important audience, especially for the EJ element, I did not consider it representative of the entire City. The surveys conducted by Climate Resilience Communities, an outside group, was limited in scope. As I understand the requirements of SB 1000, the environmental justice element is supposed to include deep and significant public engagement -- led by the community most impacted! The Safety and EJ elements also needed input from expert opinions. The Safety Element continued to skirt the major risk from the Hayward fault eruption. Council heard about this risk, in the form of the "HayWired Scenario" at a May 8, 2018 Study Session.

I have concerns about the contents of both the Safety and Environmental Justice Elements. Unfortunately, I don't have time to comment in detail until after my return, which may be too late for your approval process. I am concerned too that these plans have a high likelihood of not being put into operation. The 2013 Safety Element goals were mostly not operationalized. Meaning, we had a plan that wasn't actually implemented. Ditto the 2016 Local Hazard Mitigation Plan annex. The State requires yearly progress updates for ALL General Plan Elements -- not just the Housing Element. Can we start to follow State requirements for meaningful yearly reporting for ALL elements? The Open Space, Noise. Conservation Elements also need an at least public reporting process. You made a policy decision (thank you) requiring yearly updates for the 2021 Local Hazard Mitigation Plan Annex. Please do the same for the City's complete suite of General Plan Elements.

Requests:

- 1. Please make a policy decision requiring the City to follow State law by providing <u>yearly updates for all General plan elements?</u> That would start to build in annual reporting and a way that Council and the public would have at least one yearly opportunity to stay informed.
- 2. Consider the City of Berkeley's example in the form of their <u>Citizen Participation Element</u>. I think you will need to build in policy changes for the City of Menlo Park to start having meaningful public engagement for major planning efforts. This is a great idea for the future.
- 3. Form a Blue Ribbon Commission, with a specific charter and work plan, focused on examining the City's planning efforts and then making a report to Council with recommendations.

Lynne Bramlett

From: Karen Williams [mailto:karenwilliams94025@att.net]

Sent: Tuesday, January 31, 2023 4:30 PM To: _CCIN <city.council@menlopark.gov> Subject: Environmental justice element

CAUTION: This email originated from outside of the organization. Unless you recognize the sender's email address and know the content is safe, DO NOT click links, open attachments or reply.

I support rent control new housing, language culturally assistance for just cause relocation I support CRC

----- Forwarded message -----

From: Lynne Bramlett < lynne.e.bramlett@gmail.com >

Date: Sun, Feb 26, 2023, 12:45 PM

Subject: Prioritizing a Disaster Prepared Community -- Extensive Input into Safety Element -- Resending

To: < city.council@menlopark.gov>

Cc: Lynne Bramlett < lynne.e.bramlett@gmail.com>

Hello Council,

At your Feb 23 Emergency Meeting many members of the public expressed deep concerns about the City's response to the extended power outage situation and the prior one to the flooding in January. Better communication was frequently stressed along with a plan to reach the most vulnerable. Planning needs to be done BEFORE the disaster. Community-based groups want the City to follow the FEMA guidelines for a proactive Whole Community preparedness approach. Government efforts alone won't be nearly enough and the reactive approach is completely inadequate. I agree completely with the public's comments. A few mentioned earthquakes so I will link to the May 8, 2018 Study Session on the HayWired Scenario. That session included the direct warning of possible risk of litigation should enough people find out that the City could have done more to prepare this disaster, but did not act. Yet, following the scary briefing I only heard the then Mayor's general advice related to personal go bags. I'm interested in action to reduce the risk of loss of life, injury and damage to property. We also want to quickly rebuild after a disaster. However, I point out that the risk of litigation is real and, possibly getting increased, because more people are realizing that he City isn't doing enough. However, if we start acting to do what's recommended, I believe the risk goes way down.

I am sending my input into the Safety Element because I did not see my post on CCIN. I have fixed a few typos. Otherwise, the input is the same. The knowledge of what we should be doing exists in terms of FEMA and disaster/emergency managers recommendations. We also have the NFPA 1600 standards for emergency/disaster management programs, which include the requirement of an Advisory Committee. We need a collaborative model that follows evidence-based practices.

Safety_Element_V23.pdf

Lynne Bramlett
Organizing Member & President, MPC Ready
https://mpcready.org/
650-380-3028

To: City Council of Menlo Park

From: Lynne Bramlett

Re: 2023-31 DRAFT Safety Element Public Input

Date: February 21, 2023

Dear Mayor Wolosin, Members of the City Council, City Manager and Senior Staff,

I am writing to express my suggestions into the nature and scope of the draft 2023 Safety Element, and the public outreach and engagement process.

The Safety Element warrants a comprehensive update. The current draft is little changed from 2013. Resident volunteers would like to be part of a work team process that I suggest below.

Recommendations:

As soon as possible, set up a work group meeting between selected City Staff and consultants working on the Safety Element, Climate Resilient Communities and Belle Haven Action, MPC Ready, and residents who have submitted detailed input into the Safety Element and/or Reimagining Public Safety Initiative. Also invite the Police Chief, Fire Marshall, and a representative from the San Mateo County Office of Emergency Management. The team would review guidelines from the Calif. Office of Planning and Research and some best practice examples. They would discuss and review input received to date and identify any needed maps, studies or other documentation needed to lend scientific credibility and authority. The work team should also establish an outreach and engagement strategy across various groups. They could divide up the work of reaching: the business and faith community, schools, nonprofits and community groups and neighborhood associations.

The Safety Element also needs a focused implementation plan.

At minimum, I believe the following is needed:

- **Make the Safety Element a standalone element**. Separate out (and later update) the unchanged 2013 Noise, and Open Space and Conservation Elements.
- Follow OPR Guidelines for Policy Language. As the OPR General Plan Guidelines, 2017, states: As policy priorities are established, formulating strong policy is a key first step. For example, rather than "consider implementing" use the work "implement." also instead of using the phrase, "consider the development of," use "develop and implement." Additionally, to create more accountable policy language use "priority on" rather than "emphasis on" to highlight policy areas of particular focus.
- Make the document more useful as a planning-through-implementation document. Put useful context before grouped policies, programs and actions. I would start with a definition of the hazard and then supply concisely written Existing Conditions context applicable to Menlo Park. See the Town of Portola Valley example. The Existing Conditions information should be supported with footnote references to current reports, mapping tools, etc. from reputable sources. The reader needs the context to evaluate the proposed policies and programs, and make suggestions. Put the most important information first. Put more in an Appendix section, such as definitions. Add a short set of Objectives for policies, programs and/or actions.
- Add a table that lists all maps that Menlo Park has developed.
- On the cover, list a Senior Staff Member contact for the Safety Element and contact information. Supply a Project team and remove the 2013 Acknowledgements.

• **Include a summary of the Safety Element public outreach process.** Include a table with public meetings, their dates and the number of attendees.

Background

Much has changed since 2013 when the original Safety Element was developed and when Menlo Park started the process of outsourcing its disaster preparedness through response. The Safety Element should incorporate evidence-based practices. Global climate change is increasing the severity and frequency of disasters, as is also the City's higher density development.

Fortunately, the City Council agreed (June 2022) to add a new staff position dedicated to Emergency/Disaster Preparedness. Experts advise a senior leader, reporting into the City Manager or the governing body. A dedicated senior role reduces the possibility of this new role being pulled into various "special projects" for other department managers.

In parallel, the Fire District plans to establish a new Community Resilience Unit, which will include a Community Volunteer Coordinator. The Fire District's leadership represents a foundation pillar for Menlo Park's synergistic efforts to improve disaster resilience.

Suggestions for Revision of Policies, Programs and Actions

I would slightly revise the original goal and then add six objectives to group the polices, programs and actions. The original goal had text following it that suggests the objectives. Anything in green font is the original. My suggestions are in red.

Safety Element Goal: Assure a Prioritize a disaster prepared and safe community

ELEMENT OBJECTIVES: The policies, programs and actions of the Disaster Preparedness and Safety Element are intended to achieve the following six objectives:

- 1. Establish and implement an effective disaster preparedness through recovery program that anticipates the potential for disasters, and incorporates community-based disaster preparedness and response planning involving businesses, non-government organizations, faith community, schools and neighborhoods.
- 2. Plan for and regulate the uses of land to minimize exposure to hazards from either natural or human-related causes and to contribute to a disaster resilience community.
- 3. Reduce the potential for loss of life, injury, economic damage, and displacement resulting from earthquakes and associated hazards.
- 4. Reduce the potential for loss of life, injury, economic damage and displacement resulting from urban and wildland-urban interface fire, and associated hazards.
- 5. Reduce the potential for loss of life, injury, economic damage and displacement resulting from flooding, and associated hazards.
- 6. Provide public safety services of the highest quality.

POLICIES, PROGRAMS AND ACTIONS

Disaster Preparedness

Table 1: Safety Element Implementation					
Draft Safety Element Page	Reference	Recommended Modifications			
New	Policy: Implementation	Establish a specific work-team process focused on systematic implementation of the Safety Element Goals, Objectives, Policies, Programs and Actions			
New	Program: Yearly Progress Report & Work Plan	Work team to review Safety Element policies, programs and actions and then develop a yearly progress report and work plan for review by the City Council. Team to include representatives from the Menlo Park Fire Protection District, City Staff, City Advisory Committees, community stakeholder groups, schools, businesses and the faith community. Additional agencies to be consulted in developing the Action Plan include: utility providers, adjacent communities, San Mateo County Health and Department of Emergency Management, emergency operations personnel and large landowners.			
New	Program: Planning Fellowships & Student Interns	Partner with local educational institutions to bolster inhouse Safety Element implementation capacity, and to help empower the next generation of planning, by providing students and young professionals with valuable learn-by-doing experiences.			
39	Program S1.P Coordinate the General Plan with City Emergency Planning Efforts	Work team to help Implement and coordinate the review of the Safety element with other General Plan elements and City emergency plans, the Local Hazard Mitigation Plan (LHMP) and Emergency Operations Plan (EOP), and make recommendations for necessary revisions needed for internal consistency between plans.			
37	Program S1.A Link Revise the City's Housing and Safety Elements concurrently.	Work team continue to review and make recommendations to City Council to revise the Safety Element, as necessary, concurrently with updates to the General Plan Housing Element whenever new state guidelines from on new data or evidence related to prevention of natural and human hazards becomes available.			
37	Program S1.B: Maintain Up-to- Date Hazard Maps and Databases.	Maintain and publish at the City's website links to Menlo Park developed databases and maps of geologic and other hazards to identify areas prone to hazards. Use for planning purposes on an on-going basis concurrently with updates to the General Plan Housing Element.			
32	Policy S1.13: Mitigation and Disaster Recovery Funding	Work team to identify ways to maximize-opportunities to secure federal funding for mitigation and disaster recovery projects. This could include inter-jurisdictional cooperations.			

Table 2: Role of Residents in Community Resilience		
Draft Safety Element Page	Reference	Recommended Modifications
New	Policy: Community Disaster Preparedness Partnership	Establish a community disaster preparedness partnership across residents, businesses, schools, faith community, nonprofits and other relevant stakeholder groups.
New	Policy: Disaster Preparedness Advisory Committee	Establish a Disaster Preparedness Advisory Committee. See Town of Portola Valley example.
New	Program: Volunteer Engagement and Experience	Establish a program designed to increase the number of residents volunteering to advance public safety and disaster preparedness. Provide project options, from "do it in a day" to long-term ones. For example, able-bodied residents can be asked to help keep neighborhood storm drains clear. Annually recognize and reward residents volunteering at a yearly event.
New	Action: Help Residents Acquire supplies	Encourage the acquisition of needed supplies, such as safety googles, vests, contractor's broom, canvas/leather gloves, rain boots and water proof pants, etc.
New	Policy: Neighborhood Communication Training	Work collaboratively with neighborhood-level disaster preparedness organizations (i.e. HAM/FRS, CERT, MPC Ready) to help neighborhoods add proficiency in amateur radio communication skills.
New	Program: FRS and HAM radio acquisition	Publish the channels that residents should use as back-ups when power or the internet is down. Offer "loans" or give FRS/HAM radios to those part of an effort focused on helping to build a neighborhood-level communication network. Help train and supply radios, as needed, where the cost would otherwise prohibit participation.
New	Action: Monitor CCIN	Track, compile and make recommendations to City Council about residents' disaster preparedness and safety- related concerns and ideas posted to CCIN.

Table 3: Neighborhood-level Disaster Preparedness		
Draft Safety Element Page	Reference	Recommended Modifications
New	Policy: Community- preparedness Support	Work collaboratively with the Fire District and community-based groups to support and extend efforts to provide education, emergency/disaster preparedness training and supplies to the community to support neighborhood-level disaster preparedness.
New	Policy: Support Neighborhood- level Efforts	Support organized efforts, such as Neighborhood Watch, CERT and from MPC Ready, that help neighbors build social connections, reduce the potential for crime, and build household and neighborhood-level disaster preparedness.
New	Program: Increase Prepared Neighborhoods	Work collaboratively with community-based groups, and neighborhood associations, to organize disaster preparedness and other training activities on a block-by-block or neighborhood-by-neighborhood basis. Highlight prepared neighborhoods at the City's website. Help Fire District and community-based groups to organize more. Help establish central assembly point locations within each neighborhood for aid and information exchanges.
New	Program: Household Readiness	Support and extend community-based efforts to increase number of households prepared with 7-14 days of emergency supplies. Establish a program designed to help all income levels get household ready.
New	Policy: Neighborhood Disaster supply caches	Establish a program designed to establish community-based and neighborhood-maintained disaster supplies caches that may be used by residents during the first days immediately after a disaster until such time as City services become available.
New	Action: Adopt a Storm Drain	Work with Fire District and neighborhood-level disaster preparedness organizations to establish an "Adopt a Storm drain" program designed to proactively keep drains clear of debris. Drains to be adopted by "organized neighborhoods."
New	Program: Neighborhood Training	Work collaboratively with neighborhood-level disaster preparedness organizations (i.e., CERT and MPC Ready) to train neighbors to lay sandbags, clear drains, identify and report issues and hazards, and monitor social media platforms for neighbors in need of help.

Table 4: City's Role in Leadership and Coordination		
Draft Safety Element Page	Reference	Recommended Modifications
New	Policy: City's Leadership & Coordination	Ensure that the city provides leadership and coordination of the private sector, public institutions and other public bodies in emergency and disaster preparedness through recovery planning.
31	Policy S1.4: Inter- Jurisdictional Cooperation	Continue to Support and help to improve interjurisdictional collaboration, communication, cooperation and coordination with regard to public safety concerns related to natural hazards disaster preparedness, mitigation, response and mitigation. recovery.
36	Policy S1.35: Disaster Preparedness Planning	Ensure Prioritize collaborative disaster preparedness planning across the whole community in cooperation with other public agencies and appropriate public-interest organizations. Encourage and support residents to organize in volunteer response groups AND neighborhood-level disaster preparedness efforts. Collaborate with all related Public Safety Agencies, and community-based groups, for a coordinated response.
New	Program: Collaborative Plan Development and Updates	Lead a collaborative "whole community" planning approach to update City's Emergency Operations Plan. Include the roles and responsibilities for the stakeholders in the EOP, and in subsequent relevant plans. Also establish an action plan to develop other plans, such as the Pre-Disaster Recovery Plan, Continuity of Government/Continuity of Operations, Threats, Hazards, Risk Identification and Stakeholder Preparedness Review. (THIRA). Representatives to include: community-based organizations, Fire District, schools, businesses, non-profits, Red Cross and other relevant stakeholders.
New	Action: Annual Report: State of Disaster Preparedness	Prepare an annual report, in conjunction with the Fire District, and relevant non-government organizations active in disasters, on the state of disaster preparedness in Menlo Park.
New	Action: Translations	Increase translational services at public meetings.
New	Program: Collaborative Mitigation and Response Planning	Promote collaborative mitigation and response planning with neighboring jurisdictions, other agencies, nonprofit organizations, businesses and industries, educational institutions, and residents.
37	Program S1.G Share Hazard Data with Other Agencies	Participate in a cooperative countywide program known as, under the direction of, to pool natural hazard data developed through special studies or via the project review process and continue to update and implement the Local Hazard Mitigation Plan.

Table 5: City Employee Preparedness		
Draft Safety Element Page	Reference	Recommended Modifications
New	Policy: Employee Preparedness	Encourage, motivate and help ensure City employees get individually and household prepared for disasters.
New	Program: Preparedness Incentives	Devise a program helping employees to acquire 7-14 days of shelter-in-place supplies of water, food, medicine, and other necessities for each household member, including pets. Also support the ability of all able-bodied City employees to purchase a set of supplies and tools useful in their role as Disaster Service Workers. Items to include: contractor's broom, weather or canvas/leather gloves, hard hat, safety googles, safety vests, a paddle for moving water, and okay/help sign for windows.
New	Action: Disaster Service Worker Training	Yearly review with City staff, at a public meeting attended by representation from the County Department of Emergency Management and the Fire District, employee duties and expectations as disaster service workers following a disaster.
New	Program: Menlo Park CERT Response Team	Promote CERT training. Request that the Fire District provide CERT Training to City employees and provide incentives for participation. Hold post-training drills and other activities designed to create a trained and ready Menlo Park employee and resident CERT team with disaster response deployment protocols.
New	Program: FRS/HAM Integration	Encourage employee training in the use of hand-held radios and the acquiring of the HAM radio license. Encourage employees, especially those living in Menlo Park, to help support the building of neighborhood-level communication response protocols following a disaster.
New	Action: Financial Preparedness	Hold training sessions focused on disaster financial preparedness for City staff. Expand program to invite community members.

Table 6: Public Information and Warning Systems		
Draft Safety Element Page	Reference	Recommended modifications
36	Policy S1:37: Emergency Notification System	Continue to support and improve on the Emergency Notification System for disaster Information release in emergencies. Maintain official communication updates to the city website and communication outlets (e.g., SMC Alerts and social media channels).
New	Program: SMC Alert Educational Campaign	Establish a program designed to achieve 70% or higher Menlo Park resident enrollment in SMC Alert.
36	Policy S1.40: Public Health	Collaborate with County health services (and other health services as appropriate) on communication and mitigation/adaptation strategies during public health crises, such as communicable and infectious diseases.
39	Program S.1R Public Communication	Develop communication protocols for disseminating information to the Menlo Park Community, including public-facing businesses (such as retail and restaurants) and congregative living facilities during public health crises.
New	Program: Reaching Vulnerable Populations	Establish clear plans and protocols for alerting the more vulnerable members of the Menlo Park community. Work with elected officials, other jurisdictions, and community members to develop prescribed message templates to expedite release. Plan to include communications in Spanish, Mandarin and other languages spoken by population segments. Plan to include methods of reaching those without the internet or mobile devices, the hearing and visual impaired, etc. Establish who has authority to send alert notifications.
New	Program: Test City's emergency notification systems	Regularly test the City's 911 and other systems to identify capacity issues. Determine if all public safety answering points (i.e., 911, 211, etc.) are integrated to handle surges in call volume. Determine staffing requirements and establish a staffing plan. Include stresses on emergency communication systems in disaster exercise planning.
New	Program: Reliable amateur communications protocols	Work with Fire District, neighborhood-level disaster preparedness organizations (i.e., MPC Ready), and the HAM/FRS amateur radio community to develop, and regularly test and practice, neighborhood-level protocols designed to quickly relay accurate information about block and neighborhood conditions to the City's designated contact point.

Table 7: City's Role in Public Education		
Draft Safety Element Page	Reference	Recommended Modifications
New	Policy: Public Education Programs	Work collaboratively with the Fire District, and relevant community-based organizations, to sponsor and support comprehensive <u>public education programs</u> for emergency and disaster preparedness.
39	Program S1.Q Senior Outreach	Develop disaster preparedness outreach and education for sensitive populations including persons with disabilities and older adults. Engagement should include prevention, shelter- in-place and evacuation plans. Special care should be given to engage individuals who require in-home support.
New	Program: Information to new tenants and homeowners	Explore possible programs that would enable, encourage or require new landlords, property managers and realtors to provide information to new tenants and ne homeowners about emergency and disaster preparedness, evacuation routes and home safety.
New	Program: Expanded Website Information	Expand public awareness of specific hazards and risks by making available all relevant information in easily understandable and downloadable form. Information to include maps and reports on various hazards, information on vulnerability and risk reduction techniques, evacuation routes, emergency services and information on financial and technical assistance resources.
New	Program: Expanded Outreach	Provide emergency and disaster preparedness information to residents through libraries, the city website, social media, radio and other locations.
36	Policy S1.36: Community Preparedness	Collaborate with Fire District, the County's Department of Emergency Management, and community stakeholder groups to Encourage improved safety programs for schools, institutions and industries to promote greater public awareness of all types of hazards and appropriate response and support the San Mateo County Department of Emergency Management in its efforts to promote Office of Emergency Management program on emergency disaster preparedness.
39	Program S1.O Encourage Disaster Drills in Schools	Coordinate Collaborate with the Fire District, to encourage school districts in and local private schools-to-conducting disaster drills in schools, augmented with a community awareness campaign on how, when and where children are to be reunited with their parents.
New	Action: Children and Youth Education	Work with Fire District to offer age-appropriate education and training programs related to teaching children and youth how to better prepare for disasters and emergencies, such as how to size up the safety of a scene, use a rope ladder to evacuate a multi-story building, etc.

Table 8: At-Risk and Special Needs Communities		
Draft Safety Element Page	Reference	Recommended modifications
39	Program S1.U Emergency Preparedness for Sensitive Populations	Review and improve Develop disaster response capabilities, recovery operations and evacuation planning and recovery capabilities to protect and meet the needs of all members of the community, especially the most vulnerable and disadvantaged. for sensitive populations in the event of earthquake or other disaster.
New	Program: Special needs populations	Work with community-based organizations, and non-profits, to establish programs focused on the safety of special needs populations, including those with access and functional needs, mobility issues, those lacking personal transportation (car, scooter or bike) and electronic devices and access to the internet, and the low-income and unhoused populations.
New	Policy: Completeness of Support for Special Populations	Ensure completeness and availability of identified emergency/disaster supplies and resources and resources to all segments of the population, focusing especially on the most vulnerable. Include possible needs for temporary shelter or housing, and items such as medical supplies and services, generators, pumps, sandbags, road and storm drain clearing and communication facilities.
New	Policy: Outreach to Limited English Proficiency Speakers	Ensure that all outreach and educational materials be available in Spanish, and in other languages needed to reach population segments with limited English language proficiency.
New	Policy: Unhoused Safety	Work with County Public Health and other local government agencies, non-profits, and community-based organizations to devise plans focused on helping to protect the unhoused population in Menlo Park from emergencies and disasters.
New	Program: Baseline Assessment of Disaster Readiness	Using FEMA recommended guidelines, work with community-based organizations and other volunteers to conduct a baseline assessment of disaster readiness, paying particular attention to gathering information on the most vulnerable.
New	Program: Financial Assistance to Reduce Risk	Identify or develop programs to provide financial incentives or assistance to low-income households for fire, earthquake and flooding home hardening, and other measures to reduce risk.
New	Policy: Post Disaster Housing Security	Prioritize assisting low-income households and renters to be able to remain in their housing following a disaster.

	Table 9: City's Role in Response		
Draft Safety Element Page	Reference	Recommended Modifications	
New	Policy: Staff Training	City departments shall conduct an appropriate level of staff training addressing emergency/disaster readiness, evacuation routes, first aid, staging areas and procedures, continuity of services, and response and recovery operations	
New	Action: Whole Community Response Training	Encourage and support coordinated response training between local and regional police, fire and public health agencies in preparation for natural and human-made disasters. Incorporate CERTs.	
New	Program: Disaster Response Training	Work collaboratively with the Fire District, and relevant community-based organizations, to educate and train residents in how to <u>respond to emergency</u> and disaster situations in their neighborhoods.	
New	Program: Community Exercises	Conduct community-facing drills, simulations and exercises to enhance disaster preparedness and build local capacity to better respond to impacts resulting from known hazards	
New	Program: Plan testing	Test, maintain and revise the City's disaster response plan(s) consistent with California Standardized Emergency Management System (SEMS). Establish clear coordination of roles and expectations across the County Department of Emergency Services, County Public Health, Fire District, neighboring jurisdictions, local school districts and schools, trained volunteers from relevant community-based organizations and other agencies.	
New	Policy: Reduce Post Disaster Damage	Establish and maintain a rapid plan to safely reduce potential post-disaster damage, and to rapidly access damage. Formulate and adopt damage assessment protocols and train appropriate inspection personnel, and volunteers, to implement these protocols.	
New	Program: Volunteer Force	Establish a rapid way to call up, train and deploy a volunteer force willing to help clear storm drains, safely remove debris, staff sandbag distribution centers, monitor creek water levels, and help with others related tasks before or following winter storms. Volunteer force could also be deployed to assist those requiring aid, such as by delivering sandbags or other supplies. CERTs, volunteers with community-based organizations, and willing residents the foundation of this program. Supplement with a plan for spontaneous volunteers who want to help. Police Chief or another designated City authority to work with volunteers.	

Table 10: Evacuation Routes & Emergency Assembly Points		
Draft Safety Element Page	Reference	Recommended modifications
36	Policy S1.338: Emergency Connectors and Evacuation routes	Maintain Establish a system of emergency connectors and evacuation routes as part of the City's disaster planning. and evaluate their capacity, safety and viability under a range of disaster and emergency scenarios.
New	Policy: Publicize evacuation routes	Designate and publicize evacuation routes and emergency service locations (hospitals, fire stations, etc.) within the city and sub region. Include existing City pathways and other pedestrian rights-of-ways and bike routes in the published designated evacuation route map. Prioritize undergrounding of utilities for designated routes, unless that would make the route less safe.
New	Policy: Establish Emergency Assembly Points	Work with community-based organizations, and the Fire District, to establish and publish a series of marked Emergency Assembly Points.

Table 11: Pre-Disaster Recovery Planning		
Draft Safety Element Page	Reference	Recommended Modifications
New	Policy: Post Disaster Recovery Planning	Establish pre-event planning for post-disaster recovery as an integral element of the disaster preparedness program of the City Council and each of the City Departments.
New	Program: Continuity of City Government	Provide for the continuation of City government and services following a major disaster. Establish plans, including such aspects as emergency supplies, sufficient to carry out assigned disaster responsibilities.
New	Action: Decision- making structure	Outline a structure and process for decision-and policy-making, involving elected officials and other relevant advisory commissions and committees. Specify roles, priorities and responsibilities of the various departments within the City Organization. At least yearly, review and/or practice the established process and protocols via simulations and/or drills.

New	Action: Disaster Recovery Plan	Prepare a basic disaster recovery plan that outlines the major issues and tasks that are likely to be the key elements of community recovery. Examine issues such as debris removal, provision of shelter, interim housing, restoration of services, interim business resumption facilities, protection of key resources including historic ones, standards for replacement of structures located in hazardous areas and/or posing hazards, and restoring neighborhood and community character.
New	Action: Integrate community into Recovery Plan	Integrate recovery planning as an element of the community-based disaster response plan. Identify possible roles for community organizations, business, faith community, schools and neighborhoods in the recovery process.
New	Policy: Post Disaster Interim Housing Strategy	Establish a post-disaster interim housing strategy.
New	Program: Keep Residents Housed	Work with City Officials, the Red Cross and a coalition of stakeholders to develop a realistic post disaster housing recovery plan focused on keeping residents in Menlo Park after a major disaster. Plan needs to include temporary shelters while quickly enabling building owners to make repairs. Plan to focus on increasing the ability of residents to a) shelter in their homes or with a neighbor, b) in temporary locations (such as mobile housing sites) near where they live, or with a Menlo Park resident willing to temporarily house displaced residents. These efforts should be supplemented by Red Cross-led shelter locations. Program to include public education about the reality of life in a shelter (i.e., there are rules and typically they do not take pets) and the desirability of being prepared to shelter at home or in one's backyard until services are restored.
New	Action: Shelter Location Communication Plan	Prepare a pre-need communication plan designed to quickly publish locations of temporary and Red Cross shelters.

Land Use to Promote Resilience

Table 12:	Emergency '	Vehicle Access & Fire Flow (Water)
Draft Safety Element Page	Reference	Recommended Modifications
32	Policy S1.11: Visibility and Access to Address Safety Concerns	Require that development be designed to permit maximum visibility and access to law enforcement, ambulance, and fire control vehicles consistent with privacy and other design considerations.
36	Policy S1.39: Emergency Vehicle Access	Require that all private roads be designed to allow access for emergency vehicles as a prerequisite to the granting of permits and approvals for construction.
New	Program: Public Notice: Insufficient Emergency Routes	Publicly disclose new development locations without sufficient emergency route access or capacity. Work with residents to develop plans designed to help mitigate for their risk. Ensure all are aware of their Zonehaven zone, and registered with SMC Alert and other alert systems.
New	Policy: Fire District Response Time	Ensure that new roadways are developed in accordance with Fire District adopted response time standards for emergency vehicle access. Publish these standards at City's website. Update Municipal Code as needed.
New	Program: Development Access to Emergency Vehicles	In all new development, require access to be provided in accordance with Fire District adopted response time standards for emergency vehicle access, including adequate widths, turning radii, hard standing areas, and vertical clearance.
New	Program: Widen Critical Right of Ways	Develop a plan to widen critical rights-of-ways that do not provide adequate clearance for emergency vehicles. For areas that are not feasibly accessible to emergency vehicles, develop a contingency plan for reaching and evacuating people in need of treatment.
New	Policy: Water Supplies and Fire Flow	Require adequate water supply and fire flow throughout the city to meet fire demand during times of peak domestic water demand through a cooperative relationship with the local water districts serving Menlo Park.
New	Policy: Higher Water Flow	Require Fire District approval for larger housing projects that require higher water fire flow demands on water infrastructure. Ensure needed mitigation efforts are incorporated into project design, and adhered to in the implementation.
New	Policy: Traffic Calming Devices & Emergency Vehicles	Require usage of Fire District approved traffic calming devices on non-primary Fire District response routes only.

Table 13: Location of New Development		
Draft Safety Element Page	Reference	Recommended Modifications
31	Policy S1: Location of Future Development	Permit development only in those areas where potential danger to the health, safety and welfare of the residents of the community can be adequately mitigated to moderate or below levels, as detailed in the City's risk classification chart.
33	Policy S1.14: Geotechnical Studies	Continue to require site-specific geologic and geotechnical studies, from certified engineering geologists or other qualified professionals, for land development or construction projects subject to geologic hazards, including fault rupture, severe ground shaking, liquefaction. Landslides and collapsible or expansive soils in areas of potential land instability as shown on the State and/or other local geologic hazard maps or identified through other means.
33	Policy S1.15: Potential Land Instability	Prohibit development in areas of potential land instability identified on State and/or local geologic hazard maps, or identified through other means, unless a geologic investigation by a qualified geologist demonstrates hazards can be mitigated to a moderate or below acceptable level as defined by the State of California in and/also consistent with any applicable State and local standard and requirement such as
New	Program: EIR Workshops	Hold public workshops on the Environmental Impact Report process, designed to educate the public on the process and procedure required by law and how to make effective comments.
37	Program S1.D Require Early Investigation of potential Hazard Conditions	Require that potential geologic, seismic, soils and/or hydrological problems confronting public or private development be thoroughly investigated at the earliest states of the design process, and that these topics be comprehensively evaluated in the environmental review process by technical experts.
31	Policy S1.3: Hazard Data and Standards.	Integrate hazard data (food, earthquake, sea level rise, etc.) from and risk evaluations that follow criteria into the development review process and maintain, develop and adopt up-to-date FEMA standards, such as, and to reduce the level of risk from natural and human caused hazards for all land uses.
New	Action: Risk Assessment Chart	Develop, maintain, and update a risk assessment chart, with any necessary references to State statues, and include it in the Safety Element.

37	Program S1.E	Modify the Zoning Ordinances as needed when new	
	Modify the	information on natural hazards becomes available from	
	Zoning and	, and to provide for hazard reduction	
	Subdivision	measures such asas part of the design	
	Ordinances as	criteria for development review. Review the Subdivision	
	Needed to	Ordinance (No:) and modify as needed to	
	Address Hazard	include hazard reduction in the process of dividing land	
	Mitigation	for development.	
37	Program S1.B:	Maintain databases and maps of geologic and other	
	Maintain-Up-	hazards, and post links to these at the City's website, to	
	to-Date Hazard	identify areas prone to hazards for planning purposes on	
	Maps and	an on-going basis concurrently with updates to the	
	Databases.	General Plan Housing Element.	
31	Policy S1.5:	Require that all new habitable structures incorporate	
	New Habitable	adequate hazard mitigation measures as detailed in	
	Structures	to reduce identified risks from natural	
		and human-caused hazards.	

Tab	Table 14: Long-Range Hazard Considerations		
Draft Safety Element Page	Reference	Recommended Modifications	
New	Policy: Adequate Mitigation Measures	Periodically review trends and projections of future fire, flood and earthquake risk and corresponding hazard risk reduction capabilities to ensure that mitigation measures are adequate.	
New	Program: Review ConnectMenlo	Conduct an objective outside review of the ConnectMenlo Program-level EIR and zoning ordinances to determine if new information on hazards and risks warrants additional mitigation measures.	
New	Policy: Climate Change Trends	Incorporate forecasted impacts from climate change into trends and projections of future risks and consideration of policies to address identified risk.	
New	Program: National Policy and NFPA 1600 Review	Periodically review national policy and National Fire Protection Association NFPA 1600 standards for all hazards disaster/emergency management and business continuity programs and make relevant updates to the City's disaster/emergency preparedness efforts.	
New	Program: Update Risk Assessment Tool	Using best available data and tools, update the flood, fire and earthquake risk assessment regularly to account for climate change or other factors, and alert public and private landowners in future high-risk areas regarding changes in hazard severity or risk levels	
New	Program: Avoid Expansion in High-Risk Areas	Avoid significant expansion of new development, critical facilities, and infrastructure in areas subject to extreme threat or high risk from fires, flooding and/or earthquake-related risk unless all feasible risk reduction measures have been incorporated into project designs or conditions of approval	

Tabl	e 15: Public	Utilities & Critical Infrastructure
Draft Safety Element Page	Reference	Recommended Modifications
New	Policy: Strengthen Utilities	Promote the strengthening of planned utilities, the retrofit and rehabilitation of existing weak structures and lifeline utilities, and the relocation or strengthening of certain critical facilities to increase public safety and minimize potential damage from seismic and geological hazards.
31	Policy S1.2: Location of Public Improvements	Avoid Prohibit locating new public improvements, utilities and waste water treatment facilities in Menlo Park areas with identified flood, geologic and/or soil hazards to avoid any extraordinary maintenance and operating expenses, and risk to public health. When the location of public improvements utility is already there, establish and enforce effective mitigation measures.
32	Policy S1.6: Design and Location of Utilities	Monitor appropriate location, design, construction, maintenance and inspection standards for utility systems traversing hazard areas within the city limits. This would include evaluating and upgrading outdated systems and infrastructure, integrating green infrastructure as much as practical, coordinating with the State Public Utilities Commission and location new utility systems away from potential hazard areas.
37	Program S1.F Work with the Public utilities Commission	Work with the California Public Utilities Commission to require public utilities to apply the policies in this element to the planning and operation of their facilities, and to coordinate their activities with local planning agencies.
36	Policy S1.33: Location of Critical Facilities	Locate Menlo Park planned critical facilities (e.g., hospitals, schools, Emergency Operations Center (E.O.C.) to minimize impacts from hazards, and encourage critical facilities planned by outside agencies (e.g., hospitals or clinics, schools) to also locate these facilitates to minimize impacts from hazards.
36	Policy S1.34: Continued Functioning of Utilities and Critical Use Facilities (Essential Service Buildings)	Encourage local public utilities and service providers to locate and design facilities and systems to ensure continued service in emergency conditions. Ask utility providers to Maintain ensure structural and operational integrity of essential public facilities during flooding and other emergency conditions.

	Table 16: Hazardous Materials		
Draft Safety Element Page	Reference	Recommended Modifications	
33	Policy S1.18: Potential Exposure of New Residential Development to Hazardous Materials	Minimize risk associated with hazardous materials by assessing exposure to hazardous materials of new residential development and sensitive populations near existing industrial and manufacturing areas.	
New	Action: Increased notification of development sites with hazardous materials	In public notices, staff reports, and other targeted or relevant communications pertaining to a particular development site with known hazardous materials, include prominent links to the State's Department of Toxic Substances Control, Cortese List along with status of "clean up."	
33	Policy S1.19: Potentially hazardous Materials Conditions Investigation	Continue to require developers to conduct an investigation, by a qualified specialist, of soils, groundwater, and buildings affected by hazardous materials potentially released from prior land uses in areas historically used for commercial or industrial uses, and identify and implement mitigation measures to avoid adversely affecting the environment or the health and safety of residents or new uses.	
33	Policy S1.20: Disposal of Existing Hazardous Materials on Sites Planning for Housing	Continue to require that sites planned for housing be cleared of hazardous materials (e.g., paint, solvents, chlorine) and the hazardous materials disposed in compliance with State, county and federal laws.	
33	Policy S1.17: Hazardous Materials Regulations	Review and strengthen, if necessary, regulations for the structural design and/or uses involving hazardous materials to minimize risk to local populations. Enforce compliance with current State and local requirements for the manufacturing, use, storage, transportation, and disposal of hazardous materials, and the designation of appropriate truck routes in Menlo Park.	
34	Policy S1.21: Pipeline Safety	Require, to the extent practical, that new pipelines and other channels carrying hazardous materials be placed to avoid residential areas and in particular, areas where the population is less mobile.	
38	Program S1.K Track Remediation Needs for Existing Known Hazardous Soils and Other Hazardous Materials.	Monitor remediation of existing known hazards, such as contaminated soils and clean-up of leaking or abandoned underground storage tanks, and publish findings at the City's website	

38	Program S1.J Require health and Safety Plan for Hazardous Materials	Require the preparation of health and safety plans to be used to protect the general public and all workers in construction areas from potentially hazardous materials. The plan shall describe the practices and procedures to protect worker health in the event of an accidental release of hazardous materials or if previously undiscovered hazardous materials are encountered during construction. The plan shall include items such as spill prevention, cleanup and evacuation procedures. The plan will help protect the public and works by providing procedures and contingencies that will help reduce the exposure to hazardous materials.
----	---	--

Ta	Table 17: Improve City Mitigation Programs			
Draft Safety Element Page	Reference	Recommended Modifications		
New	Policy: Aircraft Safety	Work with the Federal Aviation Administration, the San Francisco Airport, and local airports to establish aircraft corridors which minimize the exposure of Menlo Park residents to excessive noise and potential harm from air traffic hazards.		
New	Policy: Train Crossing Safety	Use technology to improve safety at grade crossings while causing the least environmental harm, including Quiet Zone improvements such as upgraded and updated warning devices, additional gate arms, extended and raised mediums, improved signage, and coordinated traffic signals.		
38	Program S1.N Investigating Potential Impact of Train Derailment on Emergency Services	Coordinate with Caltrain and Union Pacific. Expand to encompass emergency plans for all transit and paratransit operations.		
36	Policy S1.41: Heat Adaptation	Support strategies to help reduce the heat island effect and minimize its effect on the Menlo Park Community.		
39	Program S1.S Public Heat Respite	Incorporate public respite areas from heat when remodeling or developing new public buildings and open space. This could include landscaping, architectural, or design features as well as policies to allow community members into public buildings on days and nights with extreme heat.		

39	Program S1.T Heat Island minimization	Develop street tree and landscaping policies that minimize heat islands within Menlo Park, particularly in Disadvantaged Communities (see Figure S.13.) Heat Island Effect Map. Incorporate innovative shade design, water features and cooling centers at parks. Identify opportunities to implement cool corridors and other interventions to improve pedestrian comfort. Install cool pavement material on city streets. Explore climate-adapted urban design principles particularly for high heat areas, such as crossventilation, enhanced open space, use of cool material, green roofing and requirements for both heating and cooling of buildings.
----	---	--

Reduce Seismic Hazards

Table 18	Table 18: Reduce Risk from Seismic Related Hazards		
Draft Safety Element Page	Reference	Recommended Modifications	
New	Policy: Emergency Water Storage	Establish enough water storage to serve as an alternate drinking, sanitation, medical and fire-fighting water supply for at least 7 days in the event of a failure of water infrastructure delivery pipelines and/or local water districts serving Menlo Park.	
32	Policy S1.7: Hazard Reduction	Reform building code to require higher standards for building safety and post-earthquake re-occupancy to reduce post-disaster displacement of residents, especially renters. Continue to require new development to reduce the seismic vulnerability of buildings and susceptibility to other hazards through enforcement of the California Building Standards Code and other programs.	
37	Program S1.C: Review Building code updates	Work with a coalition of City officials, design professionals and community members to amend the City of Menlo Park's building code by to require higher standards for new buildings, considering not only basic safety but also post-disaster usage and occupancy. Continue to review State Building Code updates and incorporate local amendments as appropriate to require that new construction be designed under the most current safety standards. The review of updates should also consider requirements for facilities housing sensitive populations, such as seniors and persons living with disabilities.	

38	Program S1.H Enforce Seismic	Enforce seismic risk analysis and adequate construction standards through the building permit
	Risk Analysis and Adequate	and inspection process.
	Construction Standards	
38	Program S1.I	Continue to support the California Residential
	Review	Mitigation Program's (CRMP) Earthquake Brace &
	Approach to	Bolt program and consider establishing a program to
	Buildings in	help both residential and non-residential property
	High Seismic	owners identify if they own a building in a high
	Risk Areas	seismic hazards risk area or a seismically vulnerable
		building, including soft-story buildings, and identify
		what incentives <u>exist</u> to encourage repair or demolition.
New	Policy: Retrofit	Prioritize the retrofitting of the City of Menlo Park's
	Soft Story	most seismically vulnerable "soft-story" residential
	Residential	buildings. Soft story buildings have one of the highest
	Buildings	risks of significant damage during a large earthquake.
New	Program: Soft-	Work with a coalition of City officials, retrofit experts,
	story retrofits	landowners and community members to make
		recommendations designed to retrofit the hundreds of
		seismically dangerous Menlo Park "soft-story"
		buildings. Soft-story buildings share the following characteristics: 1) Wood-frame construction of two
		stories or more permitted according to building codes
		of 1978 and before. 2) Ground floor portion of the
		structure contains parking or other similar open
		walls, which cause soft or weak structural elements.
		Pursue State funding from new grant programs. Other
		ideas could include an Earthquake Retrofit fair,
		seismic retrofit ordinances, efforts to educate tenants
		on the risk, and to incent building owners to retrofit.
33	Policy S1.16:	Support State and Federal financial assistance or tax
	Funding	incentive programs to encourage repair, demolition or
	Earthquake Resistance	abatement of earthquake hazardous structures.
	Improvements	
New	Policy:	Promote the strengthening of planned utilities, the
	Strengthen	retrofit and rehabilitation of existing weak structures
	Utilities	and lifeline utilities, and the relocation or
		strengthening of certain critical facilities to increase
		public safety and minimize potential damage from
		seismic and geological hazards.

POLICIES, PROGRAMS AND ACTIONS Fire Hazards

7	Table 19: Reduce Fire Hazards & Risk			
Draft Safety Element Page	Reference	Recommended Modifications		
New	Policy: Meaningful Fire District Involvement	Meaningfully involve the Fire District in the major project design and review process.		
New	Policy: Assist private landowners in home hardening	Use public and private funding, where available, to the greatest extent practical to assist private landowners in implementing defensible space and building retrofits to achieve a low-risk condition.		
35	Policy S1.32: Fire Resistant Design	Encourage new homes to incorporate fire resistant design and strategies such as the use of fire-resistant materials and landscaping, and creating defensible space e.g., areas free of highly flammable vegetation.		
New	Program: Reduce risk of wildfire-urban interface fires	Ensure public and private landowners minimize the risk of wildfire moving from wildland areas to developed properties, or from property to property (including from embers) by increasing structural hardening measures (e.g., fire-rated roofing and fire-resistant construction materials and techniques), maintaining and improving defensible space.		
New	Program: Wildfire- Urban Interface risk- reduction program	Develop a comprehensive wildfire-urban interface risk reduction program and associated funding/financing for existing development to improve defensible space, increase home and structural hardening, and increase vegetation and fuels management in areas of Menlo Park at higher risk from fire.		
32	Policy S1.10: Safety Review of Development Projects	Continue to require hazard mitigation, fire prevention and adequate access for emergency vehicles in new development. Make standards easily accessible to the general public.		
35	Policy S1.30: Fire Equipment and Personnel Access.	Require adequate access and clearance, to the maximum extent practical, for fire equipment, fire suppression personnel, and evacuation for high occupancy structures. in coordination with the Menlo Park Fire Protection District- Publish these standards at the City's website.		

38	Program S1.M Fire Sprinkler Requirements	Work with the Fire District to evaluate whether to encourage sprinkler requirements that are beyond State-Minimum Code.
New	Program: Sprinklers in downtown businesses	Work with the Fire District to develop an incentive and funding/financing program aimed at encouraging building owners to add sprinklers to downtown City of Menlo Park businesses that currently lack sprinklers. Extend program to other small business zones, as needed.

Flooding and Dam Failure

Draft Safety Element Page	Reference	Water Storage Facilities Failure Recommended Modifications
New	Policy: Minimize risk from flooding	Minimize injury, loss of life, property damage and economic and social disruption caused by flooding and inundation hazards.
New	Policy: Municipal Regulations	Ensure flood plain regulations in the municipal code meet the latest FEMA requirements regarding new construction, redevelopment and major remodels.
New	Action: Master Storm Drainage Report	Develop or update a Master Storm Drainage Report to identify areas of the City's drainage system that may require update or modification.
New	Action: Drainage Improvement Program	Develop a drainage improvement program that identifies culverts and pipes that do not meet current standards and/or natural drainages that can benefit from natural systems enhancements.
New	Policy: Impervious surface	Employ strategies and design features that will reduce the amount of impervious surface (i.e., paved area) within new development projects.
New	Policy: Owner Initiative and Proactiveness	Encourage owners of buildings in flood-prone areas to take appropriate measures to reduce the likelihood of flood damage to their property.
34	Policy S1.26: Creeks and Drainage Ways	Seek to retain San Francisquito and Atherton creeks/channels in their natural state in order to prevent undue erosion of creek banks. Protect creek-side habitat by limiting development near creek bank and provide maintenance access along creeks where appropriate.

	1	
35	Policy S1.28: Regional Water Quality Central Board (RWQCB) Requirements	Enforce stormwater pollution prevention practices and appropriate watershed management plans in the RWQCB general National Pollutant Discharge Elimination System requirements, the San Mateo County Water Pollution Prevention Program, and the City's Stormwater Management Program. Revise, as necessary, City plans so they integrate water quality and watershed protection with water supply, flood control, habitat protection, groundwater recharge, and other sustainable development principles and policies.
35	Policy S1.29: Sea Level Rise	Consider sea level rise in siting new facilities or residents within potentially affected areas and maintain up-to-date sea level rise inundation data from U.S. Geological Survey. Data should indicate the projected extent of flooding should the project experience one (1) percent annual chance storm with or without sea level rise. • The baseline scenario shows flooding with a 1 percent annual chance storm. • The mid-level scenario shows flooding with a 1 percent chance annual storm and 3.3 feet of sea level rise. • The high-end scenario shows flooding with a 1 percent annual storm and 6.6 feet of sea level rise.
34	Policy S1.22: Flood and Tsunami Hazard Planning and Mapping.	Consider the Actively monitor the threat of flooding and tsunamis in planning and management practices to minimize risk to life, environment, and property. and Maintain and publish tsunami hazard zones maps and flood maps as new information is provided by the Federal Emergency Management Agency (FEMA) and other regional agencies. Establish a detailed risk-assessment evaluation tool designed to objectively assess risk and to permit only-uses and development where damage and impacts to health and safety can be minimized to a pre-established level in the event of inundation.

		T
34	Policy S1.23: Flood Damage Prevention	Continue to apply standards for any construction projects (new structures and existing structures proposed for substantial improvement) in areas of special-100-year floodplain zone flood hazard in accordance with FEMA and the Flood Damage Prevention Ordinance, including the use of floodresistant construction materials and construction methods that minimize flood damage. To the extent practical, locate new essential public facilities outside of flood zones, such as City operations facilities, police and fire stations, and hospitals, unless risks are minimized.
New	Policy: Evacuation Planning	Require all essential and critical facilities in or within 200 feet of a 100-year or 500-year flood zones to develop disaster response and evacuation plans that address the actions that will be taken in the event of flooding.
34	Policy S1.24: Potential Dam Inundation	Consider potential of risks from dam inundation in the development approval process by
New	Program: Dam Education	Educate the public on the potential risks from "sunny day" Bear Gulch and Felt Lake dam inundation possibilities. Also educate the public as to what to be aware of when traveling in other areas with dams.
New	Policy: Water storage facilities	Evaluate and monitor water storage facilities to determine which facilities might pose an inundation hazard to downstream properties.
38	Program S1.L Evaluate New Community Facilities Proposed in Dam Inundation Zones	Require that new community facilities located within dam inundation zones evaluate the potential for flooding and the impact on evacuation during the development approval process and develop appropriate evacuation plans and other mitigation measures as part of the approval process.
34	Policy S1.25 Dam Safety	Support programs by the California Division of Safety of Dams to retrofit or replace dams or to increase earthquake resistance of dams and mitigate impacts of dam failures. State efforts to inspect dams and evaluate dam safety requirements shall also be supported. Notify residents living in potential dam inundation areas of dam retrofitting efforts, and their risks should the dams fail before the retrofitting is completed.
34	Policy S1.27: Erosion and Sediment Control	Continue to require the use of best management practices for erosion and sediment control measures with proposed development in compliance with application regional regulations.

Public Safety Services

Table 21: Public Safety Services		
Draft Safety Element Page	Reference	Recommended Modifications
32	Policy S1.9: Community Safety Services and Facilities	In Coordination with other agencies, maintain adequate and cost-effective levels of safety services, facilities and programs to address safety concerns in Menlo Park.
New	Policy: Adequate equipment, personnel and support	Provide the Police Department with adequate personnel, equipment and state-of-the art technology to effectively combat crime, meet existing and projected service demands and provide crime prevention programs. These resources should be provided before anticipated needs.
New	Policy; Police Involvement in Review Process	Involve the City of Menlo Park Police Department in the development project design and review process.
New	Policy: Community Programs	Continue to support, develop and implement programs that help to develop positive relationships between the Police Department and community members and increase mutual trust and respect.
32	Policy S1.12: Provide a Safe Transportation System	Aligning with Circulation Element policies CIRC-1 through CIRC-1.9, provide and maintain a safe circulation system that promotes a healthy, safe and active community throughout Menlo Park.
New	Policy: Reimagine Policing	Prioritize efforts to reimagine community-based policing in Menlo Park.
New	Program: Working Group	Continue the efforts begun in 2022 towards the idea of making transformational reforms to public safety. Create a small working group, that includes the Police Chief or delegate, designed to identify areas for greater synergy across long-range planning and activities. Consider ideas such as establishing a new Public Safety and Disaster Resilience Department.

Table 22: Reduce Crime		
Draft Safety Element Page	Reference	Recommended Modifications
New	Policy: Crime Preventative Characteristics and Design Features	Promote and integrate crime preventative characteristics into all phases of the planning and development process. Maximize natural surveillance through physical design features, such as visible entryways from surrounding structures and businesses; well-designed and visible walkways and gates; well-lighted driveways, walkways and exteriors, and landscaping that enhances visibility.
New	Policy: well-lit community areas	Ensure that community areas and amenities such as transit stopes, sidewalks, plazas, parks, trails and bike paths are appropriately lighted, free of hiding places, and frequently patrolled.
New	Policy: Complementary uses	Maximize security of public spaces, recreational facilities, and new development by encouraging complementary uses that support safety.
New	Policy: Crime Prevention Education	Provide crime prevention education programs, including how to prevent or reduce bike thefts.

Table 23: Improve Pedestrian and Bicycle Safety		
Draft Safety Element Page	Reference	Recommended Modifications
New	Policy: Circulation Improvements	Make circulation improvements, such as placing clear signs for bikers and pedestrians, and providing buffers and traffic calming to tame automobile traffic around pedestrians and cyclists. Work with the Fire District to ensure that traffic calming devices do not restrict emergency vehicle access.
New	Policy: Encourage walking and biking	Furnish streets with bike racks, benches, lighting and landscaping, and repairing dangerous sidewalks, to encourage bicycle riding and walking
New	Policy: Safe pedestrian and bicycle movement	Enhance and maintain safe pedestrian and bicycle movement through the integration of traffic control devices, crosswalks, and pedestrian-oriented lightning, into the design of streets, sidewalks, trails and school routes throughout Menlo Park.
New	Policy Safe Routes for Kids	Support creation of safe routes that encourage children to walk or bike to schools and recreational facilities.
New	Policy: Remove impediments	Identify and attempt to remove impediments to pedestrian and bicycle access associated with rail, street, freeway and waterway crossings, and poorly marked or maintained pathways and sidewalks.

From: Lynne Bramlett <lynne.e.bramlett@gmail.com>

Sent: Monday, February 27, 2023 3:56 PM

To: _Planning Commission

Subject: Fwd: Prioritizing a Disaster Prepared Community -- Extensive Input into Safety Element

-- Resending

CAUTION: This email originated from outside of the organization. Unless you recognize the sender's email address and know the content is safe, DO NOT click links, open attachments or reply.

Dear Planning Commission,

I thought that I should also send you my input into the Safety Element. Pages 14-23 include a particular focus on matters pertaining to new development. Please see the below email to the Council. The items in red font are my suggestions. The Planning Commission is an important recommending body. While your role seems more focused on approving projects, I hope that you will consider adding more oversight to your role as it pertains to public safety as part of the development process. I spent considerable time researching what other jurisdictions have implemented and I incorporated ideas I thought particularly applicable to Menlo Park. We are concentrating our development in a multi-hazard area with high-density. This is known to increase the potential of loss of life, injury and property damage following disasters.

Please let me know if you have any questions. I would attend your meeting but I have a prior engagement. Thank you for your service to Menlo Park.

Lynne Bramlett
Organizing Member & President, MPC Ready
https://mpcready.org/
650-380-3028

----- Forwarded message -----

From: Lynne Bramlett < lynne.e.bramlett@gmail.com>

Date: Sun, Feb 26, 2023 at 11:45 AM

Subject: Prioritizing a Disaster Prepared Community -- Extensive Input into Safety Element -- Resending

To: <city.council@menlopark.gov>

Cc: Lynne Bramlett < lynne.e.bramlett@gmail.com>

Hello Council,

At your Feb 23 Emergency Meeting many members of the public expressed deep concerns about the City's response to the extended power outage situation and the prior one to the flooding in January. Better communication was frequently stressed along with a plan to reach the most vulnerable. Planning needs to be done BEFORE the disaster. Community-based groups want the City to follow the FEMA guidelines for a proactive Whole Community preparedness approach. Government efforts alone won't be nearly enough and the reactive approach is completely inadequate. I agree completely with the public's comments. A few mentioned earthquakes so I will link to the May 8, 2018 Study Session on the HayWired Scenario. That session included the direct warning of possible risk of litigation should enough people find out that the City could have done

more to prepare this disaster, but did not act. Yet, following the scary briefing I only heard the then Mayor's general advice related to personal go bags. I'm interested in action to reduce the risk of loss of life, injury and damage to property. We also want to quickly rebuild after a disaster. However, I point out that the risk of litigation is real and, possibly getting increased, because more people are realizing that he City isn't doing enough. However, if we start acting to do what's recommended, I believe the risk goes way down.

I am sending my input into the Safety Element because I did not see my post on CCIN. I have fixed a few typos. Otherwise, the input is the same. The knowledge of what we should be doing exists in terms of FEMA and disaster/emergency managers recommendations. We also have the NFPA 1600 standards for emergency/disaster management programs, which include the requirement of an Advisory Committee. We need a collaborative model that follows evidence-based practices.

Safety_Element_V23.pdf

Lynne Bramlett Organizing Member & President, MPC Ready https://mpcready.org/ 650-380-3028

From: Carolyn Ordonez <cardord@gmail.com>
Sent: Tuesday, February 28, 2023 2:08 PM

To: Chan, Calvin

Subject: Comments on environmental Justice draft

CAUTION: This email originated from outside of the organization. Unless you recognize the sender's email address and know the content is safe, DO NOT click links, open attachments or reply.

I want to start with the end of the draft. I live in the Flood Triangle and I consider myself interested in my neighborhood and how it fits into the city of Menlo Park. I receive a weekly newsletter from the city. I receive upcoming agenda items from councilwoman Nash weekly. I often attend city council meetings and planning commission meetings via zoom.

I never saw a survey who's results are presented in the draft. I would have taken the survey. I don't know what the outreach was but I surely was not informed.

Why is Flood Triangle, Lorelei Manor and Suburban Park always lumped together? All of Flood Triangle is directly adjacent to the 101 Freeway. A portion of Suburban Park is adjacent and Lorelei Manor is not adjacent to 101 at all. Flood Triangle is not in a flood zone. A portion of Lorelei Manor and Suburban Park are in a flood zone.

It is possible that Flood Triangle has a higher pollution Burden Score if the other two neighborhoods were not included in the average. The Pollution Burden score for the combined three neighborhoods is 71. 71 is incredibly close to the 75 that means so much to the environmental justice elements.

Please, separate the neighborhoods.

The Physical Description of Suburban Park, Flood Triangle and Lorelei Manor is incorrect on several points.

The bus service for the neighborhoods is only for the middle school students. No bus service for residents exists. I can not walk to Bay Road and stand at the bus stop and expect to get a ride anywhere. There is not a grocery store near by for all areas of the neighborhoods. There are not 'great transportation options' here unless you want to get in your car.

Flood park is definitely in the neighborhood but is not maintained and doesn't serve the neighborhoods. Soon the park will be under construction and not a useable space. Statements that are reality would be nice.

The description mentions Suburban Park as needing to exit on Bay Road. This is true for all three neighborhoods. I find a bias toward one neighborhood in the description.

I have felt since the day I moved to Menlo Park, 40 years ago, that the city of Menlo Park ignores the flood Triangle neighborhood. There is not 'city wide equity' and the housing element sites are reinforcing the inequality. We have a pollution burden rank of 18.6, a pollution burden score of 71. These numbers are JUST about there to be included in an underserved community.

Both numbers indicate a problem and and do not fit section 39711, Health and Safety Code. 'Areas disproportionately affected by environmental pollution and other hazards that can lead to negative public health effects, exposure or environmental degradation '.

Policy 1.4 Program 1.E

'Systematically assess neighborhood connectivity infrastructure.' If that means good quality roadways it is a frustrating exercise to get the City of Menlo Park to pay any attention to the streets of the Flood Triangle.

What does 'access to public facilities mean'? Libraries, community centers? Not in my neighborhood.

Flood Triangle is caught in the middle, not underserved enough and not served enough.

From: Naomi Goodman <nlgoodman@hotmail.com>

Sent: Tuesday, February 28, 2023 10:38 AM

To: _CCIN; _Planning Commission

Cc: Susan DesJardin

Subject: March 2 Webinar on Life Sciences/Biotech Safety Considerations for City Planning

CAUTION: This email originated from outside of the organization. Unless you recognize the sender's email address and know the content is safe, DO NOT click links, open attachments or reply. Members of the City Council,

I hope that members of the City Council and the Planning Commission will attend an upcoming webinar: *Planning For Life Sciences in Bay Area Communities*. This webinar, sponsored by the Sierra Club, will be informative for the Safety Element of the Housing Element Update.

https://www.sierraclub.org/loma-prieta/march-2-webinar-planning-life-sciences-bay-area-communities

Life sciences/ biotech developments are being proposed and constructed at many locations along the Bayshore, from South San Francisco to Sunnyvale. Builders prefer biotech to office and light industry uses due to the premium price that they can get for these buildings. Although I am not aware of any such developments proposed for Menlo Park at this time, it is important that the City have policies in place to protect residents and the environmental health of the Bay.

Naomi Goodman Menlo Park From: Lynne Bramlett <lynne.e.bramlett@gmail.com>

Sent: Wednesday, March 1, 2023 10:51 AM

To: _CCIN

Cc: __Planning Commission; Lynne Bramlett

Subject: Invitation to attend HayWired Scenario Exercise Toolkit Workshops this March

CAUTION: This email originated from outside of the organization. Unless you recognize the sender's email address and know the content is safe, DO NOT click links, open attachments or reply.

Hello,

Please see the forwarded invitation to attend one of three trainings on the new HayWired Scenario Exercise toolkit. I signed up for the March 27 training in SF. The USGS briefed Menlo Park on the HawWired Scenario on May 8, 2018 at a Council Study Session. An eruption of the Hayward fault, as described in the HayWired Scenario, is predicted to have a significant serious impact to Menlo Park -- especially District 1. I hope that some of you will join me in attending at least one of the workshops.

Dear colleagues,

You are invited to attend one (or more) of three workshops in March that will provide an orientation to a new <u>Haywired Scenario Exercise Toolkit</u>. The workshops are designed for individuals interested in holding discussion-based exercises within their organization in order to improve planning, mitigation, preparedness, and recovery.

The Toolkit is based on the <u>USGS HayWired Earthquake Scenario</u>, which explores a magnitude 7.0 earthquake on the Hayward Fault and the physical, technological, and societal impacts it will cause throughout the densely urbanized and interconnected Bay Area region. This comprehensive scenario report provides a wealth of information spanning many themes and topics.

To facilitate the use of this information, the United States Geological Survey, Earthquake Country Alliance, California Resiliency Alliance, and many other partners have designed a Toolkit for use by businesses, government agencies, non-profits, community groups, and other organizations to plan, lead, and learn from discussion-based exercises.

Each workshop will include an overview of the Toolkit and its accompanying Facilitator Tools that provide detailed guidance and useful imagery for many potential exercise ideas. This will be followed by group discussion-based exercises so that attendees can experience how they can put the Toolkit into action. Each workshop will use a different exercise idea from the Toolkit.

Workshop Locations and Dates:

United States Geological Survey, Menlo Park

Thursday, March 9, 2023

9 am - 12:30 pm

San Francisco Department of Public Works

Thursday, March 27, 2023

9 am - 12:30 pm

Federal Emergency Management Agency, Oakland

Thursday, March 29, 2023

1 pm - 4:30 pm

LEARN MORE AND REGISTER

We hope you can join us!

Monika Stoeffl, Executive Director, California Resiliency Alliance

Mark Benthien, Executive Director, Earthquake Country Alliance (@ SCEC)



.....

Each year, the California Governor's Office of Emergency Services (<u>Cal OES</u>) applies to <u>FEMA</u> for <u>NEHRP</u> state assistance, a portion of which is then subawarded to the Southern California Earthquake Center (<u>SCEC</u>) to administer ECA's earthquake education, outreach, and mitigation activities. Additional ECA activities are supported through SCEC's funding from <u>NSF</u> and <u>USGS</u>, and at times other sponsors.

SCEC/ECA's mailing address is: University of Southern California

3651 Trousdale Parkway #169,

Los Angeles, CA 90089

To join ECA (free), complete our membership request form.

To discontinue your ECA membership and be removed from our email lists, please use our <u>unsubscribe</u> page.

From: Mark Schlocker <mschlocker@yahoo.com>

Sent: Thursday, March 2, 2023 11:04 PM

To: Chan, Calvin

Subject: Environmental Justice Element Feedback

CAUTION: This email originated from outside of the organization. Unless you recognize the sender's email address and know the content is safe, DO NOT click links, open attachments or reply.

Hi Calvin,

2 topics from somebody who has experienced "poor environmental conditions" and "low levels of homeownership" per slide 21 in the Environmental Justice Element Community Meeting slides.

Poor environmental conditions:

These exist West of 101 as well. I've spent the last 4 years living in various locations in Menlo Park along Caltrain. The horn creates poor environmental conditions. **My proposal is train grade separation** like San Carlos, Belmont, and Hillsdale. Safer too. Better for traffic, sustaining the higher population density you are trying to achieve without ruining the quality of life of vocal homeowners.

Low levels of homeownership:

Everybody who didn't buy over 5-10 years ago is economically burdened. It's never going to be cheap here but cheap(er) would benefit many.

My proposal is to satisfy extreme single family housing demand at SRI/Parkline. Abolish/waiver your 7,000 square foot lot requirement. People will be plenty happy with half that. See Coronado, CA which did exactly that and the houses are still worth \$2M-\$3M on 3,500 sqft lots because people like them. 100 new SFH would take up 10 acres and you have 53 acres left for everything else. Bonus if you can do this with NO HOA.

Even doctors or dual tech can't afford a single family house here anymore. Only elites. It's not worth living here long-term anymore. More SFH inventory can help more people want to stay.

The solution is not more apartments. Pre-covid I lived in an older apartment that was never at capacity. Post-covid you see Springline open up with 183 units and they are not even half full after 7 months of trying to fill it. Offering 2 months free, still not full.

How does anybody expect to fill 400+ more apartments/condos at Parkline?

Mark Schlocker

From: Naomi Goodman <nlgoodman@hotmail.com>

Sent: Thursday, March 9, 2023 1:33 PM

To: Chan, Calvin

Subject: Comment on Draft Environmental Justice Element

CAUTION: This email originated from outside of the organization. Unless you recognize the sender's email address and know the content is safe, DO NOT click links, open attachments or reply. Mr. Chan,

Subject: Comments on Draft Environmental Justice Element, Public Review Draft

Mr. Chan,

Please include the following considerations in the Environmental Justice Element.

- 1. Making a community welcoming to minorities requires not only policies to prevent displacement and gentrification, but also policies to <u>preserve cultural resources and businesses valued by those minorities</u>. The Housing Element proposes to replace the only two Hispanic groceries in Menlo Park west of the freeway (El Rancho Market and La Hacienda) with housing. These businesses provide essential services to Belle Haven and East Palo Alto. <u>If they are displaced, there needs to be city assistance to help them relocate in the same general area</u>.
- 2. The rapid growth of the Life Sciences District, with five new projects in the works and many existing facilities in operation, poses risks to the health and safety of residents in Belle Haven and East Palo Alto. Please see my March 9, 2023 comments on the Draft Safety Element for details. In addition, many life sciences facilities are bad neighbors: they operate 24/7 with accompanying truck traffic, have noisy HVAC systems, and loom over neighboring houses (1). Added facilities will encourage highly-paid technical staff to move to the area, worsening gentrification. The placement of biotech facilities immediately adjacent to East Palo Alto homes poses an environmental justice concern. This should be recognized in the Environmental Justice Element even if these homes are not in Menlo Park.
 - (1) Webinar: Life Sciences/Biotech Safety Considerations for City Planning. Hosted by Loma Prieta Chapter of the Sierra Club, March 2, 2023. https://sites.google.com/view/lifescienceswebinarinfo/home

Please contact me if you have any questions.

Naomi Goodman, MSPH 897 Woodland Ave

Menlo Park, 94025

650-322-2124

To: Menlo Park City Council

From: Naomi Goodman, MSPH

Subject: Comments on Safety Element: 2022-2023 Update, Public Review Draft

Councilors,

The Draft Safety Element of the Housing Update is missing several critical measures needed to protect the residents of Menlo Park from natural and manmade hazards. Please add these elements to the Safety Element with sufficient detail to define needed steps and a timeline for action.

1. Address impacts of legacy hazardous waste contamination on future land use

East Menlo Park has an extensive history of industrial land use, dating back to the 1940s. The Draft Safety Element contains a list of sites with potential chemical hazards from the California Department of Toxic Substances Control EnviroStor database and Water Resources Board Underground Storage Tank and Cleanup Program Sites list. However, the plan does not specify how these listings will be used to guide project review or to ensure safety. By themselves, these sources are not sufficient to evaluate future risk to residents or workers at these sites, for the following reasons:

- a. Sites that have been "closed" may have been cleaned up to levels that are not protective for a land use different from that evaluated in the closure action.
- b. Past site investigations did not test for chemicals that have recently been recognized as hazardous, such as per-and-poly-fluorinated alkyl substances (PFAS), or the sites may have residual contamination at levels above recent, more stringent cleanup standards.
- c. Soil and groundwater contamination often migrates beyond property boundaries; contaminated groundwater may underly land distant from the source, posing a risk via soil vapor migration into buildings.
- d. Sea level rise along the Bayshore has the potential to move buried contaminants to shallow soil or groundwater distant from the source.

Please add a requirement to the Safety Element to hire an independent consultant to review proposed projects in areas of the city with past industrial use, and to recommend whether further investigation is needed. The consulting firm should have expertise in the successive stages of a site assessment and cleanup: Phase 1/Phase 2 site investigations, chemical sampling and analysis, risk assessment, and hazardous waste site remediation. The Safety Element should define the criteria triggering each stage of the assessment. The Safety Element should provide for formation of a citizen task group to guide and review the results of the site assessments.

2. Address safety for existing and future Life Sciences developments

In 2002, Menlo Park created a Life Sciences District to attract life sciences research and development (R&D) facilities. These facilities are attractive to cities because they produce revenue; however, they pose <u>significant hazards that are not addressed in the Safety Element</u>, or in Chapter 16.44 of the Municipal Code that created the District.

It is critical that Menlo Park adopt language in the Safety Element to address the potential hazards of life sciences R&D, particularly with the proximity of the Life Sciences District to residential areas and schools in Belle Haven and East Palo Alto. The Safety Element should state the acceptable limits on the level of risk to human health and the environment as defined by allowable Biosafety Level (BSL), with increasing risk represented by BSL-1 to BSL-4¹. A Sierra Club, Loma Prieta Chapter, Nov 11, 2022 white paper² gives an apt summary of the risks:

"Bio-tech labs deal with a wide range of infectious agents from benign to lethal. Therefore, it comes with a certain level of risk. However, these risks are not well understood. Cities need to manage the risks with a clear understanding of differences between biosafety levels (BSL) 1- 4. "

"In an urbanized setting, some of the biological infectious agents being studied, at BSL 2 and 3, and animal research could create a health emergency in the event of human error, accidents or in disasters such as serious seismic events. Furthermore, siting of such facilities in shoreline areas, identified as flood zones and high liquefaction zones, can create potential vulnerabilities for the regional Bay ecology and human health should public infrastructure be compromised and emergency protocols fail."

There are currently five proposed Life Sciences R&D projects under review in East Menlo Park, in an area that already has a high concentration of such facilities and is identified by the U.S. Geological Survey as a high liquefaction zone³:

- 1050 O'Brien Drive and 1320 Willow Road
- 1030 O'Brien Drive
- 1105 and 1165 O'Brien Drive
- 1350 Adams Court
- CSBio Phase 3 (1075 O'Brien Drive)

There are currently no policies or ordinances in Menlo Park, San Mateo County, or the State of California that regulate the risk level of activities in these facilities or give the city power to withdraw an operating permit if unsafe conditions exist.

I urge the Council to place a temporary ban on BSL-3 facilities until appropriate controls can be put in place at the City or County Level. BSL-4 facilities should never be situated near residential areas.

¹ See background on biosafety levels and regulatory approaches on Page 4 of this letter.

²Planning Review and Entitlements of Biotech Developments. Sierra Club Loma Prieta Chapter, Nov. 11, 2022 https://www.sierraclub.org/sites/www.sierraclub.org/sites/www.sierraclub.org/files/2023-

^{02/}BioTech%20Biosafety%20Level%20Laboratories%20guidelines%2011-11-22.pdf

³ USGS Liquifaction Susceptibility Map,

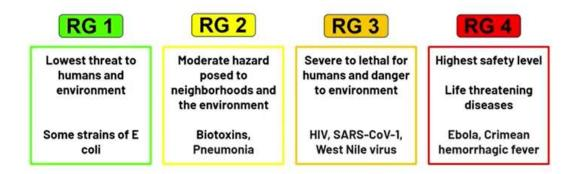
https://earthquake.usgs.gov/education/geologicmaps/kml/liquefaction.kmz

<u>I concur with the recommendations of the Sierra Club white paper</u>. These points should be addressed in the Safety Element.

- Determine the Biological Safety Levels
 While Level 1 labs are generally considered safe, Level 2 labs are not advisable where there is the potential for structural failure. San Francisco Airport and all area airports do not permit Levels 2, or above, within some Land Use Safety Compatibility Zones. In addition, structural or infrastructure failure for biosafety lab buildings on soils subject to liquefaction in seismic events, such as bay fill, should be carefully considered as it could pose a community and/or environmental safety risk.
- Consider prohibiting Level 3 and Level 4 labs, entirely, in urban and shoreline areas, because of public safety.
- Consider risks from flooding and public infrastructure safety, including flooding and subsurface impacts from sea level and groundwater rise, for biosafety labs above Level 1.
- Require the applicant to submit in writing the BSL for the proposed project with a
 provision that changing to a higher level BSL will not be allowed without prior review and
 approval by the city and may not be allowed at all if so determined by the city.
- In the case of a speculative development where the final tenants or buyers may not be known during the city entitlements process, include the allowed BSL in the entitlements and in the EIR. After entitlement, require the developer to submit, in writing, the BSL for each company that is being considered for rental or purchase of space in the development, as they occur, before the lease or purchase is finalized, to ensure compliance.
- Any change to the BSL level will need review at City Council level and may not be allowed.
 In addition, re-evaluation under CEQA may be required.
- Require the applicant to identify the range of diseases to be studied and the agents to be used in the proposed facility.
- Require the applicant to define emergency protocols and safety design features for the building(s) and surrounding area, including Bay wetlands.
- Require the applicant to define safety redundancy measures for HVAC and air exhaust systems, waste disposal and storm water management systems, water quality safety, etc. in the building(s) design and long-term use
- Require the applicant to identify if animals will be used in the research and how they will be housed, secured, and protected.
- Require rigorous environmental assessments for any potential air or water pollution, or waste disposal materials generated by the facility, especially airborne particles or biohazardous materials.
- Include a biological safety analysis and health impact report on potential short and longterm safety impacts on the city, the bay, and the regional environment. This should be a key component of the Environmental Impact Review process.
- Require a monitoring and verification program to ensure that the facility is complying with
 the city requirements and the proponent's commitments to the city and all related
 regulatory agencies (e.g. fire dept, Cal-OSHA, CDC, USDA, etc.) including inspections and
 violations reports.

Biosafety Levels and Regulatory Approaches - Background

As detailed in a recent webinar⁴, The National Institutes of Health defines four risk groups (RG) for bioscience research. Examples of organisms in each risk group are shown below.



Four biosafety levels (BSL) are defined for life sciences laboratories, BSL-1 through BSL-4, in order of increasing requirements to prevent harm to humans and the environment through release of a living organism (e.g., inoculated test animal, infectious agent). The BSL for a particular laboratory is based on a risk assessment that considers the RG of the organism and the use to which it is put. As the BSL level increases, government laboratories must adhere to increasingly stringent standards for equipment, worker protection, decontamination, waste disposal, release incident reporting, etc.

Unfortunately, privately owned biotech R&D facilities, such as the development projects pending in District 1, are not required to adhere to the National Institute of Health requirements for BSL levels 1 through 3. Below the BSL-4 level, there are <u>no constraints</u> on the type of research that is conducted other than US-EPA and OSHA standards that apply to all industries that use hazardous chemicals.

Municipalities that host life sciences facilities have adopted two different paths to minimize risks. Some have placed a blanket ban on BSL-3 labs, while others have required review by an advisory committee of citizens with a life science background, trained in the NIH procedures. In general, smaller cities similar to Menlo Park have opted for a ban, given the difficulty of training volunteers in the review process and dealing with the required monitoring and auditing duties. The webinar page in Footnote 1 lists examples of towns and cities in the Boston, MA-area that have enacted policies and ordinances.

⁴ Webinar: Life Sciences/Biotech Safety Considerations for City Planning. Hosted by Loma Prieta Chapter of the Sierra Club, March 2, 2023. https://sites.google.com/view/lifescienceswebinarinfo/home

3. Seismic Risk

As a lifelong California resident, I am acutely aware of earthquake risks. Driving from my home in the Willows to downtown Menlo Park, I pass dozens of *soft-story* buildings. These are typically two- to eight-unit apartments or condominiums with residential areas built over parking, often supported by nothing more than a few poles. An example of a soft-story building is shown in Figure 1:



Figure 1 Example of a four-unit, soft-story building

Soft-story buildings can fail catastrophically in a strong earthquake, with possible loss of life and housing stock. Although the Safety Element mentions plans to encourage retrofit of these buildings, that will not result in timely action. We need to be more proactive.

To understand the magnitude of the problem, in November 2021 I undertook an informal survey to estimate the number of multi-unit buildings having residential units over parking, in the entirety of Menlo Park. This was done by viewing buildings in Google Maps Street View and 3D mode. I marked properties containing <u>potential</u> soft-story buildings on county parcel maps. The determination whether these are in fact soft-story requires inspection by a structural engineer.

An example of my survey output is shown in Figure 2, for the Mills Tract neighborhood; parcels containing apparent soft-story buildings are marked in purple. Similar maps were prepared for other neighborhoods with a high concentration of multi-unit buildings. A total of <u>239 parcels</u> were identified that contain potential soft-story buildings. This survey, while of uncertain accuracy, gives a sobering picture of the magnitude of the problem. Many of these parcels contain multiple buildings, and the units per building typically vary from two to eight. The count also includes much larger buildings with underground garages that may or may not meet current earthquake codes. Thus, the total number of <u>housing units</u> at risk may be several thousand and the number of <u>residents</u> potentially affected may be as high as 5,000.



Figure 2. Mills Tract parcels containing potential soft-story buildings (purple)

These results point to the need to conduct a more rigorous survey and to find ways to incentivize or require owners to retrofit or replace these buildings. A "soft-story" retrofit ordinance, such as those in Palo Alto and Berkeley, could be coupled with financial incentives to replace the buildings with taller structures, to help meet a future state housing allocation.

For the Safety Plan, please include the following actions to be undertaken as soon as possible:

- Hire a structural engineer to conduct a survey of soft-story units across Menlo Park
- Develop a soft-story retrofit ordinance applicable to multi-unit buildings
- Apply for state or federal funding to support loans or grants for building retrofits

Please contact me if you have any questions.

Naomi Goodman, MSPH 897 Woodland Ave Menlo Park, 94025 650-322-2124

Cc:

Calvin Chan, Senior Planner, City of Menlo Park Planning Commission, City of Menlo Park From: Tom Bolich <batholich@sbcglobal.net>
Sent: Thursday, March 9, 2023 12:31 PM

To: Chan, Calvin

Subject: COMMENTS ON DRAFT ENVIRONMENTAL JUSTICE PLAN

CAUTION: This email originated from outside of the organization. Unless you recognize the sender's email address and know the content is safe, DO NOT click links, open attachments or reply.

Back on May 31, 2022, I provided comments on your Draft Housing Element to the City Council relative to Site 38 on Sheridan Drive, adjacent to Suburban Park, and it appears that those concerns have not been fully addressed in your Draft Environmental Justice proposal. Specifically, in the following two sections: Element 5.3 - Housing Distribution, and in Housing Element-Chapter 8, Program H2.B - Protect Existing Housing.

As I pointed out in my previous correspondence, while I understand that SB-1 mandates require each city in California to update their General Plan Housing Element and your Environmental Justice Plan, I would question why you failed to keep your 2nd "Specific Purpose" – **Maintain Quality of Life**, in mind when you considered the various sites around Menlo Park for higher density housing. Quality of Life Point #9 clearly says that the city should only "encourage new housing in locations supported by existing or planned infrastructure."

Site 38 ia served by relatively narrow streets with only two outlets to Bay Road, and which is nowhere near any of the facilities or infrastructure required (as defined by your own Housing document) to serve high-density housing - facilities such as schools, transit service or Caltrain, commercial businesses or grocery stores. As a result, Site #38 has an AFFH score of **only 2** out of a possible 7.

Placing a multi-story, high-density housing development on the old Flood School property Site #38 would therefore appear to be in direct opposition to your own stated Environmental Justice goals, as stated in Chapter 8 of the Housing Element under Program H2.B, to preserve and protect the quality and quantity of **existing** housing within Menlo Park neighborhoods. Adding between high density housing at the end of Sheridan Drive, whose only outlet would be Hedge Road, would severely impact the existing quality of life on this existing neighborhood.

I would therefore urge you to please focus the Environmental Justice Plan's Housing Distribution on those sites located closer to downtown Menlo Park where they would be in proximity to major transportation corridors (El Camino Real) and public transit (Caltrain), along with all the other required infrastructure described under AFFFH goals. By selecting sites closer to the downtown area, you would also better address your Policy LU-2.1 on Neighborhood Compatibility, ensuring that the new residential development is compatible with the scale, look, and feel of the surrounding neighborhood and the city's character.

Thank you for	r considering these	comments in the context of the	City's E	Environmental	Justice Plan!

Yours truly,

Thomas Bolich

From: Katherine Dumont <khdumont@gmail.com>

Sent: Friday, March 10, 2023 4:50 PM

To: Chan, Calvin

Subject: Feedback on EJE & SE

CAUTION: This email originated from outside of the organization. Unless you recognize the sender's email address and know the content is safe, DO NOT click links, open attachments or reply.

Dear Senior Planner Chan,

I support prioritizing the EJ&S Element policies and programs that were identified by city-sponsored outreach to Belle Haven and Bayfront--the two communities most adversely affected by climate change and past discriminatory policies.

These include:

Support for Complete streets and funding of transportation infrastructure improvements to support cyclist and pedestrian safety and to mitigate automobile congestion and air pollution.

Support and funding for programs aimed at providing Safe and Healthy Housing for underserved communities, including:

- Anti-Displacement Policies to protect low-income residents, including tenant protection programs
- Zoning and land use decisions that support affordable housing being distributed throughout the city
- Protecting residents from the effects of sea-level rise, groundwater rise, and extreme heat.

Support and fund programs to support equitable access to healthy food and community resources.

In the meeting I attended, there was a lot of frustration expressed about the lack of action by the City; community members felt the city had ignored their feedback in the past. Therefore, ongoing community engagement and outreach, done in a culturally sensitive and appropriate manner, is especially important.

Thank you, Katherine Dumont Menlo Park resident From: Lynne Bramlett < lynne.e.bramlett@gmail.com>

Sent: Friday, March 10, 2023 1:06 PM

To: _CCIN

Cc: Chan, Calvin; Lynne Bramlett

Subject:Environmental Justice Element InputAttachments:Memo_EJ_Input_LynneBramlett.pdf

CAUTION: This email originated from outside of the organization. Unless you recognize the sender's email address and know the content is safe, DO NOT click links, open attachments or reply.

Dear City Council and Staff,

Please see my attached input into the Environmental Justice Element. The input focuses on these key areas:

- 1. The document should be more concisely written and better organized. I offer my services to help.
- 2. The history portion should be fact-based. It omitted key details.
- 3. The elephant in the room is the development pipeline in District 1. This is a major cash cow for the city. Development needs addressing.
- 4. Outreach. I would like a table with public meetings and the numbers attending, and perhaps categorization. While I realize the EJ element rightly focuses on District 1, it is also a way to educate residents across all of Menlo Park. To me, many are unaware of the City's concentration of development in District 1. Getting them informed would be important to later efforts focused on reducing the development revenue stream. More residents need to know about the direct harm development is causing to people.
- 5. Goals, Policies and programs. I believe these need major work. I did not focus on these as I know the Climate Resilient Communities led effort has done so. I have been unable to join their efforts due to my travel schedule. However, I agree with their ideas. I also agree with the input you have received from resident Naomi Goodman.

I would like the city to form a working group composed of staff and representatives from Belle Haven focused community organizations and then work to revise the draft before the next revision goes out for public review.

Lynne Bramlett 650-380-3028

To: City Council of Menlo Park

Cc: Calvin Chan

Re: Public Input into City's Draft EJ Element

Date: March 10, 2023

Overall Comments:

- 1. The document should be more concisely written and better organized. It includes repetitive information, wordy sentences and "self-congratulatory" statements. A capable editor is needed. All unnecessary information should be removed. Less important information should go into an Appendix. The Neighborhood Profiles seem unnecessary. They took up much space and I think they could confuse people into believing that injustice has been spread, more or less evenly, throughout Menlo Park. Many residents, I believe, have no idea as to the extent of the development and past injustices. So, I would remove the neighborhood profiles. I offer my services to help improve this document as a written piece.
- 2. The history portion should be fact-based. It omitted financial and other relevant details of the City's history with its former Las Pulgas Redevelopment agency. It also omitted the ConnectMenlo exercise, which did not follow State requirements for an authentic general plan update. It presented Menlo Park as a City voluntarily interested in preparing an Environmental Justice Element. However, Menlo Park is required to prepare one, or to revise its existing General Plan Elements to include Environmental Justice features. The document referred to the ConnectMenlo Guiding Principles as meaningful. Unfortunately, these are platitudes only that lack measurement and reporting.
- 3. The elephant in the room is the development pipeline in District 1. This shows no sign of abating. Efforts to slow or temporarily halt the development have not succeeded. For decades, the District 1 development has been a major "cash cow" for Menlo Park. The development is creating most of the environmental injustices. If the City sincerely cared about environmental justice for District 1, I would expect to see specific draft policies, programs or actions focused on fixing the root-cause of the problem: development. The development represents a major conflict of interest between the public good and the city's desire for the revenue. It's time for the city to evaluate ways to reduce the city's dependence on development revenue coming from District 1. Policies related to same would be appropriate to include in this EJ Element.
- 4. Outreach. Please add concise table with public meetings and how many attended.
- 5. **Goals, Policies and Programs**. These were often vaguely worded. There were so many, they needed prioritization and a plan to implement them. As noted above, I saw none directly related to fixing the root-cause of the injustice: development in District 1.

The Climate Resilient Communities efforts have led to many valuable suggestions for improving the EJ Element. I support these efforts. I also ask the City to take a more collaborative approach to the next revision. Work with a core team to revise the draft.

From: Lynne Bramlett <lynne.e.bramlett@gmail.com>

Sent: Monday, March 13, 2023 12:58 PM

To: Chan, Calvin Lynne Bramlett

Subject: Re: Environmental Justice Element Input

Attachments: CMP_Email_Logo_100dpi_05d92d5b-e8e3-498f-93a6-d0da509bd6021111111111.png

CAUTION: This email originated from outside of the organization. Unless you recognize the sender's email address and know the content is safe, DO NOT click links, open attachments or reply.

Thank you Calvin. The Safety Element input that I submitted earlier has suggested policies and programs related to development in District 1. They could be added to the EJ Element. The EJ Element is also supposed to be community driven with significant public engagement and leadership from the impacted community. CRC is not based in Belle Haven. They are paid by Menlo Park. I see a conflict of interest.

We need local Belle Haven leadership to drive further input and the revision process. A coalition of stakeholders should take this process over. The lack of any development related policies, in the city's draft is extremely troublesome.

Based on my understanding of the SB1000 legal requirements, Menlo Park is grossly out of compliance. This needs rectifying.

Lynne

On Mon, Mar 13, 2023, 12:11 PM Chan, Calvin < CChan@menlopark.gov > wrote:

Hello Lynne,

Thank you for the correspondence. I have shared with other members of the project team.

Calvin



Calvin Chan Senior Planner City Hall - 1st Floor 701 Laurel St. tel 650-330-6763 menlopark.gov

*Note our emails have changed to @menlopark.gov

From: Lynne Bramlett [mailto:lynne.e.bramlett@gmail.com]

Sent: Friday, March 10, 2023 1:06 PM **To:** _CCIN <<u>city.council@menlopark.gov</u>>

Cc: Chan, Calvin < CChan@menlopark.gov>; Lynne Bramlett < lynne.e.bramlett@gmail.com>

Subject: Environmental Justice Element Input

CAUTION: This email originated from outside of the organization. Unless you recognize the sender's email address and know the content is safe, DO NOT click links, open attachments or reply.

Dear City Council and Staff,

Please see my attached input into the Environmental Justice Element. The input focuses on these key areas:

- 1. The document should be more concisely written and better organized. I offer my services to help.
- 2. The history portion should be fact-based. It omitted key details.
- 3. The elephant in the room is the development pipeline in District 1. This is a major cash cow for the city. Development needs addressing.
- 4. Outreach. I would like a table with public meetings and the numbers attending, and perhaps categorization. While I realize the EJ element rightly focuses on District 1, it is also a way to educate residents across all of Menlo Park. To me, many are unaware of the City's concentration of development in District 1. Getting them informed would be important to later efforts focused on reducing the development revenue stream. More residents need to know about the direct harm development is causing to people.
- 5. Goals, Policies and programs. I believe these need major work. I did not focus on these as I know the Climate Resilient Communities led effort has done so. I have been unable to join their efforts due to my travel schedule. However, I agree with their ideas. I also agree with the input you have received from resident Naomi Goodman.

I would like the city to form a working group composed of staff and representatives from Belle Haven focused community organizations and then work to revise the draft before the next revision goes out for public review.

Lynne Bramlett

650-380-3028



SAN MATEO, SANTA CLARA & SAN BENITO COUNTIES

April 26, 2023

Menlo Park Planning Commission and David Hogan, Sr. Contract Planner Community Development 701 Laurel St. Menlo Park, CA 94025

Via email: dwhogan@menlopark.gov
Cc: city.council@menlopark.gov

Subject: Sierra Club Comments on prohibiting BSL-3 and BSL-4 labs in Menlo Park

Dear Mr. Hogan and Menlo Park Planning Commissioners,

The Sierra Club Loma Prieta Chapter's Sustainable Land Use Committee advocates for land use issues and the Chapter's Bay Alive campaign advocates for the ecological health of San Francisco Bay. We are concerned about the potential safety hazards of life sciences projects situated close to residential areas and to the Bay. The Menlo Park Life Sciences District is of particular concern because it is in an area of moderate to high liquefaction susceptibility¹ and one that could be impacted in the future by sea level rise. We also note its adjacency to residential neighborhoods in East Palo Alto.

We strongly recommend that no Biosafety Level (BSL)-3 labs be permitted in Menlo Park, and that BSL-4 labs also be excluded. We recommend that, if this project is approved, the permit stipulate that the facility not be equipped or permitted for Biosafety Level (BSL)-3 or BSL-4 activities, which pose the greatest risk if there is a release of dangerous, contagious organisms. We understand from comments at the Planning Commission study session on this project that Menlo Park does not currently have any BSL-3 labs. There are currently no BSL-4 labs in California.

Four biosafety levels (BSL), BSL-1 through BSL-4, are defined for all life sciences laboratories, in order of increasing requirements, to prevent harm to humans and the environment through

MTC/ABAG Hazard Map:

https://mtc.maps.arcgis.com/apps/webappviewer/index.html?id=4a6f3f1259df42eab29b35dfcd086fc8

¹CA Dept of Conservation Regulatory Maps, CGS Warehouse, Zones of Required Investigation https://maps.conservation.ca.gov/cgs/informationwarehouse/regulatorymaps/

release of a living organism (e.g., inoculated test animal, infectious agent, infected worker, accidents).² The BSL is determined based on the inherent danger of the organism and the type of research conducted. As the BSL level increases, <u>federally funded</u> laboratories must adhere to increasingly stringent National Institute of Health (NIH) standards for equipment, worker protection, decontamination, waste disposal, release incident reporting, and so forth._Unfortunately, <u>privately funded research and privately owned biotech R&D facilities</u>, such as that proposed for 1125 O'Brien, <u>are not required to adhere to the NIH requirements</u> for BSL levels 1 through 3. BSL-4 labs, which work with highly lethal agents such as Ebola, should never be allowed near residential areas.

Recently, the Sierra Club Loma Prieta Chapter organized a webinar titled <u>Planning for Life Sciences Development for Bay Area Cities</u>.³ The event featured experts from the Boston/Cambridge area, a historic hub for life sciences in the US, and included biosafety experts. <u>An important fact emerged</u>: several cities in the greater Boston/Cambridge metropolitan area have reversed their biosafety policies to no longer allow BSL-3 or BSL-4 labs in their cities, and more are joining their ranks. Some do not even allow BSL-2 labs. Please see a list of cities and links to their ordinances included <u>HERE</u>.

Why have they made these changes? With decades of experience with the industry and the growing awareness of the increasingly lethal agents used in BSL-3 "high-containment" labs, cities are now "walking-back" from allowing the high-risk labs into their communities.⁴

BSL-3 "high-containment" labs involve the higher-risk pathogens that are relatively very difficult to control, as they are usually airborne and very contagious when released. They require complete dependence on mechanical systems that can fail through human error, mechanical failure or disasters⁵. They work better in institutions such as universities that have layers of safety oversight committees to ensure an understanding of risks, transparency, regular reporting and inspections, and biosafety procedures for worker, public and environmental safety.

_

² Activities and projects conducted in biological laboratories are categorized by biosafety level. The four biosafety levels are BSL-1, BSL-2, BSL-3, and BSL-4, with BSL-4 being the highest (maximum) level of containment. There are additional specific rules and designations for animal research (ABSL), agricultural research (BSL-Ag), and other types of research. These other types of labs require their own specific set of rules and regulations, because they are dealing with larger organisms, such as plants, animals, and insects. https://www.phe.gov/s3/BioriskManagement/biosafety/Pages/Biosafety-Levels.aspx

³ "Planning for Life Sciences Development for Bay Area Cities," a Webinar for Municipal Leaders, March 2, 2023

⁴ "The asymmetric threat posed by biological weapons will continue to increase as new tools and techniques are developed ...by the society-wide economic, emotional, and government-destabilizing impacts caused by the COVID-19 pandemic. Indeed, it can be argued that the total cost of this pandemic—including the loss of life and the stress to the economy—could be rivaled only by the deployment of an atomic bomb."

https://www.hstoday.us/subject-matter-areas/counterterrorism/engineered-pathogens-and-unnatural-biological-weapons-the-future-threat-of-synthetic-biology/

⁵ Boston University, June 1, 2016: "A malfunctioning network switch at BU's National Emerging Infectious Diseases Laboratories (NEIDL) resulted in a shutdown of parts of the lab's ventilation monitoring system ...The University has suspended BSL-3 research until the outside engineers' review recommended remedial work to prevent future ventilation system malfunctions."

Menlo Park <u>does not have processes in place</u> to protect residents and the environment from risks at these facilities, nor are there any other local or state regulatory agencies with responsibility for ensuring that private biotech labs do not impact the community.

- There is no mention of biohazards, biosafety, or biosecurity in the Menlo Park Safety Element⁶, in Connect Menlo⁷, or in the zoning ordinance that established the Life Sciences District. The City is completely unprepared for a biohazard release incident.
- San Mateo County Environmental Health staff have reported⁸ that they have no authority or responsibility for biohazard incidents, with the exception of the Coronavirus pandemic. The State hazardous materials databases, which the fire department and emergency responders depend upon, include chemical and radiological hazards but do not include biological hazards. The federal government does not regulate or oversee privately funded biotech labs and the research they do other than licensing companies to work with hazardous organisms.
- The City's Life Sciences zone heavily impacts the East Palo Alto and Menlo Park's Belle Haven neighborhoods, already impacted and vulnerable residential areas and school sites, potentially endangering children and other residents with unknown infectious agents.
- This facility would be located within a few hundred yards of sensitive natural ecosystems
 that affect the Bay itself. Flooding and seismic events are known hazards in this part of the
 Bay Area, therefore ecological impact concerns of BSL-3 labs are a critical issue.

The federal government and the scientific community are expressing increasing concern about the growth of new risky research in privately funded BSL-3 labs and the lack of oversight⁹. Several recent news articles have elaborated on these concerns.¹⁰ ¹¹ Without

⁶ https://menlopark.gov/Government/Departments/Community-Development/Planning-Division/Comprehensive-planning/Housing-Element/2023-2031-Housing-Element-Update/Safety-Element

⁷https://menlopark.gov/Government/Departments/Community-Development/Planning-Division/Comprehensive-planning/ConnectMenlo

⁸ In a meeting with the San Mateo County Office of Environmental Health and the Sierra Club Biosafety working group on January 9, 2023 and including San Mateo County Supervisor Pine and staff on February 2, 2023.

⁹ The National Institutes of Health (NIH) have formed an advisory committee, the <u>National Science</u> <u>Advisory Board for Biosecurity</u> (NSABB). The NSABB has held meetings in 2022 and 2023 about Biosafety, with specific focus on Potential Pandemic Pathogen Care and Oversight (PC3O) and Dual Use Research of Concern (DURC). In a transcript of a NSABB Sept 2022 meeting a board member notes: "We have to deal with the problem of domestic research that's not funded by the US government. That's a big chunk right now, <u>especially out here in the west with Silicon Valley.</u>"

¹⁰ You should be afraid of the next "lab leak", NY Times Nov 23, 2021. " In fact, the most concerning aspect about high containment biolabs is that, considered as a collective, they may only be as safe as the worst lab among them. A breach or a breakdown at one could imperil us all."

¹¹ "Research with exotic viruses risks a deadly outbreak, scientists warn" Washington Post, April 11, 2023.

proper regulation or oversight required by the NIH or other public health agencies, allowing the proliferation of these facilities without appropriate controls presents a significant risk to public safety.

In Summary

- We strongly urge you to reject the establishment of any BSL-3 and BSL-4 labs in Menlo Park.
- 2. With respect to the 1125 O'Brien EIR, which does not address the concerns expressed in this letter, we request that the EIR evaluate the potential impacts on human health and the environment of an accidental release of a spectrum of biological agents that would potentially be allowed <u>based on the BSL levels that Menlo Park decides to allow for the building and that the building infrastructure will be designed to accommodate in the future. For example, if HVAC systems could be designed to include BSL-2 or BSL-3 with its positive air pressure requirements, the EIR should evaluate the consequences of a failure of that system and its impact on nearby residents and ecological receptors.</u>

Please note that, besides biosafety, this letter does not address any of the other issues which should be reviewed regarding this project, such as impacts on the nearby communities of EPA and Belle Haven, including noise (the city's noise standards for labs' HVAC equipment will need setbacks greater than in Menlo Park's current Life Sciences ordinance or sound barrier enclosures for rooftop equipment), lab lighting (requiring shades after hours for neighbors' protection), air quality of lab exhausts, shading by tall HVAC equipment, climate action plan impacts due to requests to allow gas-fired HVAC equipment and exemption from reach codes needed for climate action plan goals, excessive water and energy consumption, and other sustainability and environmental concerns.

Respectfully submitted,

Cc: Menlo Park City Council members

James Eggers, Executive Director, Sierra Club Loma Prieta Chapter Jennifer Chang Hetterly, Campaign Lead, Bay Alive, Sierra Club Loma Prieta

Dave Pine, Chair, Board Of Supervisors, San Mateo County < dpine@smcgov.org>

Ray Mueller, Board of Supervisors District 3, San Mateo County < rmueller@smcgov.org>

Gita Dev, Co-Chair, Sustainable Land Use Committee, Sierra Club Loma Prieta Chapter Gladwyn d'Souza, Chair, Conservation Committee, Sierra Club Loma Prieta Chapter

Len Materman, OneShoreline, San Mateo County < Len@oneshoreline.org >

_

A growing number of scientists are reconsidering the dangers of prospecting for unknown viruses and conducting other high stakes work with pathogens



Menlo Park Fire Protection District

170 Middlefield Road • Menlo Park, CA 94025 • Tel: 650.688.8400 • Fax: 650.323.9129

Website: www.menlofire.org • Email: mpfd@menlofire.org

#12 Chief
Mark Lorenzen

Board of Directors

Chuck Bernstein Gary Bloom Virginia Chang-Kiraly Robert Jones Robert J. Silano

March 30, 2023

Deanna Chow – Assistant Community Development Director

Re: Response to comment for the City of Menlo Park Safety Element: 2022-2023 Update.

Please find the following recommendations for consideration and inclusion to the Safety Element for building future resiliency for the City of Menlo Park.

Pg. 9 SB99 – City of Menlo Park and MPFPD shall identify and prioritize residential development without two evacuation routes and determine applicable solutions.

AB747. Even though we have an adopted LHMP, we recommend determining viability of the evacuation routes with projected population increases, continued road sharing and reducing road width or lanes.

Menlo Park Fire Protection District strongly recommends that the Fire District adopted Primary Response Routes, which are also recognized in the City of Menlo Park Housing/Safety Element be adopted as evacuation routes. These evacuation routes shall then be prioritized to be maximized for traffic flow and not allow restrictions be placed on them. Flexibility can be designed for safe traffic flow and then be optimized easily for evacuations.

Pg 31 – Safety Goal. The safety goal S1 – Assure A Safe Community. This includes community emergency preparedness. Being aware of the risks and potential is key to implementing community preparedness. The City of Menlo Park is immediately adjacent and in an area of influence to a High Severity Wildland Interface Zone. Highway 280 is the physical barrier. We need to recognize that we have a community that is at risk to the WUI and should be identified to be prepared as such. We recommend that the area West of Alameda de las Pulgas be identified as an adjacent area of influence to the WUI and incorporate safety measures to aid in prevention and conflagration in this community.

We strongly recommend a new Policy that would require Class A roofing and non-combustible siding for all new construction. S1.32 states this and should be stronger in identification.

Pg 35 – Fire Safety Policies.

S1.30 – Require adequate access and clearance, to the maximum extent practical, for fire equipment, fire suppression personnel, and evacuation for high occupancy structures in coordination with the MPFPD. Practice has been to be minimum with continued road width reductions, and reducing traffic lanes and increasing traffic calming. Maximum needs to be practiced and encouraged in high density development areas and wildfire areas of influence.

S1.38 Emergency Connectors and Evacuation Routes. Menlo Park is bifurcated by the railroad tracks and does not have any major arteries that connect West/East. Planning for increased mobility across the City, evacuation routes that can accommodate increased traffic flows need to be a priority along with slowing traffic for safety concerns.

The background is clear in identification of fire hazard severity areas and maintaining operation of essential public facilities, designing adequate infrastructure, evacuation routes with capacity and locations. This Safety Element addresses climate change and requires climate adaptation and resiliency strategies.

The MPFPD strongly recommends this identification and recommends stronger building code requirements for areas of influence to WUI, improved evacuation routes, reduction of hazardous trees and improved vegetation planning and management.

Pg 77 survey results show that residents' main concerns are drought and wildfire and smoke respectively. We need to address those concerns proactively within the City of Menlo Park.

Pg 101 – Economic Assets. Climate change may disrupt development through impacts to infrastructure and building. Without upgrades to infrastructure, issues such as strained power grid, rising costs for construction, or worsening roads could become more common due to wildfires, more frequent droughts, and less precipitation. Identify improving adopted and recognized primary response and evacuation routes.

Pg 102. The Menlo Park Fire District facilities are not identified as Vulnerable facilities.

Thank you for your consideration!

Jon Johnston
Division Chief/Fire Marshal

Environmental Justice Goal 1: Address unique and compounded health risks

Policy 1.1: Prioritize programs that address the unique and compounded health risks in Underserved Communities.

Policy 1.2: Reduce climate vulnerability in Underserved Communities.

Policy 1.3: Strengthen efforts to collaborate with residents in Underserved Communities on public improvement projects.

Policy 1.4: Prioritize active transportation (walking, bicycling, wheelchair, etc.) improvements, transit incentives, and neighborhood connectivity in Underserved Communities.

Program 1.A: Prioritize addressing the needs of Underserved Communities in the development of the City's 5-year Capital Improvement Plan.

Program 1.B: Prioritize the needs of those in Underserved Communities when developing Department workplans and budget recommendations. The departments shall coordinate to ensure consistency and reduce duplication of programs and services for the Underserved Communities and streamline efforts where feasible. Workplans should have specific, measurable goals with achievable deadlines.

Program 1.C: Seek grants that will specifically help address issues in Underserved Communities such as safe housing, increased tree coverage, recreational resources, active transportation, environmental concerns, air quality, and other

issues. Apply for at least three of these grants annually, beginning in the year following adoption of this element.

Program 1.D: Ease the permitting process for temporary street closures in Underserved Communities to facilitate farmers' markets, arts and craft fairs, bicycle and pedestrian events, and other public events. Inform residents and organizations in Underserved Communities of the permitting process and how to apply.

Program 1.E: Prioritize infrastructure funding allocated to the City from regional, statewide, and federal entities towards public improvement needs in Underserved Communities and to address climate change.

Program 1.F: In urban forest management planning, focus efforts for planting street trees in Underserved Communities.

Program 1.G: Consider community solutions for addressing concerns related to parking (e.g., idling and noise, parking availability challenges) and explore the creation of Residential Preferential Parking (RPP) programs.

Program 1.H: Ensure that disaster preparedness planning as described in the Safety Element includes multilingual and multimodal outreach in Menlo Park's Underserved Communities.

Program 1.I: An analysis of spending in Underserved Communities versus the city at-large should be prepared every two years and the results presented publicly to City Council by 2025.

Program 1.J: Create an Urban Forest Master Plan for the City of Menlo Park by 2026, which includes goals and milestones for Urban Canopy Expansion with a focus on Underserved Communities. Plant at least 75 trees in









Underserved Communities annually and expand City watering capacity until the UFMP is adopted.

Program 1.K: Within one year of Element approval and for each subsequent year of the planning period, issue a public report measuring progress, outcomes, and implementation of Environmental Justice Element Policies and Programs. Present the progress report publicly to City Council.

Program 1.L: Map tree canopy gaps in underserved areas within one year of element adoption and prioritize urban canopy expansion in communities vulnerable to urban heat effects, utilizing tools such as the Tree Equity Score.

Program 1.M: Within two years of Element adoption, begin renovating and retrofitting candidate public buildings in Underserved communities to serve as Climate Resilience Hubs as outlined by the California Strategic Growth Council. Candidate buildings should be places where the community already regularly gathers, such as libraries, community centers, or the Belle Haven Substation.

Program 1.N: By 2026, create policy for land under the jurisdiction of the Department of Public Works to require preservation of mature trees (defined as any species greater than 11.5" in diameter measured 54" above grade) during infrastructure modifications using solutions to retain them such as bulb-outs, basin expansion, and sidewalk re-routing.

Program 1.0: Immediately following Element adoption, review any ongoing, approved, or pending plans for development and proactively coordinate with developers to help preserve existing trees, immediately replace any that require removal, and explore opportunities to transplant trees and vegetation that has to be removed for development to other

places within Underserved Communities. Consider requiring multiple new trees be planted foreach mature tree removed.

Program 1.P: Support grant applications and projects from CBOs, non-profits, and research institutions that will specifically help address issues in Underserved Communities such as safe housing, increased tree coverage, recreational resources, active transportation, environmental concerns, air quality, and other issues.

Program 1.Q: Build city capacity, by hiring additional staff and dedicating additional resources, within the City Arborist department to implement equitable canopy expansion procedures and promote and maintain healthy and vibrant trees.

Environmental Justice Goal 2: Reduce pollution exposure and eliminate environmental inequities

Policy 2.1: Prioritize pollution reduction, air quality, and water quality programs that reduce inequitable exposure in Underserved Communities.

Policy 2.2: Maximize the positive impacts on environmental quality of Menlo Park's planning efforts.

Policy 2.3: Advance jurisdiction-wide collaboration to continually refine nature-based climate solutions that sequester carbon, restore ecosystems, mitigate flooding, and conserve biodiversity.

Policy 2.4: Implement regenerative land management practices at the city scale. Practice drawdown, reduce emissions, and improve watershed and human health.







Policy 2.5: Integrate urban greening into planned and future city infrastructure projects, including road improvements, parks, and private development, such as bioswales, raingardens, and habitat restoration.

Policy 2.6: Focus urban greening projects in areas lacking tree canopy and other urban greenery to provide health and safety benefits to residents, with a focus on underserved communities.

Program 2.A: Work with the Bay Area Air Quality Management District (BAAQMD) and other agencies to improve quality of local air quality monitors and to minimize exposure to air pollution and other hazards in Underserved Communities.

Program 2.B: Work with any identified significant stationary pollutant generators to minimize the generation of pollution through best available control technologies.

Program 2.C: Work with Caltrans to evaluate potential mitigation measures to reduce noise and air quality impacts from adjacent freeways and highways, particularly those impacting Underserved Communities.

Program 2.D: Review existing standard conditions of approval for discretionary projects and consider potential additions/enhancements that could further mitigate environmental issues that may arise during construction

Program 2.E: Consider amending the Zoning Code to allow neighborhood-serving retail uses within neighborhoods at key nodes to provide opportunities for retail services and microfulfillment within one-quarter mile of all residences. Permit these

neighborhood-serving uses with reduced parking requirements to encourage non-motorized travel to neighborhood retail.

Program 2.F: Within 3 years of Element adoption, work with Caltrans and other agencies to review truck routes and otherwise pursue reductions to diesel emissions in Underserved Communities.

Program 2.G: Implement and periodically update the City's 2030 Climate Action Plan to improve air quality and reduce greenhouse gas emissions.

Program 2.H: Ensure that zoning and other development regulations require adequate buffering between residential and industrial land uses.

Program 2.1: Ensure the sustained engagement and involvement of underserved communities in long term adaptation planning projects related to sea-level rise and coastal flooding. Maintain membership of and partnership with the San Francisquito Creek Joint Powers Authority during their oversight of levee installations and expansions protecting underserved communities.

Program 2.J: Require and incentivize green infrastructure in future developments and when possible, use green infrastructure as a preferred alternative.

Program 2.K: Develop a program to work with public and private landowners to decrease the risk of flooding by advancing watershed management projects that reduce and/or store runoff during rainfall events, including the installation of green infrastructure and Low Impact Development (LID) practices, and improve the condition in the floodplain, for example through floodplain restoration or improvement.









Program 2.L: Restore and enhance parks, natural lands and large open spaces and explore expansion of the City's natural areas preservation system through land transfers and acquisitions of undeveloped/unprotected private and public lands by 2030.

Program 2.M: Adopt a comprehensive and multidepartmental strategy to integrate greening into new city project planning and development.

Program 2.N: Design roadway projects to be attractive and, where possible, to include trees, landscape buffer areas, public art, public space, and other visual enhancements. Emphasize tree planting and landscaping along all streets.

Program 2.0: Establish requirements for major development and redevelopment projects to construct and maintain urban greening projects in the adjacent public right of way.

Program 2.P: Within two years of element adoption, require greening in all new development and redevelopment that supports other community benefits, such as shade for walking and biking routes. Include greening elements as a primary project scoring criteria for bike improvements.

Program 2. Q: Focus green stormwater improvements for areas at risk of flooding with an emphasis on underserved communities.

Program 2.R: Coordinate with responsible parties to prevent sewage discharges near the community during large stormwater events. In the event of occurrence, conduct proactive, extensive, and prolonged community outreach and education to inform underserved communities of protective actions and risks. Report instances of discharge to City Council promptly.

Program 2.S: Within two years of Element adoption convene a Disaster Preparedness and Response commission or working group dedicated to improving coordination between volunteer groups, area CERTs, Menlo Park Fire Protection District, Schools, Faith leaders, City Staff and other first response organizations.

Program 2.T: After element adoption, conduct annual disaster preparedness fairs in Underserved Communities and regularly conduct proactive outreach and engagement to encourage residents to sign up for emergency alert systems.

Program 2.U: Provide material and logistical support to volunteer organizations, NGOs, and CBOs active in times of disaster.

Program 2.V: Within 3 years of Element adoption, update floodplain management regulations to align with the latest State and OneShoreline recommendations and incorporate future conditions brought on by climate change, including future increases in flooding, sea level rise, and groundwater rise.

Program 2.W: Within two years, maximize the Benefits of the National Flood Insurance Program's Community Rating System (CRS) to the greatest extent possible to reduce the costs of flood insurance on Underserved Communities. The City should establish participation in CRS and realize the full extent of the program's benefits, which reduce flood insurance premiums and can help save lives and property when a flood occurs.

Program 2.X: Within one year of element adoption, work with SAMTrans, Meta, and any other large employers who use buses within city jurisdiction to ensure only electric buses are running through communities or create a feasible path to earliest possible implementation. Coordinate with School Districts to support their adoption and use of electric buses.









Program 2.Y: Within 3 years create an illegal dumping hotline or reporting website to streamline responses and amelioration of illegal dumps. Coordinate with Recology to ensure illegal trash dumps are cleared within 72 hours. Conduct proactive outreach to ensure families are aware of free trash pickup days.

Program 2.Z: Ensure efforts by other agencies to ameliorate hazardous, polluted, or toxic sites are incorporating sea-level rise and groundwater rise in their remediation decisions. Report progress on site cleanup annually to City Council and affected communities.

Program 2.AA: Within one year of Element adoption, begin proactive education and outreach about Air Quality and protective actions that can be taken to minimize exposure. Support the distribution of air purifiers or other air cleaning devices within underserved communities and vulnerable residents and include reports on progress every other year.

Program 2.AB: Within two years of Element adoption, install cameras in areas where garbage is regularly dumped. Post signs outlining the consequences of illegal dumping in locations where it regularly occurs.

Program 2.AC: Encourage shared commute programs and alternative methods of travel for city events, meetings, and official business.

Program 2.AD: Consider installing distributed solarpanels and battery storage over city owned parking lots for resiliency and heat reduction.

Program 2.AE: Reduce Minimum Parking Requirements and Set parking Maximums for commercial development.

Program 2.AF: Work with public utilities to identify opportunities to move electrical cables underground to promote resilience during storms.

Explore reclassification of streets in disadvantaged communities to reduce speed limits and limit cut-through traffic and allowed uses.

Program 2.AG: Within three years of Element Adoption, coordinate with Caltrans to install improved vegetative buffers between adjacent freeways and highways to reduce noise and air quality impacts.











Environmental Justice Goal 3: Equitably provide appropriate public facilities to individuals and communities

Policy 3.1: Prioritize public facility programs that provide appropriate public facilities in Underserved Communities.

Policy 3.2: Public facilities shall be accessible to all community members, especially those in Underserved Communities.

Policy 3.3: Support community health programs and best practices that increase access to public health resources for Underserved Communities in collaboration with County health services.

Policy 3.4: Encourage a range of health services in locations that are convenient and accessible to the community.

Policy 3.5: Coordinate with local school districts, transit agencies, and other public agencies to provide adequate public facilities, improvements, and programs in Underserved Communities

Program 3.A: Ensure the City provides equitable public improvements (e.g., siting and funding) to Underserved Communities.

Program 3.B: Consider high-speed internet access as essential infrastructure to be provided in Underserved Communities. This is critical to reduce/eliminate inequities in communication and educational opportunities. Work with internet service providers to support affordable access for low-income households, potentially in partnership with neighboring jurisdictions or state agencies. Conduct community workshops to improve internet literacy and technological skills.

Program 3.C: Work with local stakeholders (such as school districts or companies) to analyze joint use agreements at local schools to

enable recreational fields to be used by the community at appropriate times within one year of Element adoption.

Program 3.D: Consider affordable childcare and after school care (particularly on-site after school care) as community amenities eligible for City funding support in Underserved Communities.

Program 3.E: Provide a park system that provides all residents of all ages, income levels, genders, and lifestyles, with access to parks, community centers, sports fields, trails, libraries, and other amenities.

Program 3.F: Ensure that new public facilities are well designed, energy efficient, maintained, and compatible with adjacent land uses.

Program 3.G: Fully implement the City's Transportation Master Plan in Underserved communities within four years of Element Adoption. Support citywide efforts to create a network of safe, accessible (including ADA accessible where appropriate) and appealing pedestrian and bicycle facilities. Issue a report on progress two years following element adoption.

Program 3.H: Encourage local transit providers to establish and maintain routes and services that provide Underserved Communities with convenient access to health service facilities.

Program 3.I: Continue to pursue strategies including partnerships with other transportation providers to provide a comprehensive system of para-transit service for seniors and people of all abilities and enhance service within the city and to regional public facilities, especially for access to health care and other needs.

Program 3.J: Identify means of support for a city-wide paramedicine program providing health care delivery, pop-up clinics, and home visits, especially to those most vulnerable or underserved, such as seniors and residents of Underserved Communities through partnering with health care services.









Program 3.K: Provide a community health clinic in Belle Haven through partnerships or other agreements with a health care specialist within 5 years of Element Adoption. Work with developers to prioritize the inclusion of a pharmacy in addition to plans to develop a grocery store.

Program 3.L: Offer yoga classes at new community center.

Program 3.M: Offer substantially reduced costs for recreation activities, particularly to residents of underserved communities.

Program 3.N: Explore opportunities to sponsor regular community physical activites, such as walking groups or hiking programs for each age group.

Program 3.0: Provide a community bank or banking services in Belle Haven through partnerships or other agreements with a banking specialist within 8 years of Element Adoption.

Program 3.P: Provide public restroom facilities at all parks within 3 years of Element Adoption.

Program 3.Q: Ensure equitable access to programs at the new community center by ensuring subsidized rates and proactive, multilingual, and multimodal outreach for residents of underserved communities.

Program 3.R: Expand hours for public recreation facilities to at least 9pm Monday through Friday to allow working people to take advantage of the facilities and remain open on weekends.

Program 3.S: Work with relevant departments to install infrastructure allowing for easily disposal of pet and animal waste at parks and along highly trafficked streets.

Program 3.T: Monitor programming at community centers for usage, popularity, and equitable accesss. Update programming and outreach methods to address inequitable access.

Program 3.U: Ensure there is a safe, well-lit, and highly visible path connecting residential areas to the new community center.

Program 3.V: Include murals that reflect the diversity and culture of underserved communities at community centers and throughout the neighborhood. Include community artifacts and testaments to community history in the community center.

Program 3.W: Ensure community programming for all age groups, including older teens and older adults not considered seniors.

Program 3.X: Honor all culturally relevant holiday events at the community center to foster a feeling of belonging among all residents.

Program 3.Y: Work with schools to understand preferred amenities and activities that can be included at community center.









Environmental Justice Goal 4: Promote access to affordable healthy and high-quality foods

Policy 4.1: Prioritize adequate food access to fresh and healthy foods for all residents, particularly those in Underserved Communities.

Program 4.A: Work with grocery stores and online food service delivery and meal providers to provide increased access to high-quality affordable and healthy food. Encourage and support the acceptance of SNAP (Supplemental Nutrition Assistance Program), CalFresh, and any other governmental food assistance program and reduced or waived delivery fees to combat food insecurity.

Program 4.B: Encourage and facilitate the establishment and operation of a farmer's market(s), farm stands, ethnic markets, mobile health food markets, and convenience/corner stores (that sell healthy foods including fresh produce) in Underserved Communities. Within one year, coordinate and implement a recurring physical farmer's market at the Community Center or Library in underserved communities.

Program 4.C: Encourage healthy food options including vegan and vegetarian options at all municipal buildings and at City events where food is made available by the City. Prefer providing food from local small businesses or local farmers.

Program 4.D: Encourage and simplify the process of developing community gardens within or adjacent to neighborhoods and housing development sites. This could include allowing community gardens as an amenity in required open space areas of new multifamily and mixed-use

development projects, identifying properties suitable for community gardens on vacant or undeveloped lots, or other opportunities for community-supported agriculture within the community. Facilitate the creation of one new community garden within three years of Element adoption.

Program 4.E: Facilitate the installation of community gardens at senior centers and senior housing facilities. Facilitate the completion of at least one such installation within three years of Element adoption.

Program 4.F: Inform low-income households and people experiencing homelessness about food assistance programs through multilingual fliers, community events, information at shelters and food banks, as well as other appropriate outreach methods and the Homeless Outreach Team. Connect them with CBOs or non-profits who can help them apply and receive assistance.

Program 4.G: Offer free or subsidized space at Farmer's Markets for local farmers who offer healthy, fresh, and affordable food for Underserved Communities. Conduct widespread outreach and engagement to advertise these markets.

Program 4.G: Create programs that make smaller planter boxes or garden beds accessible for apartment dwellers.









Environmental Justice Goal 5: Provide safe and sanitary homes for all residents

Policy 5.1: Prioritize housing programs that provide safe and sanitary homes in Underserved Communities.

Policy 5.2: Maintain and develop safe and sanitary housing across all locations and affordability ranges.

Policy 5.3: Support housing development distribution throughout the city and not concentrated within Menlo Park's Underserved Communities.

Program 5.A: Identify and resolve, to the extent feasible, any potential toxic soil contamination, particularly in Underserved Communities.

Program 5.B: Support the Low Income Household Water Assistance Program (LIHWAP) administered by the California Department of Community Services and Development with outreach to potentially eligible households.

Program 5.C: As part of an anti-displacement strategy, create a rental inventory to determine renter stability, monitor price fluctuations and evictions in the community, and determine the number of vacant homes by the first quarter of 2025.

Program 5.D: Create or partner with providers to provide a multilingual tenant protection hotline for renters with questions. If such resources already exist, conduct proactive outreach and education to inform the community of available resources. Hold culturally competent, in-language outreach workshops at least three times per year, beginning no later than 2024. Provide an annual update on progress.

Program 5.E: As part of an anti-displacement program and to ensure stable housing, create a right to legal counsel for tenants facing eviction. Conduct community outreach, education, an engagement to ensure renters are aware of this resource. Include progress reports on usage annually.

Program 5.F: Create a Community Land trust or other fiscal vehicle to purchase land to develop for deeply affordable housing.

Program 5.G: Create a program/conduct community outreach to help prospective first-time homeowners navigate the process. Reach out to NGOs/CBOs who conduct this work to facilitate workshops for residents in underserved communities.

Program 5.6: Within two years of Element adoption, conduct a feasibility analysis to determine the potential to expand current rent control laws to apply to single family homes and newer construction. Explore possibilities for exceeding rent control standards established by state law.

Program 5.7: As a condition for City-level incentives for electrification of rental properties, that any upfront investment costs are not passed along to tenants through rent increases, or by other means. This ordinance should go into effect by January 2024, along with other high priority Housing Element anti-displacement programs, as described in Housing Element Program H2.E**Program 5.8**: Explore the creation of a new ordinance to prohibit rent increases for a period of time following a code enforcement against a landlord.

Environmental Justice Goal 6: Encourage physical activity and active transportation









Policy 6.1: Prioritize programs that encourage physical activity in Underserved Communities.

Policy 6.2: Support physically active lifestyles through investment in complete streets and active transportation (walking, bicycling, wheelchair, etc.) and safety in Underserved Communities

Policy 6.3: Prioritize the implementation of traffic and transit improvements in Underserved Communities that reduce the speed of vehicles, limit cut through traffic, and make streets comfortable and accessible places for everyone to use.

Policy 6.4: Integrate green stormwater infrastructure into traffic calming improvements.

Program 6.A: Identify and eliminate, barriers to outdoor physical activity, such as damaged, incomplete, blocked, or littered sidewalks and bike paths, lack of safe street crossings and direct connections, excessive speeding, insufficient lighting, and lack of landscaping and shade trees along streets in Underserved Communities.

Program 6.B: Develop and implement education campaigns to increase the safety and comfort of people waking, bicycling and taking transit. These efforts should include education for people using all modes.

Program 6.C: Within two years of Element adoption, install on lvy Dr., Hamilton Avenue, and at public buildings and parks, adequately bright lighting to encourage walking and safe travel. Subsequently, conduct community outreach to identify other streets and locations with inadequate lighting.

Program 6D: Within two years of Element Adoption, create safe pedestrian street crossings at all Willow Road intersections.

Program 6E: Within one year of Element Adoption, coordinate with CalTrans to change traffic light timing for left turns into the neighborhood when there is no West bound traffic.

Program 6F: Install barriers to excessive speeds and stop signs that flash when car approaches

Program 6G: Within one year of element adoption, begin the process of removing polls, signs, or other impediments in the center of sidewalks and place in street or in the public right of way. Coordinate with relevant agencies and authorities or seek waivers for instances of conflict with state mandates.

Program 6H: Work with RCSD to hire crossing guards.

Program 6I: Install bike lanes on lvy Drive.

Program 6.J: Within a year of Element Adoption, improve the enforcement of speed limits in Underserved communities, particularly around schools during drop-off and pick-up periods.

Program 6.K: When upgrading or installing transportation infrastructure, prioritize the usage of Universal Design principles and design strategies that allow access for all people.

Program 6.M: Prioritize opportunities to expand pedestrian connections within and between neighborhoods.

Environmental Justice Goal 7: Create equitable civic and community engagement

Policy 7.1: Prioritize civic and community engagement programs that enhance the participation and inclusion of Underserved Communities.

Policy 7.2: Keep residents informed about governmental meetings and actions.









Policy 7.3: Treat all members of the community fairly and promote equity and capacity building toward creating a healthy environment and just community.

Policy 7.4: Ensure transparency and accessibility in government and decision making.

Program 7.A: Promote and evaluate capacity-building efforts to educate and involve traditionally underrepresented populations and those in Underserved Communities, in the public decision-making process.

Program 7.B: Partner with community-based organizations that have relationships, trust and cultural competency with target communities to outreach on local initiatives and issues.

Program 7.C: Distribute City information such as numbers to call for enforcement, programs, housing needs, and general City information in Underserved Communities and in appropriate languages.

Program 7.D: Create internal policies to ensure representation from all districts on City boards and commissions within one year of Element adoption.

Program 7.E: Ensure that all City activities are conducted in a fair, predictable, and transparent manner.

Program 7.F: Inform the public on decisions – and seek feedback on decisions – using multiple communication methods, including traditional and online forms of communication.

Program 7.G: Proactively engage the community in planning decisions that affect their health and well-being.

Program 7.H: Evaluate protocols around scheduling of public meetings to allow for a wide range of participation options.

Program 7.I: Initiate outreach efforts as early as possible in the decision-making process before significant resources have been invested.

Program 7.J: Support local media, including alternative media, in publicizing accurate information and the community's opinions about planning efforts in the city.

Program 7.K: Inform the public on City-run and other programs that provide support for household rehabilitation, utility bill expenses, and other costs that put low-income households at risk of displacement.

Program 7.L: Utilize culturally appropriate approaches to public participation and involvement.

Program 7.M: Conduct broad outreach on public hearings that affect the environment in languages used by the community.

Program 7.N: Provide all written notices and other announcements in multiple languages.

Program 7.O: Offer interpretation services at all meetings and workshops on issues affecting the environment.

Program 7.P: Consider offering childcare at key meetings and workshops on environmental issues affecting entire neighborhoods and the city as a whole.

Program 7.Q: Annually evaluate the City's progress in involving the broader community in decisions affecting the environment and quality of life.

Program 7.R: Conduct open meetings on issues affecting land use and the environment.

Program 7.S: Coordinate outreach efforts between City departments to avoid duplication and ensure that all Menlo Park community stakeholders receive notification and information.

Program 7.T: Develop educational workshops for City staff to understand social injustice and housing needs pertaining to equity, diversity, and inclusion.

Program 7.U: Consistently provide training for decision makers, City staff, applicants, and public on social justice issues that affect community members.

Program 7.V: Fund bias and sensitivity training for law enforcement who may interact with historically discriminated groups, particularly people with disabilities and developmental disabilities by 2025. Include an annual progress report.

Program 7.W: Continually evaluate City laws, ordinances, practices that hinder equity.

Program 7.X: Within two years of Element adoption, hire and train two dedicated outreach worker to connect residents in underserved communities with pre-existing city and state resources as well as encourage resident participation in public meetings, events, and decision making.

Program 7.Y: Within two years of Element adoption develop and implement a system to compensate City Councilors and Planning









Commissioners for the time they spend in their positions to make the positions more accessible to residents of Underserved Communities.

Program 7.Z: Twice annually, beginning immediately following Element Adoption, conduct City Council meetings in Underserved Communities. Program 7.AA: When a meeting will have a disproportionate effect on an Underserved Community, look to schedule all public meetings regarding that topic in underserved communities.

Program 7.AB: Within two years, establish policies and practices to fairly compensate residents from underserved communities for their time and expertise in service of city projects.

Program 7.AC: Conduct annual evaluations of outreach methods to ensure equitable engagement in public processes from residents of underserved communities. Adjust outreach strategies to reflect best practices and results.

Program 7.AD: Consider the creation of a Para-Transit services like shuttles to help residents attend public functions.









ATTACHMENT Q

	Sample Refinement Framework Matrix											
Goal #	Program #	Sample Program Text	Program Topics	Sample Program #	Lead City Department or Division	Supporting City Deparment or Division and other resources	Funding Source	Urgency	Effort/Cost	Impact	Program Score	Staff Recommendation
Goal # the program will fall under in the Revised Public Review Draft EJ Element	Review		Topic(s) that the program can be categorized by (e.g., healthy food access, climate change, transportation)	Program # in the CRC-generated document that collected community suggestions and was published for June 20, 2023 Study Session (Staff Report Attachment Q)	City department/division with primary lead responsibility	Supporting City department/division or other resources such as community- based organizations	Potential primary funding source	Level of urgency or need for the action (especially including community input about needs) Rating of 1-3 with 3 being the highest urgency	necessary to implement the action) Rating of 1-3 with 3 being the highest effort/cost	impact or value of the action to the community (which can be qualitative)	+ Impact rating A higher score generally - but not always -	Staff recommendation for program text and prioritization based on refinement of community feedback and program scoring
4	В	Inform low-income households and people experiencing homelessness about food assistance programs through multilingual fliers, community events, information at shelters and food banks, as well as other appropriate outreach methods and the Homeless Outreach Team. Connect them with CBOs or non-profits who can help them apply and receive assistance.	Healthy Food Access; Public- Private Partnerships	4.F	Housing Division	Outreach Partners, Homeless Outreach Team, Non-Profit Organizations	General Fund, Outside Grants	3	1	1	5	Collaborate with community-based organizations and/or nonprofits to inform low-income households and people experiencing homelessness about food assistance programs Begin outreach by mid-2024.

Oficina del administrador de la ciudad



AGENDA DE REUNIÓN ESPECIAL

Fecha: 20/06/23 Hora: 5:00 p.m.

Ubicación: Zoom.us/join – ID# 890 3919 2702

Salón del Ayuntamiento

751 Laurel St., Menlo Park, CA 94025

Biblioteca de Belle Haven

413 Ivy Dr., Menlo Park, CA 94025

AVISO DE PUBLICACIÓN DEL INFORME

El Informe del Personal No. 23-142-CC Recibir una visión general y proporcionar comentarios sobre el documento preliminar de los Elementos de Justicia Ambiental y Seguridad del Plan General, y proporcionar indicaciones/confirmación para los próximos pasos. Estará disponible el 20 de junio de 2023.

Los miembros del público pueden ver las agendas electrónicas y los informes del personal accediendo al sitio web de la Ciudad en menlopark.gov/agendas y puede recibir notificaciones de publicaciones en la agenda suscribiéndose en menlopark.gov/subscribe. Las agendas e informes también se pueden obtener poniéndose en contacto con el Oficina del Secretario Municipal a 650-330-6620. (Publicado el 16/6/2023.)

AGENDA ITEM F-1 Desarrollo comunitario



INFORME DEL PERSONAL

Consejo Municipal

Fecha de la reunión: 20/06/2023 Número de informe del personal: 23-142-CC

Sesión de estudio: Recibir una visión general y proporcionar

comentarios sobre el borrador del Plan General de Justicia Ambiental y Elementos de Seguridad y proporcionar dirección/confirmación para los

próximos pasos.

Recomendación

El personal recomienda que el Consejo Municipal y la Comisión de Planificación reciban una visión general y proporcionen comentarios sobre el borrador del Plan General de la Ciudad sobre Justicia Ambiental y Elementos de Seguridad y proporcionen dirección/confirmación para los próximos pasos.

Cuestiones políticas

La ciudad se compromete a promover la equidad y abordar los posibles riesgos para la salud ambiental en Menlo Park. Esto está en línea con el Proyecto de Ley del Senado 1000 (2016) que requiere la adopción o revisión de un Elemento de Justicia Ambiental (o metas, políticas y programas de justicia ambiental en otros elementos) tras la adopción o revisión de dos o más elementos del Plan General. La Ciudad está desarrollando su primer Elemento de Justicia Ambiental y actualizando simultáneamente el Elemento de Seguridad para cumplir con el Proyecto de Ley del Senado 379 (2015) y los temas requeridos por el Estado, como la adaptación al cambio climático y la resiliencia, y una mayor atención a los incendios forestales y las rutas de evacuación. La Ciudad adoptó un Elemento de Vivienda para el período de planificación de 2023 a 2031 (6º Ciclo) el 31 de enero y actualmente está abordando los comentarios del Departamento de Vivienda y Desarrollo Comunitario de California (HCD) recibidos el 7 de abril. Se prevé que el Consejo Municipal debata las modificaciones propuestas al Elemento de Vivienda en su reunión del 27 de junio.

Antecedentes

El Elemento de Vivienda para el período de planificación de 2023 a 2031, la preparación del Elemento de Justicia Ambiental y la actualización del Elemento de Seguridad, conocidos colectivamente como el proyecto de Actualización del Elemento de Vivienda, es una prioridad del Concejo Municipal. A partir de 2021, el proyecto ha sido un esfuerzo de varios años dirigido en combinación por el personal y un equipo de consultores gestionados por el Grupo-M (véase el Anexo A para la página web del proyecto). Al inicio del proyecto, el Consejo Municipal identificó tres objetivos principales: comunidad equilibrada, asequibilidad y justicia social. La ciudad también se comprometió a desarrollar el primer Elemento de Justicia Medioambiental de Menlo Park para promover la equidad y proteger la salud humana.

El 12 de diciembre de 2022, la Ciudad publicó el borrador de los Elementos de Justicia Ambiental y Seguridad, después de los esfuerzos de divulgación y participación discutidos más adelante en este informe. Los borradores de los Elementos de Justicia Ambiental y Seguridad se proporcionan como Anexos

B y C, respectivamente. Junto con la publicación de los elementos preliminares, se preparó un resumen ejecutivo en inglés y español (Anexo D).

El 31 de enero, el Consejo Municipal aprobó el Elemento Vivienda 2023 a 2031 (Anexo E) y certificó el subsiguiente informe de impacto ambiental (SEIR), que abarca el proyecto de actualización del Elemento Vivienda.

El 9 y 10 de febrero, dos reuniones de la comunidad, una en inglés y otra en español, se celebraron en la Biblioteca Belle Haven Branch. Estas reuniones proporcionaron una visión general de la Justicia Ambiental y Seguridad Elementos; revisado los resultados de la comunidad de entrada hasta la fecha; revisado y discutido objetivos, políticas y programas, y proporcionó un foro para compartir y recibir comentarios sobre el proyecto de Elementos. Cerca de 100 personas en total asistieron a las reuniones. Las diapositivas y el video de las presentaciones de las reuniones en inglés y español, así como los paquetes de información distribuidos, se adjuntan como Anexos F a K.

Visión general del elemento de justicia ambiental

El propósito del Elemento de Justicia Ambiental (comúnmente abreviado como Elemento EJ) es identificar y abordar los riesgos para la salud pública y las preocupaciones de justicia ambiental, así como fomentar el bienestar de los residentes de Menlo Park que viven en comunidades desatendidas o desfavorecidas, que se discuten a continuación. El elemento se centra en el trato justo y la participación significativa de personas de todas las razas, culturas, ingresos y orígenes nacionales con respecto al desarrollo, la adopción, la aplicación y el cumplimiento de las leyes, normativas y políticas medioambientales.

El propósito y el enfoque del Elemento EJ se alinean con el contexto normativo para los Elementos EJ establecido por la ley estatal. Además, hay un concepto conocido como los "determinantes sociales de la salud" que impulsa los objetivos, políticas y programas del Elemento EJ y refleja lo que la Ciudad y la comunidad buscan priorizar para la justicia ambiental. A continuación se resume el contexto normativo de los Elementos de Justicia Ambiental y los determinantes sociales de la salud. Para más detalles, consulte la sección Introducción del borrador del Elemento Justicia Ambiental.

Contexto normativo

Existen varias leyes estatales que guían el desarrollo del Elemento EJ, que se describen a continuación.

- Proyecto de ley del Senado 1000 (SB 1000) 2016
 - Los gobiernos locales deben analizar si en sus jurisdicciones existen o no "comunidades desfavorecidas" -término definido por el Estado de California- o "comunidades subatendidas" término preferido por Menlo Park- y, en caso afirmativo, el organismo debe elaborar un Elemento de Justicia Ambiental.
 - A lo largo del Elemento de Justicia Ambiental, se utiliza el término "Comunidades Desatendidas" y se entiende que es el mismo que el término definido por el Estado "Comunidades Desfavorecidas", que sólo se utiliza cuando se cita o se hace referencia a la legislación estatal.
 - Los objetivos, políticas y programas del Elemento EJ deben abordar siete áreas temáticas, tal y como se muestra en la Tabla 1 a continuación.

Tabla 1: Áreas temáticas del elemento EJ					
Área temática Descripe					
Dar prioridad a las necesidades de las comunidades desatendidas	El Elemento EJ es un documento que pretende reducir o eliminar las disparidades y desigualdades locales existentes abordando y mejorando los determinantes sociales de la salud en los barrios de las comunidades desatendidas.				
Reducir la exposición a la contaminación	La exposición a la contaminación ocurre a diario en casi todas la comunidades y puede causar o empeorar los resultados negativo para la salud. Menlo Park se esfuerza por conseguir un entorno físic que favorezca la buena salud y la calidad de vida de todos				
Mejorar el acceso a las instalaciones públicas	Un acceso de calidad a las instalaciones públicas y a las oportunidades recreativas tiene beneficios para la salud y fomenta conexiones más fuertes entre los miembros de la comunidad y su gobierno local.				
Promover el acceso a los alimentos	Tener un buen acceso a los alimentos significa que éstos sean asequibles, nutritivos y estén a una distancia accesible de casa.				
Promover viviendas seguras e higiénicas	Una vivienda estable, en buen estado y adecuada a diferentes estilos de vida es esencial para el bienestar individual y comunitario.				
Promover la actividad física	Un estilo de vida físicamente activo tiene beneficios para la salud.				
Promover el compromiso cívico	Crear transparencia y aumentar la participación pública en los procesos de planificación y toma de decisiones de los gobiernos locales fomenta políticas y resultados más equilibrados, y promueve la concienciación de todos los miembros de la comunidad.				

- Proyecto de ley de la Asamblea 1553 (AB 1553) 2001
 - La Oficina de Planificación e Investigación del Gobernador (OPR) es la agencia coordinadora de los esfuerzos de justicia ambiental y define la justicia ambiental como "el trato justo de las personas de todas las razas, culturas e ingresos con respecto al desarrollo, adopción, aplicación y cumplimiento de las leyes, reglamentos y políticas ambientales. "El Elemento EJ de Menlo Park sigue las directrices de la OPR para el desarrollo del Elemento EJ.
- Sección 39711 del Código de Salud y Seguridad
 - El Código de California define las comunidades desfavorecidas y otorga a la Agencia de Protección Ambiental de California (EPA) la responsabilidad de identificar dichas comunidades para las oportunidades de inversión.
 El Elemento EJ de Menlo Park utiliza la definición del Código de California para las comunidades desfavorecidas y emplea las herramientas de análisis de la EPA, junto con las aportaciones del público.¹

Factores de injusticia medioambiental y determinantes sociales de la salud

Todos los aspectos de la vida de las personas tienen implicaciones para su salud. Más allá del acceso y la calidad de la atención de salud, las características de los vecindarios donde la gente vive, trabaja, juega, aprende y reza influyen de distintas maneras en sus comportamientos, experiencias y salud física. La salud

_

¹ El artículo 39711(a) del Código de Salud y Seguridad establece, en parte, que las "comunidades desfavorecidas" se identificarán en función de criterios geográficos, socioeconómicos, de salud pública y de riesgos medioambientales, y podrán incluir, entre otros, los siguientes: (1) Zonas desproporcionadamente afectadas por la contaminación medioambiental y otros peligros que puedan provocar efectos negativos en la salud pública, exposición o degradación medioambiental. (2) Zonas con concentraciones de personas de bajos ingresos, alto desempleo, bajos niveles de propiedad de la vivienda, alta carga de alquileres, poblaciones vulnerables o bajos niveles educativos.

está fuertemente influida por factores de una comunidad que el sistema de salud no suele tener en cuenta. Estos factores comunitarios y basados en la ubicación constituyen los "determinantes sociales de la salud" (consulte la Figura EJ-1 en la página EJ-10 dentro del borrador del Elemento EJ, Anexo B, para ver un gráfico ilustrativo). Algunas personas viven en barrios relativamente sanos con características que, en su mayoría, favorecen una vida sana, como paisajes que promueven estilos de vida activos, acceso a atención médica, viviendas limpias y disponibilidad de alimentos nutritivos. Por otro lado, los vecindarios relativamente menos sanos presentan una combinación de condiciones físicas, sociales y económicas que pueden crear importantes barreras para la salud, como viviendas insalubres, escaso acceso a alimentos sanos, espacios públicos inadecuados o mal mantenidos, calles inseguras, escuelas con escasos recursos y pobreza concentrada. Esta compleja red de determinantes sociales de la salud apunta a un resultado común: las personas más pobres y racializadas suelen vivir menos tiempo, con peor salud y en peores condiciones que las personas más acomodadas y no racializadas. El Elemento EJ es un documento que pretende reducir o eliminar las disparidades y desigualdades locales existentes abordando y mejorando los determinantes sociales de la salud en los barrios de las comunidades desatendidas.

Identificación de comunidades desatendidas

Comunidades desfavorecidas, un término definido, son zonas de toda California que sufren una combinación de cargas económicas, sanitarias y medioambientales. Estas cargas incluyen la pobreza, la contaminación y los indicadores sociales y sanitarios de riesgo y estrés. A lo largo del Elemento EJ, se utiliza el término "comunidades desatendidas" y se entiende que es el mismo que el término definido por el Estado "comunidades desfavorecidas", que sólo se utiliza cuando se cita o se hace referencia a la legislación estatal. De acuerdo con las directrices sobre el elemento EJ de la OPR, que recomiendan un "análisis de selección exhaustivo" y la incorporación de la divulgación comunitaria, el equipo del proyecto evaluó toda la ciudad e identificó dos comunidades desatendidas, Belle Haven y Bayfront, en general la parte de Menlo Park situada al norte de la US-101 y dentro del Distrito 1 del Consejo Municipal. Belle Haven y Bayfront sufren una combinación de cargas económicas, sanitarias y medioambientales; son desproporcionadamente más hispanos y negros que el resto de la ciudad; y están formados por hogares que históricamente han estado infrarrepresentados en el proceso de planificación (y en los procesos cívicos en general) en Menlo Park². Para obtener más información, consulte la sección sobre el entorno existente y el apéndice EJ-A, Perfiles vecinales de las consideraciones de justicia ambiental, dentro del borrador del Elemento EJ (anexo B).

Proyecto de estructura, objetivos, políticas y programas del elemento Justicia Medioambiental El Elemento de Justicia Ambiental es un elemento totalmente nuevo para el Plan General de Menlo Park y está organizado en las siguientes secciones:

- Entorno existente: Esta sección identifica los vecindarios de Menlo Park que tienen concentraciones de pobreza y contaminación que conducen a tasas desproporcionadamente altas de malos resultados de salud. Estos vecindarios se designan como "Comunidades desatendidas" en el documento.
- Alcance de la justicia ambiental: Esta sección proporciona una visión general de los principales resultados de la participación de la comunidad realizada a lo largo del desarrollo del elemento, así como una discusión de la metodología de participación.
- Objetivos, políticas y programas: Esta sección incluye las medidas que tomará la ciudad para dar prioridad a las comunidades desatendidas y abordar las injusticias medioambientales identificadas a través del análisis de las condiciones existentes y la participación de la comunidad.
- Apéndices: Los apéndices incluyen documentos de apoyo que ofrecen más detalles sobre la

² Las comunidades de color viven desproporcionadamente en áreas de recursos bajos y moderados. En Menlo Park, la población hispana/latina constituye más de la mitad de la población que vive en zonas de recursos bajos o moderados, pero solo representa el siete por ciento de la población que vive en zonas de recursos altos (ABAG/MTC Housing Needs Data Report, abril de 2021).

metodología o informes adicionales elaborados como parte del desarrollo del elemento.

El borrador del Elemento EJ tiene siete objetivos generales y políticas y programas asociados que apoyan los objetivos, similares a otros elementos del Plan General. A continuación se describen las metas, políticas y programas que componen el Elemento EJ.

- Metas: Acciones generales que Menlo Park llevará a cabo para trabajar por la justicia medioambiental.
- Políticas: Principios orientativos para la toma de decisiones que Menlo Park adopta para alcanzar sus metas.
- Programas: Medidas concretas que Menlo Park adoptará para promover las políticas y metas.

Las metas del Elemento EJ enumerados a continuación se ajustan a los requisitos legales y crean un marco dentro del cual se están desarrollando políticas y programas específicos para Menlo Park.

- Meta 1 del Elemento EJ: Abordar los riesgos sanitarios únicos y agravados
- Meta 2 del Elemento EJ: Reducir la exposición a la contaminación y eliminar las desigualdades medioambientales
- Meta 3 del Elemento EJ: Proporcionar equitativamente instalaciones públicas apropiadas a individuos y comunidades.
- Meta 4 del Elemento EJ: Promover el acceso a alimentos asequibles, saludables y de alta calidad
- Meta 5 del Elemento EJ: Proporcionar viviendas seguras e higiénicas a todos los residentes.
- Meta 6 del Elemento EJ: Fomentar la actividad física y el transporte activo
- Meta 7 del Elemento EJ: Crear un compromiso cívico y comunitario equitativo

Debido a que este es el primer esfuerzo de la Ciudad para desarrollar un Elemento EJ, se reconoce que este nuevo documento de planificación a largo plazo es un punto de partida para evaluar y hacer las cosas de manera diferente, con mayor conciencia, enfoque, intención y acción hacia la justicia ambiental. La intención del Elemento EJ es dar prioridad a las acciones que produzcan las mayores mejoras sanitarias y las mayores reducciones de las desigualdades sanitarias en las Comunidades Subatendidas de Menlo Park. El logro de estas metas también requerirá esfuerzos futuros que se basen en los éxitos y desafíos experimentados durante la implementación de las políticas y programas de este Elemento EJ. Para garantizar que la ciudad pueda responder a estos éxitos y desafíos, así como abordar las necesidades e intereses cambiantes de las comunidades marginadas de Menlo Park, el documento se concibe como un elemento vivo e iterativo del Plan General. Para ello, el Elemento EJ establecerá un plan de implementación y seguimiento. Este plan incluirá orientaciones tales como los departamentos responsables de la aplicación, los socios potenciales y las fuentes de financiación previstas; acciones para realizar un seguimiento de los avances hacia las metas e informar públicamente de dichos avances con regularidad; y procesos para revisar el elemento según sea necesario para reforzar los éxitos y abordar los retos a lo largo del tiempo.

Descripción del elemento de seguridad

El propósito del Elemento de Seguridad es identificar y evaluar los riesgos en la comunidad y proporcionar estrategias de alto nivel para mitigar los riesgos y garantizar el bienestar de la comunidad, los servicios de la ciudad y la infraestructura. El Elemento de Seguridad se adoptó el 21 de mayo de 2013 y, desde entonces, la ley estatal exige que los elementos de seguridad incluyan la adaptación al cambio climático y la resiliencia, así como una mayor atención a los incendios forestales y las rutas de evacuación. Según el alcance y el presupuesto aprobados, la actualización del Elemento de Seguridad se centra intencionadamente en estos temas en respuesta a la ley estatal. La Ciudad tiene un documento combinado de Espacio Abierto y Conservación, Ruido y Elementos de Seguridad. El trabajo de actualización se centra en el Elemento de Seguridad; los Elementos de Espacios Abiertos y Conservación y de Ruido no se modifican.

Contexto normativo

Un Elemento de Seguridad debe identificar los riesgos irrazonables y proporcionar políticas para la protección de la comunidad frente a tales riesgos (Código del Gobierno § 65302(g)(1)). Los riesgos tradicionales son la inestabilidad de laderas, los riesgos sísmicos, las inundaciones y los incendios. Desde que se adoptó el anterior Elemento de Seguridad, se han producido varias actualizaciones normativas, que se enumeran y resumen a continuación.

- Proyecto de ley 1241 del Senado (SB 1241) 2012
 - En lo que respecta específicamente a los riesgos de incendios forestales, las jurisdicciones en un Área de Responsabilidad Estatal (SRA) o las jurisdicciones con Zonas de Muy Alta Gravedad de Riesgo de Incendios (VHFHSZ), están obligadas a revisar su Elemento de Seguridad para incluir información sobre los peligros y riesgos de incendios forestales, así como las metas, políticas, metas y medidas de aplicación para la protección de la comunidad contra el riesgo irrazonable de incendios.
 - Menlo Park no cae en un SRA o VHFHSZ. SB 1241 no se aplica al elemento de seguridad de Menlo Park.
- Proyecto de ley 379 del Senado (SB 379) 2015
 - Las jurisdicciones deben completar una evaluación de la vulnerabilidad; desarrollar metas, políticas y
 objetivos de adaptación y resiliencia; y desarrollar un conjunto de medidas de aplicación viables que
 aborden la adaptación al cambio climático y la resiliencia.
- Proyecto de ley del Senado 1035 (SB 1035) 2018
 - Las jurisdicciones deben revisar y actualizar el Elemento de Seguridad, según sea necesario, en cada revisión del Elemento de Vivienda o del Plan Local de Mitigación de Peligros (LHMP), pero no menos de una vez cada ocho años.
- Proyecto de ley 99 del Senado (SB 99) 2019
 - Identificar las urbanizaciones sin al menos dos vías de evacuación de emergencia.
- Otro contexto normativo: La Ley de la Asamblea 747 (2019) requiere que las jurisdicciones locales que no hayan adoptado un LHMP antes del 1 de enero de 2022 identifiquen las rutas de evacuación y su capacidad, seguridad y viabilidad bajo una serie de escenarios de emergencia en el Elemento de Seguridad. La Ley de la Asamblea 1409 (2021) añadió el requisito de identificar también los lugares de evacuación. Menlo Park es parte del LHMP Multijurisdiccional del Condado de San Mateo adoptado en 2021, antes del 1 de enero de 2022. Por lo tanto, la información requerida por AB 747 y AB 1409 no se aplica a la actualización actual del Elemento de Seguridad. Sin embargo, este análisis se requerirá en la próxima revisión del LHMP, que se actualiza al menos cada cinco años.

El Elemento de Seguridad está respaldado por el LHMP Multijurisdiccional 2021 del Condado de San Mateo, el Plan de Acción Climática (PAC) 2030 de la Ciudad de Menlo Park y el Plan de Operaciones de Emergencia (EOP) 2015 del Condado de San Mateo. La información para los documentos antes mencionados se proporciona en los Anexos L a N.

Proyecto de metas, políticas y programas del Elemento de Seguridad

La actualización del Elemento de Seguridad incluye políticas y programas nuevos y modificados bajo el actual Objetivo S1 del Elemento de Seguridad: Garantizar una Comunidad Segura.³ Las políticas del Elemento de Seguridad cubren las áreas temáticas enumeradas a continuación y los programas de

³ El Elemento de Seguridad organiza todas las políticas y programas bajo una meta global: Meta S1 - Garantizar una Comunidad Segura: Reducir al mínimo los riesgos para la vida y los daños al medio ambiente y a la propiedad derivados de peligros naturales y causados por el hombre, y garantizar la preparación de la comunidad para emergencias y un alto nivel de servicios e instalaciones de seguridad pública.

aplicación específicos están asociados a estos temas. La siguiente lista destaca las nuevas políticas y programas, pero el documento también incluye otras políticas y programas modificados y actualizados.

- Seguridad general
 - Nueva política: financiación de la mitigación y la recuperación tras una catástrofe
- Seguridad geológica y sísmica
- Materiales peligrosos
- Control de inundaciones, tsunamis y seguridad de las presas
- Seguridad contra incendios
- Seguridad pública y respuesta a emergencias
 - Nueva política: Salud pública; adaptación al calor
 - Nuevos programas: Divulgación entre las personas mayores; comunicación pública; respiro público ante el calor; minimización de la isla de calor; preparación ante emergencias para poblaciones vulnerables.

Las revisiones del Elemento de Seguridad también incluyen información actualizada sobre residuos peligrosos y lugares de limpieza. De acuerdo con SB 379, el Elemento de Seguridad se basa en el LHMP 2021 para proporcionar una evaluación de la vulnerabilidad; desarrollar metas, políticas y objetivos de adaptación y resiliencia; y desarrollar un conjunto de medidas de implementación factibles que aborden la adaptación y resiliencia al cambio climático. De acuerdo con SB 99, el Elemento de Seguridad incluye nuevos mapas que identifican los desarrollos residenciales sin al menos dos rutas de evacuación de emergencia.

Relaciones con la comunidad y compromiso

A lo largo del proyecto de actualización del Elemento Vivienda, la divulgación y el compromiso de la comunidad han sido un componente significativo e influyente del trabajo para desarrollar los Elementos Justicia Ambiental y Seguridad. La ciudad está comprometida con un proceso de planificación inclusivo y equitativo. Un proceso de planificación inclusivo y equitativo permite a los miembros de la comunidad, especialmente a los residentes de comunidades marginadas, dar su opinión y contribuir al desarrollo de estos documentos de planificación a largo plazo. En marzo de 2022, el Consejo de la Ciudad aprobó una enmienda al acuerdo de servicios profesionales para incluir la adición de Climate Resilient Communities (CRC) y ChangeLab Solutions al equipo del proyecto para ampliar el alcance comunitario y la experiencia adicional en la preparación de los Elementos EJ y de Seguridad. La ciudad de Menlo Park llevó a cabo actividades de divulgación y participación de la comunidad por su cuenta y en estrecha colaboración con CRC, una organización intencionadamente centrada y especializada en actividades de divulgación y participación de las comunidades desfavorecidas. La divulgación ha incluido reuniones comunitarias, popups, servicios de traducción/interpretación inglés-español, reuniones monolingües en inglés o español, sondeos puerta a puerta, encuestas y mucho más. Siempre que ha sido posible, las actividades de divulgación se han llevado a cabo con la intención de "conocer a la gente donde está" para aumentar la participación, el compromiso y establecer relaciones con la comunidad. La siguiente lista destaca la divulgación comunitaria y las fechas de publicación de documentos clave para los elementos de justicia ambiental y seguridad completados hasta la fecha.

- De marzo a junio de 2021: Eventos de divulgación del Plan LHMP en todo el condado (12), incluido un grupo de enfoque sobre sostenibilidad y resiliencia con traducción al español, y otro centrado en East Palo Alto, Belle Haven y North Fair Oaks; dos talleres públicos virtuales que cubren la evaluación de riesgos y una revisión del borrador del plan; y reuniones públicas en todo el condado, que llegaron a más de 600 personas combinadas.
- Junio de 2021: Evento comunitario del CRC para el LHMP del Condado
- Julio de 2021: seminario web de presentación del proyecto de actualización del elemento vivienda

- Agosto de 2021: Encuesta sobre el proyecto de actualización del elemento vivienda
- Agosto de 2021: Reunión virtual de la comunidad: Equidad en la vivienda, seguridad y justicia medioambiental
- Agosto de 2021: Eventos emergentes: mercado de agricultores del centro (2), centro comercial Belle Haven, Mi Tierra Linda
- Abril de 2022: se publican los perfiles vecinales de las consideraciones de Justicia Medioambiental
- Abril 2022: Reunión comunitaria híbrida: Introducción a la justicia medioambiental y la seguridad
- Mayo de 2022: reuniones de divulgación dirigidas por el CRC en Belle Haven (3)
- De mayo a julio de 2022: encuesta sobre justicia medioambiental y seguridad
- Diciembre de 2022: se publica el borrador de los elementos de justicia ambiental y seguridad
- Febrero de 2023: Reuniones comunitarias: Justicia medioambiental y elementos de seguridad (2)

Análisis

Esquema de las sesiones de estudio

Para complementar y aprovechar las actividades de divulgación y participación comunitaria realizadas, se proponen dos sesiones de estudio centradas en los elementos de justicia ambiental y seguridad. Las sesiones de estudio se describen a continuación.

- Primera sesión de estudio (20 de junio)
 - El propósito de la primera sesión de estudio es presentar una visión general de los Elementos de Justicia Ambiental y Seguridad; el contexto normativo que guía los elementos; la divulgación y el compromiso de la comunidad completados hasta el momento; y los temas de retroalimentación recibidos. El equipo del proyecto presentará un marco de perfeccionamiento recomendado para transformar los comentarios de la comunidad recibidos sobre los borradores de revisión pública en acciones a través de un borrador revisado de cada elemento. El equipo del proyecto solicita la orientación/confirmación del Consejo Municipal y de la Comisión de Planificación en relación con el marco de perfeccionamiento recomendado y los próximos pasos. Los elementos se revisarán durante el verano y se someterán a la consideración de la Comisión de Planificación y el Consejo Municipal en otoño de 2023.
- Segunda sesión de estudio (otoño de 2023)
 - El propósito de la segunda sesión de estudio es presentar el borrador revisado de los elementos, que incorporaría los comentarios de la comunidad, incluidas las políticas y programas recomendados y el establecimiento de prioridades. El equipo del proyecto busca la orientación/confirmación del Consejo Municipal y de la Comisión de Planificación de que los elementos revisados reflejan los comentarios de la comunidad y del Consejo Municipal y la Comisión. Tras la segunda sesión de estudio, se introducirán en los elementos las mejoras necesarias. A continuación, la Comisión de Urbanismo recomendaría al Consejo Municipal la adopción de los elementos, y el Consejo Municipal sería el órgano final de revisión/aprobación.

Desde la publicación del borrador de los Elementos de Justicia Ambiental y Seguridad en diciembre de 2022, varias personas han presentado comentarios por escrito a la Ciudad con respecto a los elementos del borrador y los comentarios se proporcionan como Anexo O. Estos comentarios por escrito se suman a los comentarios recogidos en los esfuerzos de divulgación anteriores y también a través de la red de CRC de socios y líderes comunitarios comprometidos, incluyendo el Equipo Comunitario de Cambio Climático de Belle Haven (CCCT). CRC facilita tres CCCT en las comunidades de East Palo Alto, North Fair Oaks y Belle Haven. Estos grupos comunitarios intersectoriales están formados por residentes, líderes religiosos, organizadores sin ánimo de lucro y representantes juveniles centrados en abordar proyectos de resistencia

climática y necesidades de programación a nivel de barrio. El CCCT de Belle Haven ha participado en la preparación de los elementos de justicia ambiental y seguridad.

Para complementar la retroalimentación proporcionada en las reuniones comunitarias más recientes de febrero 2023, CRC preparó un documento con una colección de revisiones sugeridas por la comunidad al borrador de políticas y programas del Elemento EJ que refleja lo que CRC ha escuchado a través de la divulgación hasta el momento (Anexo P). Este documento de trabajo se basa en las políticas y programas presentados en el borrador del Elemento EJ, se ha complementado con muchas políticas y programas sugeridos por la comunidad y revisiones de texto, y recoge toda la información que el equipo del proyecto ha recibido a lo largo del proceso en diversas formas. Este extenso documento se creó con la intención de perfeccionarlo y priorizarlo posteriormente, y el marco de perfeccionamiento recomendado se trata más adelante en este informe.

Temas de las reacciones al elemento de justicia ambiental

La siguiente lista destaca los temas de los comentarios públicos recibidos sobre el borrador del Elemento EJ, organizados por las siete metas del Elemento EJ. El equipo del proyecto ha preparado estos temas para resumir y reflejar la gran cantidad de comentarios individuales recibidos hasta la primera sesión de estudio, incluidas las opiniones expresadas en las reuniones comunitarias de febrero de 2023, en las que se animó a los participantes a compartir sus ideas y sugerencias, organizadas generalmente por metas del Elemento Justicia Ambiental. Algunos temas pueden estar relacionados con más de una meta, pero en general se presentan bajo la meta en el que la mayoría de los participantes expresaron su opinión. Con ello se pretende ofrecer una visión de cuáles son las prioridades para cada meta, lo que se ajusta a los requisitos legales.

Meta 1: Abordar los riesgos sanitarios únicos y agravados

- El asma y otros problemas respiratorios son preocupaciones comunitarias que aumentan con el incremento de la construcción.
- Los problemas de salud relacionados con el calor pueden paliarse con un mayor acceso a espacios públicos con aire acondicionado, especialmente durante las olas de calor.
- El peligro para los peatones, sobre todo los niños, puede reducirse al mínimo con más guardias de paso escolar.

Meta 2: Reducir la exposición a la contaminación y eliminar las desigualdades medioambientales

- El rápido desarrollo de nuevos edificios en las zonas de Belle Haven y Bayfront y sus alrededores ha suscitado gran preocupación por la contaminación y la congestión del tráfico.
- Abordar los problemas de tráfico aumentando la señalización y reevaluando el horario de los semáforos con el objetivo de facilitar a los residentes la entrada y salida de sus casas. Durante las horas de mayor tráfico, la congestión es frustrante (por ejemplo, el tráfico de corte en Hamilton Avenue, Newbridge Street y Chilco Street).
- Abordar los vertidos ilegales (por ejemplo, en Newbridge Street) e instalar cámaras e iluminación como medida disuasoria y para aumentar la seguridad general de la zona.
- La contaminación acústica es motivo de preocupación, sobre todo por el exceso de velocidad de los automóviles y la autopista 101.
- Abordar los problemas de inundaciones y baches en Belle Haven y el frente de la bahía.
- La ciudad puede estudiar la posibilidad de ofrecer incentivos y ayudas para las herramientas de purificación del aire. Facilitar a los ciudadanos la mejora de la calidad del aire en sus hogares.
- Electrificar los autobuses para reducir la contaminación.

Meta 3: Proporcionar equitativamente instalaciones públicas adecuadas a individuos y comunidades

- Aumentar el dosel arbóreo en y alrededor del área de Belle Haven y Bayfront. Existe una diferencia significativa en el dosel arbóreo y también en el cuidado de los árboles entre los vecindarios al norte y al sur de la autopista 101 de Estados Unidos.
 - Algunas personas (ancianos, discapacitados, etc.) necesitan ayuda para cuidar de sus árboles y el Consejo Municipal debe prestarles asistencia.
 - Desarrollar un plan maestro de silvicultura urbana y medir el progreso de un dosel arbóreo cada vez mayor a lo largo del camino.
 - Existe interés por plantar más árboles autóctonos. Asegúrese de que los árboles plantados no sean frondosos, requieran mucho mantenimiento o tengan raíces agresivas con posibles peligros para las tuberías.
- La programación y los servicios futuros del Menlo Park Community Campus (MPCC) deben dar prioridad a las clases y ofertas educativas adaptadas a los jóvenes (por ejemplo, tutorías y programas STEM ciencia, tecnología, ingeniería y matemáticas-); esto también proporciona un lugar seguro para que los jóvenes se reúnan.
 - Ofrecer nuevos programas y educación de alta calidad para que la gente se entusiasme con el MPCC. Los adultos también pueden beneficiarse de la formación en habilidades (por ejemplo, clases de idiomas, conocimientos financieros y propiedad de la vivienda).
 - La ciudad puede fomentar la contratación local de miembros de la comunidad para impartir clases y programas.
 - Garantizar que la programación y los servicios del MPCC (por ejemplo, gimnasio y piscina) sean asequibles para los residentes (por ejemplo, tarifas gratuitas o reducidas).
- Se desea una clínica de salud (que atienda a familias y personas mayores), una farmacia, un banco y una tienda de comestibles asequible.
- Existe segregación en términos de oportunidades de acceso a la escuela para los estudiantes de Belle Haven en comparación con el resto de Menlo Park.
- Proporcionar estaciones de eliminación de residuos animales, mejorar la limpieza de las calles y aumentar las señales de Alto.

Meta 4: Fomentar el acceso a alimentos asequibles, sanos y de calidad

- Promover el acceso a alimentos sanos y asequibles (por ejemplo, mercado de agricultores subvencionado).
- El costo relativamente elevado y la baja calidad de los alimentos que se ofrecen en las escuelas son motivo de preocupación.
- Es deseable un mercado de agricultores situado cerca del MPCC. Garantizar opciones de pedidos móviles y recogida cómoda y tener el mercado en una ubicación estable cerca de otros servicios.
- Son deseables tiendas y servicios orientados a personas de color y mayores.

Meta 5: Proporcionar viviendas seguras e higiénicas a todos los residentes

- Construir nuevas viviendas con sensatez y repartir las de mayor densidad por toda la ciudad.
 Actualmente, Belle Haven y Bayfront cuentan con los proyectos de vivienda más densos; distribuya la densidad en otros lugares, especialmente cerca del centro de la ciudad.
- Existe interés en construir unidades de vivienda accesorias (ADU), pero preocupa que el proceso sea largo, complicado y caro. Las altas tasas (por ejemplo, las tasas de conexión de servicios públicos) desalientan el desarrollo de ADU.
- El Consejo Municipal debe ayudar con la gestión de plagas.
- Preocupación por las personas sin hogar (por ejemplo, cerca de las rampas de la autopista 101 y

Bayfront).

- La ciudad debería explorar el control de los alquileres y/o las exenciones fiscales (por ejemplo, la exención del impuesto sobre bienes inmuebles) para los residentes con rentas bajas.
 - Los residentes con bajos ingresos y discapacitados necesitan más ayudas económicas y asistencia para conseguir vivienda y servicios de reparación de viviendas.
- La ciudad debe dar prioridad a las medidas contra el desplazamiento, incluidas las propiedades residenciales más nuevas.
- Existe la percepción de que la vivienda ha aumentado en la ciudad mientras que la calidad de la educación ha disminuido.
- La ciudad debería dar prioridad a las viviendas asequibles adecuadas para familias (es decir, con tres o más dormitorios para hacer frente al hacinamiento).

Meta 6: Fomentar la actividad física y el transporte activo

- Reparar aceras y baches y aumentar la accesibilidad.
- Aumentar la iluminación de las calles y los parques. Esto es especialmente importante para la seguridad nocturna de niños y ancianos.
- Aumentar los carriles bici y las pasarelas seguras.

Meta 7: Crear un compromiso cívico y comunitario equitativo

- Dar prioridad a más recursos/información para las personas con bajos ingresos, especialmente las personas con discapacidad (por ejemplo, cómo solicitar una vivienda por debajo del precio de mercado; ayuda para el pago de los servicios públicos de PG&E; prestaciones de transporte gratuitas/subvencionadas, especialmente autobús; cómo instalar paneles solares y subvenciones disponibles).
- Existe el deseo de una mayor comunicación por parte de la ciudad de los próximos proyectos de construcción y sus posibles impactos, así como de los programas y servicios existentes que se ofrecen y cómo comprometerse/participar.
 - El correo físico (por ejemplo, el boletín) se considera eficaz. Muchos miembros de la comunidad también leen El Ravenswood y The Almanac.
 - Utilizar iglesias y escuelas/maestros para ayudar a distribuir mensajes.
 - Es vital facilitar la información en varias lenguas y utilizando textos sencillos.
 - Los miembros de la comunidad pueden automovilizarse y conectarse a través de las redes sociales. Los miembros de la comunidad pueden considerar la posibilidad de tener embajadores que representen a su vecindario (por ejemplo, los embajadores de la comunidad de Belle Haven).
 - Debería prestarse más atención y compromiso a los vecindarios situados al norte de la autopista 101, especialmente por parte de la ciudad y de los funcionarios electos y designados.
 - Celebrar más reuniones públicas (por ejemplo, del Consejo Municipal) en Belle Haven, donde es más fácil que participen los más afectados por los proyectos y decisiones de la zona. El acceso en español es clave y es importante tener en cuenta el miedo/la desconfianza en el gobierno, especialmente por parte de los inmigrantes.
 - Considerar la posibilidad de disponer de un quiosco/ventanilla centralizada para obtener información sobre eventos y anuncios de la ciudad.
 - Involucrar a los jóvenes para que participen más cívicamente y actúen como embajadores del vecindario (por ejemplo, la Comisión Asesora de la Juventud de Menlo Park).

Temas de las reacciones al Elemento de Seguridad

El proyecto de Elemento de Seguridad incluye una meta global –Garantizar una comunidad segura –con áreas temáticas subyacentes. En la lista que figura a continuación se destacan los temas de las opiniones públicas recibidas en relación con el proyecto de Elemento de Seguridad, organizados por áreas temáticas.

Seguridad general

 Desarrollar políticas y gestionar los riesgos relacionados con la industria de las ciencias de la vida y la biotecnología (por ejemplo, planificación de los niveles de bioseguridad), en coordinación con los responsables de salud pública y los líderes en seguridad comunitaria, gestión de materiales peligrosos y preparación para emergencias.

Seguridad geológica y sísmica

- El Elemento de Seguridad debe reconocer la presencia y el impacto normativo de los Mapas de Zonas Sísmicas de Investigación Requerida (EZRIM) preparados por el Servicio Geológico de California (CGS).
- Preocupación por el escenario HayWired⁴ y su posible impacto en Menlo Park.

Seguridad pública y respuesta a emergencias

 El enfoque de la ciudad ante las catástrofes es reactivo, pero debería seguir las "Directrices de la FEMA para un enfoque de preparación de toda la comunidad" y las "Normas NFPA 1600 para programas de gestión de emergencias/catástrofes". La comunidad necesita un modelo de colaboración que siga prácticas basadas en pruebas.

Además, la ciudad recibió una carta de la Oficina de Servicios de Emergencia del Gobernador de California (CalOES) el 15 de diciembre de 2022 en relación con el borrador del Elemento de Seguridad. En su carta, CalOES hizo dos comentarios:

- El Elemento de Seguridad debe incluir un lenguaje que haga referencia al LHMP, y dirigir al lector a la ubicación del LHMP. El componente de dirección puede hacerse insertando un enlace web al LHMP actual o incluyendo indicaciones sobre dónde encontrarlo. Siempre que no se haga referencia a la fecha o el año del LHMP actual, la jurisdicción sólo tendrá que realizar este cambio en el Elemento de Seguridad una vez.
- El Elemento de Seguridad debe abordar claramente la subida del nivel del mar y las inclemencias meteorológicas, que fueron identificados como peligros de riesgo medio y alto en Menlo Park por el LHMP.

Próximos pasos y marco de perfeccionamiento recomendado

Esta sesión de estudio y la segunda sesión de estudio propuesta sobre Justicia Ambiental y Seguridad son oportunidades para que la comunidad, la Comisión de Planificación y el Consejo Municipal aporten sus comentarios sobre los borradores de los documentos. Los comentarios del público y las opiniones recibidas servirán de base para la revisión de los borradores antes de las audiencias de aprobación. Entre la Sesión de Estudio Uno y la Sesión de Estudio Dos, el equipo del proyecto busca refinar y priorizar los comentarios de la comunidad en políticas y programas adecuados para su inclusión en el borrador de los Elementos. El equipo del proyecto está evaluando los comentarios sobre el Elemento de Seguridad y su coherencia con el ámbito de trabajo e incorporará las modificaciones al borrador revisado del documento. Los temas que queden fuera del ámbito de trabajo actual se incluirán en un documento de respuesta a los comentarios.

⁴ El escenario HayWired describe una secuencia de terremotos científicamente realista, y sus impactos en cascada, que comienza con un seísmo de magnitud 7,0 en la falla de Hayward. El escenario hace hincapié en la conectividad: los riesgos múltiples de un terremoto, las interacciones entre los sistemas de infraestructuras críticas y los efectos agravados en las comunidades y las economías. https://www.usgs.gov/programs/science-application-for-risk-reduction/science/haywired-scenario

Estos temas podrían considerarse en una fecha futura como parte de un programa de trabajo separado en caso de que el Consejo Municipal desee llevar a cabo una actualización exhaustiva del Elemento de Seguridad. Este trabajo requeriría tiempo adicional, personal y/o recursos de consultoría, y un aumento del presupuesto.

El equipo del proyecto recomienda un marco o enfoque para incorporar los sólidos comentarios de la comunidad en políticas y programas revisados y viables para el borrador del Elemento EJ. El marco de refinamiento recomendado se enumera a continuación.

Políticas

El marco político debe hacer hincapié en los procesos de financiación, como la elaboración de presupuestos y las mejoras de capital en primer lugar. De este modo se garantiza que las comunidades desfavorecidas de Menlo Park reciban prioridad en la aplicación de los programas y en las funciones municipales.

Programas

- 1. Reorganizar los programas. Los programas relacionados deben ser:
- Categorizados por temas (por ejemplo, acceso a alimentos sanos, cambio climático, transporte),
- Colocados en un orden lógico dentro de un tema, y
- Referencias cruzadas, según proceda, con otros elementos del Plan General (especialmente el Elemento de Seguridad y el Elemento de Vivienda) y omisión de duplicados.
- 2. Establecer plazos. Los programas deben organizarse en función de horizontes temporales a corto, medio y largo plazo. Conviene definir cada uno de estos horizontes temporales.
- 3. Desarrollar criterios de puntuación para la priorización de programas. Para establecer un nivel de prioridad, los programas deben puntuarse en función de los siguientes criterios:
- Nivel de urgencia o necesidad de la acción (incluyendo especialmente las aportaciones de la comunidad sobre las necesidades).
- Nivel estimado de esfuerzo o coste necesario para ejecutar la acción, y
- Impacto previsto o valor de la acción para la comunidad (que puede ser cualitativo).

Consideraciones

De acuerdo con este marco de refinamiento, los programas que tienen el mayor nivel de urgencia y/o requieren menos esfuerzo o fondos para completarse deben priorizarse como de corto plazo. Esto no significa que los programas a largo plazo tengan necesariamente una prioridad baja. Los programas a largo plazo que tengan un mayor impacto deberían ser programas de alta prioridad que abarcarían un horizonte temporal más largo y podrían requerir fases. Estos programas deben incluir la identificación de hitos intermedios y el seguimiento de los avances a lo largo del tiempo, incluida la comunicación a las partes interesadas.

El marco de perfeccionamiento de políticas y programas puede considerarse una forma de fundamentar las decisiones sobre dónde invertir primero el tiempo, el dinero y los recursos y, a continuación, definir calendarios realistas/alcanzables para su aplicación. Los programas que no puedan realizarse a corto, medio o largo plazo pueden clasificarse como "consideraciones futuras". El Elemento de Justicia Medioambiental incluirá una descripción de este proceso de priorización y un proceso recomendado para incorporar cualquier "consideración futura" de los programas en las actualizaciones del Elemento de Justicia Medioambiental o en cualquier otro lugar, según proceda.

El equipo del proyecto está elaborando una matriz que pueda utilizarse como herramienta de refinamiento/priorización. En esta matriz, las políticas y programas potenciales pueden agruparse en

categorías y puntuarse en función de los criterios especificados anteriormente. En el Anexo Q se incluye un programa de ejemplo que muestra cómo podría completarse cada campo de la matriz. El equipo del proyecto solicita la orientación/confirmación del Consejo Municipal y de la Comisión de Planificación en relación con el marco de perfeccionamiento recomendado. Se llevarán a cabo actividades de divulgación comunitaria para anunciar e invitar a la participación en la segunda sesión de estudio, en la que se examinará el marco político y programático y el establecimiento de prioridades.

Impacto en los recursos de la ciudad

Como parte del presupuesto del año fiscal 2020-21, el Consejo Municipal asignó casi \$1.5 millones del fondo general para apoyar la Actualización del Elemento Vivienda (incluida la preparación del SEIR), que es una prioridad del Consejo Municipal. El 14 de marzo, el Consejo Municipal aprobó una enmienda al acuerdo de servicios profesionales con el Grupo-M, el consultor del proyecto de Actualización del Elemento Vivienda de la Ciudad, por un importe de \$75.414, para un contrato total de \$1,547,466. El alcance y el presupuesto apoyan el trabajo y los próximos pasos que se han discutido, pero no proporcionan financiación para personal o recursos adicionales para la implementación de programas que resultarían de los Elementos de Justicia Ambiental y Seguridad. La financiación de estos programas se revisaría por separado y podría requerir una modificación o asignación presupuestaria en futuros ejercicios fiscales.

Revisión medioambiental

Este punto de la sesión de estudio no es un proyecto en el sentido de la Ley de Calidad Ambiental de California (CEQA) Directrices § 15378 y § 15061 (b) (3), ya que no dará lugar a ningún cambio físico directo o indirecto en el medio ambiente. Como parte del proceso de actualización del Elemento de Vivienda (es decir, actualizaciones del Elemento de Vivienda y del Elemento de Seguridad y un nuevo Elemento de Justicia Ambiental, y cambios asociados), se preparó un SEIR. El 31 de enero, el Consejo Municipal adoptó la Resolución nº 6808 por la que se certificaba el SEIR y las acciones CEQA asociadas. El 1 de febrero se presentó una Notificación de Determinación (NOD).

Aviso público

La notificación pública se realizó mediante la publicación del orden del día, con los puntos del orden del día enumerados, al menos 72 horas antes de la reunión. Un artículo del Weekly Digest fue distribuido electrónicamente el 5 de junio para anunciar las próximas reuniones del proyecto de Actualización del Elemento Vivienda del 20 y 27 de junio. Se colocaron volantes en inglés y español en la Biblioteca Principal, la Biblioteca Belle Haven y el Consejo Municipal para anunciar las reuniones; estos volantes también fueron distribuidos por CRC a través de sus socios y redes comunitarias. Se colocaron tableros electrónicos de mensajes en inglés y español en dos lugares, uno en la intersección de Belle Haven de Ivy Drive y Willow Road, y otro a lo largo de la Avenida Ravenswood adyacente a la Biblioteca Principal, para anunciar las reuniones. La página web del proyecto de Actualización del Elemento Vivienda se actualizó para anunciar las reuniones del 20 y 27 de junio y la Ciudad ha publicado acerca de las reuniones a través de las plataformas de Facebook, Instagram y Twitter de la Ciudad.

Archivos adjuntos

- A. Hipervínculo Página web del proyecto de Actualización del Elemento Vivienda: menlopark.gov/housingelement
- B. Hipervínculo Borrador del Elemento de Justicia Ambiental Publicado el 12 de diciembre de 2022: menlopark.gov/files/sharedassets/public/community-development/documents/projects/housing-element-update/environmental-justice-element-20221212-public-review-draft.pdf

- C. Hipervínculo Borrador del Elemento de Seguridad Publicado el 12 de diciembre de 2022: menlopark.gov/files/sharedassets/public/community-development/documents/projects/housing-element-update/safety-element-20221212-public-review-draft.pdf
- D. Hipervínculo Resumen Ejecutivo Menlo Park Justicia Ambiental y Elementos de Seguridad Publicado el 12 de diciembre de 2022: menlopark.gov/files/sharedassets/public/community-development/documents/projects/housing-element-update/executive-summary-english-and-spanish-menlo-park-environmental-justice-and-safety-elements.pdf
- E. Hipervínculo Elemento Vivienda Adoptado el 31 de enero: https://menlopark.gov/files/sharedassets/public/community-development/documents/projects/housing-element-update/city-of-menlo-park-2023-2031-housing-element.pdf
- F. Hipervínculo Diapositivas de la presentación de la Reunión Comunitaria sobre Justicia Medioambiental y Elementos de Seguridad del 9 de febrero (inglés): menlopark.gov/files/sharedassets/public/community-development/documents/projects/housing-element-update/20230209-environmental-justice-and-safety-elements-meetings-presentation_english.pdf
- G. Hipervínculo Video de la reunión comunitaria sobre justicia medioambiental y elementos de seguridad del 9 de febrero (en inglés): youtube.com/watch?v=g0SmETQM0lc
- H. Hipervínculo 9 de febrero. Justicia medioambiental y elementos de seguridad Paquete informativo de la reunión comunitaria (Inglés): menlopark.gov/files/sharedassets/public/community-development/documents/projects/housing-element-update/20230209-environmental-justice-and-safety-elements-meeting-info-packet_english.pdf
- I. Hipervínculo Diapositivas de la presentación de la Reunión Comunitaria sobre Justicia Ambiental y Elementos de Seguridad del 10 de febrero: menlopark.gov/files/sharedassets/public/community-development/documents/projects/housing-element-update/20230209-environmental-justice-and-safety-elements-meetings-presentation_spanish.pdf
- J. Hipervínculo Video de la reunión comunitaria sobre justicia medioambiental y elementos de seguridad del 10 de febrero: youtube.com/watch?v=r2fP0f5dwZg
- K. Hipervínculo 10 de febrero. Justicia Ambiental y Elementos de Seguridad. Reunión Comunitaria paquete de información (español): menlopark.gov/files/sharedassets/public/community-development/documents/projects/housing-element-update/20230209-environmental-justice-and-safety-elements-meeting-info-packet_spanish.pdf
- L. Hipervínculo Condado de San Mateo 2021 Multijurisdictional LHMP: smcgov.org/ceo/2021-multijurisdictional-lhmp
- M. Hipervínculo Ciudad de Menlo Park 2030 CAP: menlopark.gov/Government/Departments/City-Managers-Office/Sustainability/Climate-Action-Plan
- N. Hipervínculo EOP 2015 del Condado de San Mateo: hsd.smcsheriff.com/sites/default/files/downloadables/1%20-%20Emergency%20Operations%20Plan.pdf
- O. Correspondencia pública a partir de la publicación del informe
- P. Resumen del CRC para las revisiones del Elemento EJ sugeridas por la comunidad
- Q. Ejemplo de matriz del marco de perfeccionamiento

Informe elaborado por: Calvin Chan, Planificador Senior

Informe revisado por:

Deanna Chow, Subdirectora de Desarrollo Comunitario

ATTACHMENT O

ID#	Date	First Name	Last Name	Affiliation
1	12/15/2022	Barbara	Kelsey	Sierra Club Loma Prieta Chapter
2	12/15/2022	Jared	Peri	California Governor's Office of Emergency Services (Cal OES)
3	12/19/2022	Erik	Frost	California Department of Conservation
4	12/21/2022	Lynne	Bramlett	MPC Ready
5	1/31/2023	Karen	Williams	
6	2/26/2023	Lynne	Bramlett	MPC Ready
7	2/27/2023	Lynne	Bramlett	MPC Ready
8	2/28/2023	Carolyn	Ordonez	
9	2/28/2023	Naomi	Goodman	
10	3/1/2023	Lynne	Bramlett	MPC Ready
11	3/2/2023	Mark	Schlocker	
12	3/9/2023	Naomi	Goodman	
13	3/9/2023	Naomi	Goodman	
14	3/9/2023	Thomas	Bolich	
15	3/10/2023	Katherine	Dumont	
16	3/10/2023	Lynne	Bramlett	MPC Ready
17	3/13/2023	Lynne	Bramlett	MPC Ready
18	4/26/2023	Barbara	Kelsey	Sierra Club Loma Prieta Chapter
19	3/30/2023	Jon	Johnston	Menlo Park Fire Protection District



SAN MATEO, SANTA CLARA & SAN BENITO COUNTIES

December 15, 2022

Menlo Park Planning Commission
Deanna Chow, Assistant Community Development Director
dmchow@menlopark.org

Tom Smith, Acting Planner Calvin Chan, Senior Planner

Subject: Menlo Park Safety Element Comments and Life Sciences / Biotech Developments

Dear Ms. Chow and Members of the Planning Department,

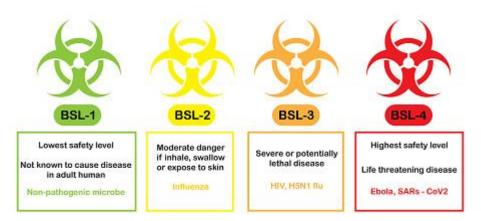
The Sierra Club Loma Prieta Chapter's Sustainable Land Use Committee (SLU) advocates on land use issues in San Mateo and Santa Clara Counties and the Sierra Club's Bay Alive Campaign advocates for healthy and climate resilient shoreline ecosystems and communities. In these roles, we offer these comments on the SAFETY ELEMENT of the General Plan.

By Ordinance 1025, Menlo Park added a Life Sciences Zoning District to its General Plan.

Life Sciences and Bio-tech has brought us many great advantages in saving lives and producing food. Bio-technology is a rapidly changing industry and new land use designation with emergent risks as it deals with a wide range of infectious agents from benign to extremely lethal. Though it comes with certain risks, these risks are not well understood.

Cities need to manage these new risks with a clear understanding of critical differences between biosafety levels (BSL) 1 through 4. This needs to be done with the assistance of the departments of public health, safety, hazardous materials and emergency preparedness. We include, below, Sierra Club's Guidelines for Biosafety Levels (BSL) in Biotech Laboratories and a short video of the differences between the basic types of bio-tech labs.

It is important to include management of these new and emergent risks in the Safety Element.



Historically, labs have been located in industrial zoning for public health reasons. In an urbanized setting, some of the biological infectious agents being studied, at BSL 2 and especially at BSL 3, and animal research could create a health emergency in the event of human error, accidents or in disasters such as serious seismic events. Furthermore, siting of such facilities in shoreline areas, identified as flood zones and high liquefaction zones, can create potential vulnerabilities for the Bay ecology and human health should public infrastructure be compromised and emergency protocols fail.

Life Sciences labs, also, make notoriously impactful neighbors. This is because the labs require lighting on continuously (24/7) and the mechanical equipment required for safety regulations has a much higher decibel rating than normal office systems. Noise is, therefore, a significant issue. Sometimes, they need alarms that are necessarily loud. The proximity to residences in East Palo Alto raises issues of equity as the setbacks, to mitigate these impacts, appear to be relatively minimal at present, causing potential safety hazards and negative impacts for existing residential neighborhoods.


East Coast cities, where bio-tech has had a long history, provide early safeguards to guide development using their zoning and other review mechanisms, because bio-hazards can be potentially more serious than many other safety issues.

We hope Menlo Park will study and establish clear and effective new safety requirements for Life Sciences developments in your safety element, including required distances, monitoring and emergency procedures. We look forward to working with you on achieving this. Thank you for your consideration.

Respectfully Yours,

Gita Dev, FAIA, Co-Chair Sustainable Land Use Committee Jennifer Chang Hetterly Bay Alive Campaign Lead

Cc: Menlo Park Planning Commission and City Council
James Eggers, Executive Director, Sierra Club Loma Prieta Chapter
Gladwyn d'Souza, Conservation Chair, Sierra Club Loma Prieta Chapter



This is a brief overview of biosafety levels for research laboratories, drawing from Lab Manager (www.labmanager.com) Updated Dec 27, 2021; November 15, 2021 and from the Centers for Disease Control and National Institutes of Health

In light of numerous proposed biotech developments in highly urbanized locations, this document provides a starting point for identifying issues in facilities using biological materials. Proper facility location and design for research or clinical labs, permitting, and operations are essential to ensuring that people working in the facility are protected as well as the public and the environment outside the facility.

As a matter of public health and safety, cities must be rigorous in reviewing and approving these facilities.

A biosafety laboratory is a specialized biotech laboratory that deals with infectious agents. Biosafety labs may be devoted to research or to production activities and involve working with infectious materials or laboratory animals. It is essential to pay attention to the proper siting and design of these facilities, to proper protocols in using the facilities, and to procedures in the event of emergencies and disasters. Biological safety levels (BSL) are ranked from one through four, based on the agents or organisms used in the labs. Each higher level builds on the previous level, adding constraints and barriers.

The four biosafety levels were developed to protect against a world of select agents, including bacteria, fungi, parasites, prions, rickettsial agents and viruses (the largest group).

Studying the most infectious agents also means extensive security measures must be in place **because of their virulence and potential to escape the lab and infect the surrounding population and/or environment** or for use in bioterrorism. When the work involves vertebrate animals, additional precautions and safety requirements are necessary.

The <u>Centers for Disease Control and Prevention</u> (CDC) and the <u>National Institutes of Health</u> (NIH) are the main sources for biological safety information for infectious agents. The publication *Biosafety in Microbiological and Biomedical Laboratories* https://www.cdc.gov/labs/BMBL.html is a principal reference.

Issues for City Planning Departments, County and City Departments of Public Health and Safety, City Planning Commissioners, and City Council Members to address when reviewing planning applications for developments including BIOTECH laboratories.

Incidents involving biological, chemical, physical, and radiological hazards can have a significant impact on the safety and health of workers in laboratory settings. In addition, consideration needs to be given to risks to the community and the environment in the event of accidents, disasters and building failure. This is particularly important if proposed developments are in proximity to vulnerable populations and fragile Bay ecosystems, and where risk of disruption from seismic disasters and sea level and groundwater rise is high.

- <u>Determine the Biological Safety Levels</u> While Level 1 labs are generally considered safe, Level 2 labs are not advisable where there is the potential for structural failure. San Francisco Airport and all area airports do not permit Levels 2, or above, within some Land Use Safety Compatibility Zones. In addition, structural or infrastructure failure for biosafety lab buildings on soils subject to liquefaction in seismic events, such as bay fill, should be carefully considered as it could pose a community and/or environmental safety risk.
 - Consider prohibiting Level 3, entirely, in urban and shoreline areas, because of public safety. Level 4 labs are not to be considered.
 - <u>Consider risks from flooding and public infrastructure safety</u>, including flooding and subsurface impacts from sea level and groundwater rise, for biosafety labs above Level 1.
 - Require the applicant to submit in writing the proposed BSL for the project with a provision
 that changing to a higher level BSL will not be allowed without prior review and approval by
 the city and county and may not be allowed at all if so determined by the city.
 - In the case of a speculative development where the final tenants or buyers may not be known during the city entitlements process, include the allowed BSL in the entitlements and in the EIR. After entitlement, require the developer to submit, in writing, the BSL for each company that is being considered for rental or purchase of space in the development, as they occur, before the lease or purchase is finalized, to ensure compliance.
 - Any change to the BSL level will need review at City Council level and may not be allowed.
 In addition, re-evaluation under CEQA may be required.
 - Require the applicant to identify the range of diseases to be studied and the agents to be used in the proposed facility.
 - Require the applicant to define emergency protocols and safety design features for the building(s) and surrounding area, including Bay wetlands.
 - Require the applicant to define safety redundancy measures for HVAC and air exhaust systems, waste disposal and storm water management systems, water quality safety, etc. in the building(s) design and long-term use
 - Require the applicant to identify if animals will be used in the research and how they will be housed, secured, and protected and waste removed.
 - Require rigorous environmental assessments for any potential air or water pollution, or waste disposal materials generated by the facility, especially airborne particles or biohazardous materials.
 - <u>Include a biological safety analysis and health impact report</u> on potential short and longterm safety impacts on the city, the bay, and the regional environment. **This should be a key component of the Environmental Impact Review process.**
 - Require a monitoring and verification program to ensure that the facility is complying with
 the city requirements and the proponent's commitments to the city and all related
 regulatory agencies (e.g. fire dept, Cal-OSHA, CDC, USDA, etc.) including inspections and

violations reports.

Reference:

<u>CDC and NIH—Biosafety in Microbiological and Biomedical Laboratories—6th Edition https://www.selectagents.gov/</u>

Level 1	Discrete level and the levest level applies to work with agents that usually page a minimal
<u>Level 1</u>	Biosafety level one, the lowest level, applies to work with agents that usually pose a minimal
	potential threat to laboratory workers and the environment and do not consistently cause
Biosafety level one, the	disease in healthy adults. Research with these agents is generally performed on standard open
lowest level, applies to	laboratory benches without the use of special containment equipment. BSL 1 labs are not usually
work with agents that do	isolated from the general building. Lab personnel are trained and supervised on specific
not consistently cause	procedures by trained scientists.
disease in healthy adults	
disease in fleating addits	Chandard missachialan, maatiaa, a a maabaniad missteina and ask abanca bandling and usually
	Standard microbiology practices, e.g. mechanical pipetting and safe sharps handling, are usually
Non-pathogenic microbe	enough to protect laboratory workers and other employees in the building. Routine
	decontamination of work surfaces occurs, and potentially infectious materials are
	decontaminated prior to disposal, generally by autoclaving. Standard microbiological practices
	also include hand washing and a prohibition on eating or drinking in the lab. Lab workers wear
	normal personal protective equipment. Biohazard signs are posted and access to the lab is
	limited whenever infectious agents are present.
Level 2	Biosafety level two covers work with agents associated with human disease, i.e., pathogenic or
	infectious organisms posing a moderate hazard. Examples are the equine encephalitis viruses
D: C	and HIV. Care is used to prevent percutaneous injury (needlesticks and cuts), ingestion and
Biosafety level two covers	mucous membrane exposures in addition to the standard microbiological practices of BSL 1.
work with agents	Caution is used when handling and disposing of contaminated sharps. The laboratory's written
associated with human	
disease, i.e., pathogenic or	biosafety manual details any needed immunizations (e.g., hepatitis B vaccine or TB skin testing).
infectious organisms	Access to the lab is more controlled than for BSL 1 facilities. Immunocompromised persons with
posing a moderate hazard.	increased risk for infection may be denied admittance at the discretion of the laboratory director.
Influenza, salmonella,	BSL 2 labs must also provide the next level of barriers, i.e., specialty safety equipment and
illiacitza, sairiloficita,	facilities. Work with infectious agents involves a Class II biosafety cabinet, an autoclave, and an
	eyewash station. Self-closing lockable doors and biohazard warning signs are required at access
	points
Level 3	Yellow fever, St. Louis encephalitis and West Nile virus are examples of agents requiring biosafety
	level 3 practices and controls. Work with these agents must be registered with all appropriate
	government agencies. These are indigenous or exotic agents that may cause serious or lethal
These are indigenous or	disease via aerosol transmission. Beyond the BSL 2 practices and equipment, work in BSL 3 labs
exotic agents that may	
cause serious or lethal	involves tighter access control and decontamination of all wastes in the facility.
disease via aerosol	
transmission.	More protective primary barriers are used in BSL 3 laboratories, including solid-front wraparound
	gowns, scrub suits or coveralls made of materials such as Tyvek® and respirators as necessary.
HIV, HSN1 flu, SARS-CoV2	Facility design incorporates self-closing double-door access separated from general building
plague, anthrax	corridors. The ventilation must provide ducted, directional airflow by drawing air into the lab
	from clean areas and with no recirculation
Level 4	Agents requiring BSL 4 facilities and practices are extremely dangerous and pose a high risk of
	life-threatening disease. Examples are the Ebola virus, the Lassa virus, and any agent with
	unknown risks of pathogenicity and transmission. BSL 4 facilities provide the maximum
Agents requiring BSL 4	
facilities and practices are	protection and containment, requiring complete clothing change before entry, a shower on exit,
extremely dangerous and	and decontamination of all materials prior to leaving the facility.
pose a high risk of life-	
threatening disease.	The BSL 4 laboratory contains a Class III biological safety cabinet or equivalent in combination
	with a positive-pressure, air-supplied full-body suit. Usually, BSL 4 laboratories are in separate
Ehola smallney	buildings or a totally isolated zone with dedicated supply and exhaust ventilation. Exhaust
Ebola, smallpox	streams generally are filtered through high-efficiency particulate air (HEPA) filters.
	Streams generally are interest through high emiciency particulate all (HEFA) litters.

From: Peri, Jared@CalOES < Jared.Peri@CalOES.ca.gov>

Sent: Thursday, December 15, 2022 3:16 PM **To:** Chow, Deanna M < DMChow@menlopark.gov>

Cc: Boemecke, Wendy@CalOES < Wendy.Boemecke@CalOES.ca.gov> **Subject:** Safety Element Update Comments- CITY OF MENLO PARK

CAUTION: This email originated from outside of the organization. Unless you recognize the sender's email address and know the content is safe, DO NOT click links, open attachments or reply.

Cal OES has reviewed the CITY OF MENLO PARK HOUSING ELEMENT UPDATE. Our office has a couple of comments.

The Safety Element addresses or will address the following hazards:

Climate Change Earthquake Flooding Wildfire

However, when reviewing your FEMA adopted Local Hazard Mitigation Plan we find that the identified medium and high risk hazards are as follows:

Earthquake Flooding Seal Level Rise Severe Weather

Below Is the link to the California Office of Planning and Research Safety Element Guidelines

General Plan Guidelines, Chapter 4: Required Elements (ca.gov)

Required Contents the safety element must, consistent with Government Code Section 65302(g), provide for the protection of the community from any unreasonable risks associated with the effects of:

- Seismically induced surface rupture, ground shaking, ground failure
- Tsunami, seiche, and dam failure
- Slope instability leading to mudslides and landslides
- Subsidence
- Liquefaction
- Other seismic hazards identified pursuant to Chapter 7.8 (commencing with Section 2690) of Division 2 of the Public Resources Code, and other geologic hazards known to the legislative body
- Flooding
- Wildland and urban fires
- Climate change

As an additional note while you are making changes to your Safety Element, we wanted to point out **some** of the steps that are required to become AB2140 complaint. The jurisdiction must update the Safety Element of their general plan to include language referring to the LHMP, and direct the reader to the location of the LHMP. The direction component can be done by inserting a weblink to the current HMP, or by including directions to where it can be found. As long as the date or year of the current HMP isn't referenced, the jurisdiction will only have to make this change to the Safety Element once. If the Safety Element has the year of the expired HMP, or the HMP is inserted into the Safety Element, it will have to be revised.

a. Sample language to add to the Safety Element includes: "The Local Hazard Mitigation Plan (LHMP) for the City of XYZ planning area was developed in accordance with the Disaster Mitigation Act of 2000 (DMA 2000) and followed FEMA's 2011 Local Hazard Mitigation Plan guidance. The LHMP incorporates a process where hazards are identified and profiled, the people and facilities at

risk are analyzed, and mitigation actions are developed to reduce or eliminate hazard risk. The implementation of these mitigation actions, which include both short-term and long-term strategies, involve planning, policy changes, programs, projects, and other activities. The Local Hazard Mitigation Plan can be found at this location (Insert web link, or the actual LHMP, or guidance to where the LHMP can be located)."

Thank you for the opportunity to review and comment.

Jared Peri, Senior Emergency Services Coordinator Hazard Mitigation Planning Division

California Governor's Office of Emergency Services



Mobile: (916) 524-3470

Email: <u>Jared.Peri@caloes.ca.gov</u>

Program Email: <u>mitigationplanning@caloes.ca.gov</u>

From: Frost, Erik@DOC < Erik.Frost@conservation.ca.gov>

Sent: Monday, December 19, 2022 2:42 PM

To: Smith, Tom A

Cc: Chow, Deanna M; Chan, Calvin; Sung Kwon; Geoff Bradley; Asher Kohn; Turner,

Christopher R

Subject: RE: City of Menlo Park - Draft General Plan Safety Element Review

CAUTION: This email originated from outside of the organization. Unless you recognize the sender's email address and know the content is safe, DO NOT click links, open attachments or reply.

Hi Tom et al.,

Thank you for sending the City's Draft Safety Element for review. My only comment is in regard to the discussion and depiction of liquefaction and landslide hazards.

Figures S-6 and S-8 provide relevant and scientifically valid information regarding liquefaction and landslide susceptibility, however, CGS has also prepared Earthquake Zone of Required Investigation Maps (EZRIM) that cover the planning area. The Safety Element should acknowledge the presence and regulatory impact of these liquefaction and landslide zones. Additional information is available at the links below:

https://maps.conservation.ca.gov/cgs/EQZApp/app/

https://maps.conservation.ca.gov/cgs/informationwarehouse/index.html?map=regulatorymaps

If you have any additional comments or questions, please feel free to call or email.

Erik

Dr. Erik Frost

Senior Engineering Geologist | Seismic Hazards Program

From: Smith, Tom A <tasmith@menlopark.org> Sent: Tuesday, December 13, 2022 1:47 PM

To: Thornburg, Jennifer@DOC < Jennifer. Thornburg@conservation.ca.gov >; Frost, Erik@DOC

<Erik.Frost@conservation.ca.gov>

Cc: Chow, Deanna M <DMChow@menlopark.org>; Chan, Calvin <CChan@menlopark.org>; Sung Kwon <skwon@m-group.us>; Geoff Bradley <GBradley@m-group.us>; Olson, Brian@DOC <Brian.Olson@conservation.ca.gov>; Asher Kohn <akohn@m-group.us>; Turner, Christopher R <CRTurner@menlopark.org>

Subject: RE: City of Menlo Park - Draft General Plan Safety Element Review

Thanks so much for the quick reply Jennifer. I submitted the draft Safety Element document at the website below (City of Menlo Park Safety Element - Public Review Draft – 20221212.pdf) and provided a description as well as my email address.

In terms of review time, do you have a sense for when we may expect any comments or a confirmation of the document's completeness?

Thanks, Tom



Tom A. Smith Principal Planner City Hall - 1st Floor 701 Laurel St. tel 650-330-6730 menlopark.gov

From: Thornburg, Jennifer@DOC [mailto:Jennifer.Thornburg@conservation.ca.gov]

Sent: Tuesday, December 13, 2022 11:10 AM

To: Smith, Tom A <tasmith@menlopark.org>; Frost, Erik@DOC <Erik.Frost@conservation.ca.gov>

Cc: Chow, Deanna M < <u>DMChow@menlopark.org</u>>; Chan, Calvin < <u>CChan@menlopark.org</u>>; Sung Kwon < <u>skwon@m-group.us</u>>; Geoff Bradley < <u>GBradley@m-group.us</u>>; Olson, Brian@DOC < <u>Brian.Olson@conservation.ca.gov</u>>; Asher Kohn

<akohn@m-group.us>; Turner, Christopher R <<u>CRTurner@menlopark.org</u>> **Subject:** RE: City of Menlo Park - Draft General Plan Safety Element Review

CAUTION: This email originated from outside of the organization. Unless you recognize the sender's email address and know the content is safe, DO NOT click links, open attachments or reply.

Good morning, Tom -

We will certainly accept an electronic copy of your draft Safety Element, and any instructions or communications that might go with that.

Feel free to upload those to our Box.com intake for essential facility reviews, using this link:

https://www.conservation.ca.gov/cgs/upload-school

Please also name your files to indicate this is a draft Safety Element, so that we can recognize it and route it expeditiously.

Let me know if you need anything further.

Regards,

- Jennifer



Jennifer Thornburg

Senior Engineering Geologist | California Geological Survey

California Department of Conservation

715 P Street, MS 19-01, Sacramento, CA 95814

Cell: (916) 639-6899

E: jennifer.thornburg@conservation.ca.gov



CONFIDENTIALITY NOTICE: This communication with its contents may contain confidential and/or legally privileged information. It is solely for the use of the intended recipient(s). Unauthorized interception, review, use or disclosure is prohibited and may violate applicable laws including the Electronic Communications Privacy Act. If you are not the intended recipient, please contact the sender and destroy all copies of the communication.

From: Smith, Tom A < tasmith@menlopark.org> Sent: Tuesday, December 13, 2022 8:54 AM

To: Thornburg, Jennifer@DOC < <u>Jennifer.Thornburg@conservation.ca.gov</u>>; Olson, Brian@DOC

<Brian.Olson@conservation.ca.gov>

Cc: Chow, Deanna M < <u>DMChow@menlopark.org</u>>; Chan, Calvin < <u>CChan@menlopark.org</u>>; Sung Kwon < <u>skwon@m-group.us</u>>; Geoff Bradley < <u>GBradley@m-group.us</u>>; Asher Kohn < <u>akohn@m-group.us</u>>; Turner, Christopher R < <u>CRTurner@menlopark.org</u>>

Subject: City of Menlo Park - Draft General Plan Safety Element Review

Good morning Jennifer and Brian,

The City of Menlo Park prepared an updated draft Safety Element of its General Plan and released it for public review yesterday, December 12. Would you be able to let us know if the Department of Conservation would accept an electronic copy of the draft Safety Element for review, or if we need to provide a mailed paper copy?

If there are any instructions regarding to whom or where we need to send the document, we would appreciate your guidance in helping to make sure we address this requirement.

Thank you, Tom Smith



Tom A. Smith Principal Planner City Hall - 1st Floor 701 Laurel St. tel 650-330-6730 menlopark.gov

From: Lynne Bramlett [mailto:lynne.e.bramlett@gmail.com]

Sent: Wednesday, December 21, 2022 2:06 AM **To:** _CCIN <city.council@menlopark.gov>

Cc: Lynne Bramlett < lynne.e.bramlett@gmail.com>

Subject: Disappointment with Safety & Environmental Justice Elements

CAUTION: This email originated from outside of the organization. Unless you recognize the sender's email address and know the content is safe, DO NOT click links, open attachments or reply.

Dear City Council,

I am out of the country and unable to attend your Dec 22 meeting to collect input on the Housing, Safety and Environmental Justice Elements.

Today, I write briefly to share my extreme disappointment with the limited public process for the Safety and Environmental Justice Elements. These should have received equal treatment with the Housing Element and all three presented in draft versions together, especially before approving Willow Village. The Safety and Environmental Justice had basically one public meeting (described as the Aug 26, 2021 one) with a public

audience mostly consisting of residents from Belle Haven. While a very important audience, especially for the EJ element, I did not consider it representative of the entire City. The surveys conducted by Climate Resilience Communities, an outside group, was limited in scope. As I understand the requirements of SB 1000, the environmental justice element is supposed to include deep and significant public engagement -- led by the community most impacted! The Safety and EJ elements also needed input from expert opinions. The Safety Element continued to skirt the major risk from the Hayward fault eruption. Council heard about this risk, in the form of the "HayWired Scenario" at a May 8, 2018 Study Session.

I have concerns about the contents of both the Safety and Environmental Justice Elements. Unfortunately, I don't have time to comment in detail until after my return, which may be too late for your approval process. I am concerned too that these plans have a high likelihood of not being put into operation. The 2013 Safety Element goals were mostly not operationalized. Meaning, we had a plan that wasn't actually implemented. Ditto the 2016 Local Hazard Mitigation Plan annex. The State requires yearly progress updates for ALL General Plan Elements -- not just the Housing Element. Can we start to follow State requirements for meaningful yearly reporting for ALL elements? The Open Space, Noise. Conservation Elements also need an at least public reporting process. You made a policy decision (thank you) requiring yearly updates for the 2021 Local Hazard Mitigation Plan Annex. Please do the same for the City's complete suite of General Plan Elements.

Requests:

- 1. Please make a policy decision requiring the City to follow State law by providing <u>yearly updates for all General plan elements?</u> That would start to build in annual reporting and a way that Council and the public would have at least one yearly opportunity to stay informed.
- 2. Consider the City of Berkeley's example in the form of their <u>Citizen Participation Element</u>. I think you will need to build in policy changes for the City of Menlo Park to start having meaningful public engagement for major planning efforts. This is a great idea for the future.
- 3. Form a Blue Ribbon Commission, with a specific charter and work plan, focused on examining the City's planning efforts and then making a report to Council with recommendations.

Lynne Bramlett

From: Karen Williams [mailto:karenwilliams94025@att.net]

Sent: Tuesday, January 31, 2023 4:30 PM To: _CCIN <city.council@menlopark.gov> Subject: Environmental justice element

CAUTION: This email originated from outside of the organization. Unless you recognize the sender's email address and know the content is safe, DO NOT click links, open attachments or reply.

I support rent control new housing, language culturally assistance for just cause relocation I support CRC

----- Forwarded message -----

From: Lynne Bramlett < lynne.e.bramlett@gmail.com >

Date: Sun, Feb 26, 2023, 12:45 PM

Subject: Prioritizing a Disaster Prepared Community -- Extensive Input into Safety Element -- Resending

To: <city.council@menlopark.gov>

Cc: Lynne Bramlett < lynne.e.bramlett@gmail.com>

Hello Council,

At your Feb 23 Emergency Meeting many members of the public expressed deep concerns about the City's response to the extended power outage situation and the prior one to the flooding in January. Better communication was frequently stressed along with a plan to reach the most vulnerable. Planning needs to be done BEFORE the disaster. Community-based groups want the City to follow the FEMA guidelines for a proactive Whole Community preparedness approach. Government efforts alone won't be nearly enough and the reactive approach is completely inadequate. I agree completely with the public's comments. A few mentioned earthquakes so I will link to the May 8, 2018 Study Session on the HayWired Scenario. That session included the direct warning of possible risk of litigation should enough people find out that the City could have done more to prepare this disaster, but did not act. Yet, following the scary briefing I only heard the then Mayor's general advice related to personal go bags. I'm interested in action to reduce the risk of loss of life, injury and damage to property. We also want to quickly rebuild after a disaster. However, I point out that the risk of litigation is real and, possibly getting increased, because more people are realizing that he City isn't doing enough. However, if we start acting to do what's recommended, I believe the risk goes way down.

I am sending my input into the Safety Element because I did not see my post on CCIN. I have fixed a few typos. Otherwise, the input is the same. The knowledge of what we should be doing exists in terms of FEMA and disaster/emergency managers recommendations. We also have the NFPA 1600 standards for emergency/disaster management programs, which include the requirement of an Advisory Committee. We need a collaborative model that follows evidence-based practices.

Safety_Element_V23.pdf

Lynne Bramlett
Organizing Member & President, MPC Ready
https://mpcready.org/
650-380-3028

To: City Council of Menlo Park

From: Lynne Bramlett

Re: 2023-31 DRAFT Safety Element Public Input

Date: February 21, 2023

Dear Mayor Wolosin, Members of the City Council, City Manager and Senior Staff,

I am writing to express my suggestions into the nature and scope of the draft 2023 Safety Element, and the public outreach and engagement process.

The Safety Element warrants a comprehensive update. The current draft is little changed from 2013. Resident volunteers would like to be part of a work team process that I suggest below.

Recommendations:

As soon as possible, set up a work group meeting between selected City Staff and consultants working on the Safety Element, Climate Resilient Communities and Belle Haven Action, MPC Ready, and residents who have submitted detailed input into the Safety Element and/or Reimagining Public Safety Initiative. Also invite the Police Chief, Fire Marshall, and a representative from the San Mateo County Office of Emergency Management. The team would review guidelines from the Calif. Office of Planning and Research and some best practice examples. They would discuss and review input received to date and identify any needed maps, studies or other documentation needed to lend scientific credibility and authority. The work team should also establish an outreach and engagement strategy across various groups. They could divide up the work of reaching: the business and faith community, schools, nonprofits and community groups and neighborhood associations.

The Safety Element also needs a focused implementation plan.

At minimum, I believe the following is needed:

- **Make the Safety Element a standalone element**. Separate out (and later update) the unchanged 2013 Noise, and Open Space and Conservation Elements.
- Follow OPR Guidelines for Policy Language. As the OPR General Plan Guidelines, 2017, states: As policy priorities are established, formulating strong policy is a key first step. For example, rather than "consider implementing" use the work "implement." also instead of using the phrase, "consider the development of," use "develop and implement." Additionally, to create more accountable policy language use "priority on" rather than "emphasis on" to highlight policy areas of particular focus.
- Make the document more useful as a planning-through-implementation document. Put useful context before grouped policies, programs and actions. I would start with a definition of the hazard and then supply concisely written Existing Conditions context applicable to Menlo Park. See the Town of Portola Valley example. The Existing Conditions information should be supported with footnote references to current reports, mapping tools, etc. from reputable sources. The reader needs the context to evaluate the proposed policies and programs, and make suggestions. Put the most important information first. Put more in an Appendix section, such as definitions. Add a short set of Objectives for policies, programs and/or actions.
- Add a table that lists all maps that Menlo Park has developed.
- On the cover, list a Senior Staff Member contact for the Safety Element and contact information. Supply a Project team and remove the 2013 Acknowledgements.

• **Include a summary of the Safety Element public outreach process.** Include a table with public meetings, their dates and the number of attendees.

Background

Much has changed since 2013 when the original Safety Element was developed and when Menlo Park started the process of outsourcing its disaster preparedness through response. The Safety Element should incorporate evidence-based practices. Global climate change is increasing the severity and frequency of disasters, as is also the City's higher density development.

Fortunately, the City Council agreed (June 2022) to add a new staff position dedicated to Emergency/Disaster Preparedness. Experts advise a senior leader, reporting into the City Manager or the governing body. A dedicated senior role reduces the possibility of this new role being pulled into various "special projects" for other department managers.

In parallel, the Fire District plans to establish a new Community Resilience Unit, which will include a Community Volunteer Coordinator. The Fire District's leadership represents a foundation pillar for Menlo Park's synergistic efforts to improve disaster resilience.

Suggestions for Revision of Policies, Programs and Actions

I would slightly revise the original goal and then add six objectives to group the polices, programs and actions. The original goal had text following it that suggests the objectives. Anything in green font is the original. My suggestions are in red.

Safety Element Goal: Assure a Prioritize a disaster prepared and safe community

ELEMENT OBJECTIVES: The policies, programs and actions of the Disaster Preparedness and Safety Element are intended to achieve the following six objectives:

- 1. Establish and implement an effective disaster preparedness through recovery program that anticipates the potential for disasters, and incorporates community-based disaster preparedness and response planning involving businesses, non-government organizations, faith community, schools and neighborhoods.
- 2. Plan for and regulate the uses of land to minimize exposure to hazards from either natural or human-related causes and to contribute to a disaster resilience community.
- 3. Reduce the potential for loss of life, injury, economic damage, and displacement resulting from earthquakes and associated hazards.
- 4. Reduce the potential for loss of life, injury, economic damage and displacement resulting from urban and wildland-urban interface fire, and associated hazards.
- 5. Reduce the potential for loss of life, injury, economic damage and displacement resulting from flooding, and associated hazards.
- 6. Provide public safety services of the highest quality.

POLICIES, PROGRAMS AND ACTIONS

Disaster Preparedness

Table 1: Safety Element Implementation			
Draft Safety Element Page	Reference	Recommended Modifications	
New	Policy: Implementation	Establish a specific work-team process focused on systematic implementation of the Safety Element Goals, Objectives, Policies, Programs and Actions	
New	Program: Yearly Progress Report & Work Plan	Work team to review Safety Element policies, programs and actions and then develop a yearly progress report and work plan for review by the City Council. Team to include representatives from the Menlo Park Fire Protection District, City Staff, City Advisory Committees, community stakeholder groups, schools, businesses and the faith community. Additional agencies to be consulted in developing the Action Plan include: utility providers, adjacent communities, San Mateo County Health and Department of Emergency Management, emergency operations personnel and large landowners.	
New	Program: Planning Fellowships & Student Interns	Partner with local educational institutions to bolster inhouse Safety Element implementation capacity, and to help empower the next generation of planning, by providing students and young professionals with valuable learn-by-doing experiences.	
39	Program S1.P Coordinate the General Plan with City Emergency Planning Efforts	Work team to help Implement and coordinate the review of the Safety element with other General Plan elements and City emergency plans, the Local Hazard Mitigation Plan (LHMP) and Emergency Operations Plan (EOP), and make recommendations for necessary revisions needed for internal consistency between plans.	
37	Program S1.A Link Revise the City's Housing and Safety Elements concurrently.	Work team continue to review and make recommendations to City Council to revise the Safety Element, as necessary, concurrently with updates to the General Plan Housing Element whenever new state guidelines from on new data or evidence related to prevention of natural and human hazards becomes available.	
37	Program S1.B: Maintain Up-to- Date Hazard Maps and Databases.	Maintain and publish at the City's website links to Menlo Park developed databases and maps of geologic and other hazards to identify areas prone to hazards. Use for planning purposes on an on-going basis concurrently with updates to the General Plan Housing Element.	
32	Policy S1.13: Mitigation and Disaster Recovery Funding	Work team to identify ways to maximize-opportunities to secure federal funding for mitigation and disaster recovery projects. This could include inter-jurisdictional cooperations.	

Table 2: Role of Residents in Community Resilience			
Draft Safety Element Page	Reference	Recommended Modifications	
New	Policy: Community Disaster Preparedness Partnership	Establish a community disaster preparedness partnership across residents, businesses, schools, faith community, nonprofits and other relevant stakeholder groups.	
New	Policy: Disaster Preparedness Advisory Committee	Establish a Disaster Preparedness Advisory Committee. See Town of Portola Valley example.	
New	Program: Volunteer Engagement and Experience	Establish a program designed to increase the number of residents volunteering to advance public safety and disaster preparedness. Provide project options, from "do it in a day" to long-term ones. For example, able-bodied residents can be asked to help keep neighborhood storm drains clear. Annually recognize and reward residents volunteering at a yearly event.	
New	Action: Help Residents Acquire supplies	Encourage the acquisition of needed supplies, such as safety googles, vests, contractor's broom, canvas/leather gloves, rain boots and water proof pants, etc.	
New	Policy: Neighborhood Communication Training	Work collaboratively with neighborhood-level disaster preparedness organizations (i.e. HAM/FRS, CERT, MPC Ready) to help neighborhoods add proficiency in amateur radio communication skills.	
New	Program: FRS and HAM radio acquisition	Publish the channels that residents should use as back-ups when power or the internet is down. Offer "loans" or give FRS/HAM radios to those part of an effort focused on helping to build a neighborhood-level communication network. Help train and supply radios, as needed, where the cost would otherwise prohibit participation.	
New	Action: Monitor CCIN	Track, compile and make recommendations to City Council about residents' disaster preparedness and safety- related concerns and ideas posted to CCIN.	

Table 3: Neighborhood-level Disaster Preparedness			
Draft Safety Element Page	Reference	Recommended Modifications	
New	Policy: Community- preparedness Support	Work collaboratively with the Fire District and community-based groups to support and extend efforts to provide education, emergency/disaster preparedness training and supplies to the community to support neighborhood-level disaster preparedness.	
New	Policy: Support Neighborhood- level Efforts	Support organized efforts, such as Neighborhood Watch, CERT and from MPC Ready, that help neighbors build social connections, reduce the potential for crime, and build household and neighborhood-level disaster preparedness.	
New	Program: Increase Prepared Neighborhoods	Work collaboratively with community-based groups, and neighborhood associations, to organize disaster preparedness and other training activities on a block-by-block or neighborhood-by-neighborhood basis. Highlight prepared neighborhoods at the City's website. Help Fire District and community-based groups to organize more. Help establish central assembly point locations within each neighborhood for aid and information exchanges.	
New	Program: Household Readiness	Support and extend community-based efforts to increase number of households prepared with 7-14 days of emergency supplies. Establish a program designed to help all income levels get household ready.	
New	Policy: Neighborhood Disaster supply caches	Establish a program designed to establish community-based and neighborhood-maintained disaster supplies caches that may be used by residents during the first days immediately after a disaster until such time as City services become available.	
New	Action: Adopt a Storm Drain	Work with Fire District and neighborhood-level disaster preparedness organizations to establish an "Adopt a Storm drain" program designed to proactively keep drains clear of debris. Drains to be adopted by "organized neighborhoods."	
New	Program: Neighborhood Training	Work collaboratively with neighborhood-level disaster preparedness organizations (i.e., CERT and MPC Ready) to train neighbors to lay sandbags, clear drains, identify and report issues and hazards, and monitor social media platforms for neighbors in need of help.	

Table 4: City's Role in Leadership and Coordination			
Draft Safety Element Page	Reference	Recommended Modifications	
New	Policy: City's Leadership & Coordination	Ensure that the city provides leadership and coordination of the private sector, public institutions and other public bodies in emergency and disaster preparedness through recovery planning.	
31	Policy S1.4: Inter- Jurisdictional Cooperation	Continue to Support and help to improve interjurisdictional collaboration, communication, cooperation and coordination with regard to public safety concerns related to natural hazards disaster preparedness, mitigation, response and mitigation. recovery.	
36	Policy S1.35: Disaster Preparedness Planning	Ensure Prioritize collaborative disaster preparedness planning across the whole community in cooperation with other public agencies and appropriate public-interest organizations. Encourage and support residents to organize in volunteer response groups AND neighborhood-level disaster preparedness efforts. Collaborate with all related Public Safety Agencies, and community-based groups, for a coordinated response.	
New	Program: Collaborative Plan Development and Updates	Lead a collaborative "whole community" planning approach to update City's Emergency Operations Plan. Include the roles and responsibilities for the stakeholders in the EOP, and in subsequent relevant plans. Also establish an action plan to develop other plans, such as the Pre-Disaster Recovery Plan, Continuity of Government/Continuity of Operations, Threats, Hazards, Risk Identification and Stakeholder Preparedness Review. (THIRA). Representatives to include: community-based organizations, Fire District, schools, businesses, non-profits, Red Cross and other relevant stakeholders.	
New	Action: Annual Report: State of Disaster Preparedness	Prepare an annual report, in conjunction with the Fire District, and relevant non-government organizations active in disasters, on the state of disaster preparedness in Menlo Park.	
New	Action: Translations	Increase translational services at public meetings.	
New	Program: Collaborative Mitigation and Response Planning	Promote collaborative mitigation and response planning with neighboring jurisdictions, other agencies, nonprofit organizations, businesses and industries, educational institutions, and residents.	
37	Program S1.G Share Hazard Data with Other Agencies	Participate in a cooperative countywide program known as, under the direction of, to pool natural hazard data developed through special studies or via the project review process and continue to update and implement the Local Hazard Mitigation Plan.	

Table 5: City Employee Preparedness			
Draft Safety Element Page	Reference	Recommended Modifications	
New	Policy: Employee Preparedness	Encourage, motivate and help ensure City employees get individually and household prepared for disasters.	
New	Program: Preparedness Incentives	Devise a program helping employees to acquire 7-14 days of shelter-in-place supplies of water, food, medicine, and other necessities for each household member, including pets. Also support the ability of all able-bodied City employees to purchase a set of supplies and tools useful in their role as Disaster Service Workers. Items to include: contractor's broom, weather or canvas/leather gloves, hard hat, safety googles, safety vests, a paddle for moving water, and okay/help sign for windows.	
New	Action: Disaster Service Worker Training	Yearly review with City staff, at a public meeting attended by representation from the County Department of Emergency Management and the Fire District, employee duties and expectations as disaster service workers following a disaster.	
New	Program: Menlo Park CERT Response Team	Promote CERT training. Request that the Fire District provide CERT Training to City employees and provide incentives for participation. Hold post-training drills and other activities designed to create a trained and ready Menlo Park employee and resident CERT team with disaster response deployment protocols.	
New	Program: FRS/HAM Integration	Encourage employee training in the use of hand-held radios and the acquiring of the HAM radio license. Encourage employees, especially those living in Menlo Park, to help support the building of neighborhood-level communication response protocols following a disaster.	
New	Action: Financial Preparedness	Hold training sessions focused on disaster financial preparedness for City staff. Expand program to invite community members.	

Table 6: Public Information and Warning Systems			
Draft Safety Element Page	Reference	Recommended modifications	
36	Policy S1:37: Emergency Notification System	Continue to support and improve on the Emergency Notification System for disaster Information release in emergencies. Maintain official communication updates to the city website and communication outlets (e.g., SMC Alerts and social media channels).	
New	Program: SMC Alert Educational Campaign	Establish a program designed to achieve 70% or higher Menlo Park resident enrollment in SMC Alert.	
36	Policy S1.40: Public Health	Collaborate with County health services (and other health services as appropriate) on communication and mitigation/adaptation strategies during public health crises, such as communicable and infectious diseases.	
39	Program S.1R Public Communication	Develop communication protocols for disseminating information to the Menlo Park Community, including public-facing businesses (such as retail and restaurants) and congregative living facilities during public health crises.	
New	Program: Reaching Vulnerable Populations	Establish clear plans and protocols for alerting the more vulnerable members of the Menlo Park community. Work with elected officials, other jurisdictions, and community members to develop prescribed message templates to expedite release. Plan to include communications in Spanish, Mandarin and other languages spoken by population segments. Plan to include methods of reaching those without the internet or mobile devices, the hearing and visual impaired, etc. Establish who has authority to send alert notifications.	
New	Program: Test City's emergency notification systems	Regularly test the City's 911 and other systems to identify capacity issues. Determine if all public safety answering points (i.e., 911, 211, etc.) are integrated to handle surges in call volume. Determine staffing requirements and establish a staffing plan. Include stresses on emergency communication systems in disaster exercise planning.	
New	Program: Reliable amateur communications protocols	Work with Fire District, neighborhood-level disaster preparedness organizations (i.e., MPC Ready), and the HAM/FRS amateur radio community to develop, and regularly test and practice, neighborhood-level protocols designed to quickly relay accurate information about block and neighborhood conditions to the City's designated contact point.	

Table 7: City's Role in Public Education			
Draft Safety Element Page	Reference	Recommended Modifications	
New	Policy: Public Education Programs	Work collaboratively with the Fire District, and relevant community-based organizations, to sponsor and support comprehensive <u>public education programs</u> for emergency and disaster preparedness.	
39	Program S1.Q Senior Outreach	Develop disaster preparedness outreach and education for sensitive populations including persons with disabilities and older adults. Engagement should include prevention, shelter- in-place and evacuation plans. Special care should be given to engage individuals who require in-home support.	
New	Program: Information to new tenants and homeowners	Explore possible programs that would enable, encourage or require new landlords, property managers and realtors to provide information to new tenants and ne homeowners about emergency and disaster preparedness, evacuation routes and home safety.	
New	Program: Expanded Website Information	Expand public awareness of specific hazards and risks by making available all relevant information in easily understandable and downloadable form. Information to include maps and reports on various hazards, information on vulnerability and risk reduction techniques, evacuation routes, emergency services and information on financial and technical assistance resources.	
New	Program: Expanded Outreach	Provide emergency and disaster preparedness information to residents through libraries, the city website, social media, radio and other locations.	
36	Policy S1.36: Community Preparedness	Collaborate with Fire District, the County's Department of Emergency Management, and community stakeholder groups to Encourage improved safety programs for schools, institutions and industries to promote greater public awareness of all types of hazards and appropriate response and support the San Mateo County Department of Emergency Management in its efforts to promote Office of Emergency Management program on emergency disaster preparedness.	
39	Program S1.0 Encourage Disaster Drills in Schools	Coordinate Collaborate with the Fire District, to encourage school districts in and local private schools-to-conducting disaster drills in schools, augmented with a community awareness campaign on how, when and where children are to be reunited with their parents.	
New	Action: Children and Youth Education	Work with Fire District to offer age-appropriate education and training programs related to teaching children and youth how to better prepare for disasters and emergencies, such as how to size up the safety of a scene, use a rope ladder to evacuate a multi-story building, etc.	

Tabl	e 8: At-Risk	and Special Needs Communities
Draft Safety Element Page	Reference	Recommended modifications
39	Program S1.U Emergency Preparedness for Sensitive Populations	Review and improve Develop disaster response capabilities, recovery operations and evacuation planning and recovery capabilities to protect and meet the needs of all members of the community, especially the most vulnerable and disadvantaged. for sensitive populations in the event of earthquake or other disaster.
New	Program: Special needs populations	Work with community-based organizations, and non-profits, to establish programs focused on the safety of special needs populations, including those with access and functional needs, mobility issues, those lacking personal transportation (car, scooter or bike) and electronic devices and access to the internet, and the low-income and unhoused populations.
New	Policy: Completeness of Support for Special Populations	Ensure completeness and availability of identified emergency/disaster supplies and resources and resources to all segments of the population, focusing especially on the most vulnerable. Include possible needs for temporary shelter or housing, and items such as medical supplies and services, generators, pumps, sandbags, road and storm drain clearing and communication facilities.
New	Policy: Outreach to Limited English Proficiency Speakers	Ensure that all outreach and educational materials be available in Spanish, and in other languages needed to reach population segments with limited English language proficiency.
New	Policy: Unhoused Safety	Work with County Public Health and other local government agencies, non-profits, and community-based organizations to devise plans focused on helping to protect the unhoused population in Menlo Park from emergencies and disasters.
New	Program: Baseline Assessment of Disaster Readiness	Using FEMA recommended guidelines, work with community-based organizations and other volunteers to conduct a baseline assessment of disaster readiness, paying particular attention to gathering information on the most vulnerable.
New	Program: Financial Assistance to Reduce Risk	Identify or develop programs to provide financial incentives or assistance to low-income households for fire, earthquake and flooding home hardening, and other measures to reduce risk.
New	Policy: Post Disaster Housing Security	Prioritize assisting low-income households and renters to be able to remain in their housing following a disaster.

Table 9: City's Role in Response		
Draft Safety Element Page	Reference	Recommended Modifications
New	Policy: Staff Training	City departments shall conduct an appropriate level of staff training addressing emergency/disaster readiness, evacuation routes, first aid, staging areas and procedures, continuity of services, and response and recovery operations
New	Action: Whole Community Response Training	Encourage and support coordinated response training between local and regional police, fire and public health agencies in preparation for natural and human-made disasters. Incorporate CERTs.
New	Program: Disaster Response Training	Work collaboratively with the Fire District, and relevant community-based organizations, to educate and train residents in how to respond to emergency and disaster situations in their neighborhoods.
New	Program: Community Exercises	Conduct community-facing drills, simulations and exercises to enhance disaster preparedness and build local capacity to better respond to impacts resulting from known hazards
New	Program: Plan testing	Test, maintain and revise the City's disaster response plan(s) consistent with California Standardized Emergency Management System (SEMS). Establish clear coordination of roles and expectations across the County Department of Emergency Services, County Public Health, Fire District, neighboring jurisdictions, local school districts and schools, trained volunteers from relevant community-based organizations and other agencies.
New	Policy: Reduce Post Disaster Damage	Establish and maintain a rapid plan to safely reduce potential post-disaster damage, and to rapidly access damage. Formulate and adopt damage assessment protocols and train appropriate inspection personnel, and volunteers, to implement these protocols.
New	Program: Volunteer Force	Establish a rapid way to call up, train and deploy a volunteer force willing to help clear storm drains, safely remove debris, staff sandbag distribution centers, monitor creek water levels, and help with others related tasks before or following winter storms. Volunteer force could also be deployed to assist those requiring aid, such as by delivering sandbags or other supplies. CERTs, volunteers with community-based organizations, and willing residents the foundation of this program. Supplement with a plan for spontaneous volunteers who want to help. Police Chief or another designated City authority to work with volunteers.

Table 10: Evacuation Routes & Emergency Assembly Points		
Draft Safety Element Page	Reference	Recommended modifications
36	Policy S1.338: Emergency Connectors and Evacuation routes	Maintain Establish a system of emergency connectors and evacuation routes as part of the City's disaster planning. and evaluate their capacity, safety and viability under a range of disaster and emergency scenarios.
New	Policy: Publicize evacuation routes	Designate and publicize evacuation routes and emergency service locations (hospitals, fire stations, etc.) within the city and sub region. Include existing City pathways and other pedestrian rights-of-ways and bike routes in the published designated evacuation route map. Prioritize undergrounding of utilities for designated routes, unless that would make the route less safe.
New	Policy: Establish Emergency Assembly Points	Work with community-based organizations, and the Fire District, to establish and publish a series of marked Emergency Assembly Points.

Т	Table 11: Pre-Disaster Recovery Planning		
Draft Safety Element Page	Reference	Recommended Modifications	
New	Policy: Post Disaster Recovery Planning	Establish pre-event planning for post-disaster recovery as an integral element of the disaster preparedness program of the City Council and each of the City Departments.	
New	Program: Continuity of City Government	Provide for the continuation of City government and services following a major disaster. Establish plans, including such aspects as emergency supplies, sufficient to carry out assigned disaster responsibilities.	
New	Action: Decision- making structure	Outline a structure and process for decision-and policy-making, involving elected officials and other relevant advisory commissions and committees. Specify roles, priorities and responsibilities of the various departments within the City Organization. At least yearly, review and/or practice the established process and protocols via simulations and/or drills.	

New	Action: Disaster Recovery Plan	Prepare a basic disaster recovery plan that outlines the major issues and tasks that are likely to be the key elements of community recovery. Examine issues such as debris removal, provision of shelter, interim housing, restoration of services, interim business resumption facilities, protection of key resources including historic ones, standards for replacement of structures located in hazardous areas and/or posing hazards, and restoring neighborhood and community character.
New	Action: Integrate community into Recovery Plan	Integrate recovery planning as an element of the community-based disaster response plan. Identify possible roles for community organizations, business, faith community, schools and neighborhoods in the recovery process.
New	Policy: Post Disaster Interim Housing Strategy	Establish a post-disaster interim housing strategy.
New	Program: Keep Residents Housed	Work with City Officials, the Red Cross and a coalition of stakeholders to develop a realistic post disaster housing recovery plan focused on keeping residents in Menlo Park after a major disaster. Plan needs to include temporary shelters while quickly enabling building owners to make repairs. Plan to focus on increasing the ability of residents to a) shelter in their homes or with a neighbor, b) in temporary locations (such as mobile housing sites) near where they live, or with a Menlo Park resident willing to temporarily house displaced residents. These efforts should be supplemented by Red Cross-led shelter locations. Program to include public education about the reality of life in a shelter (i.e., there are rules and typically they do not take pets) and the desirability of being prepared to shelter at home or in one's backyard until services are restored.
New	Action: Shelter Location Communication Plan	Prepare a pre-need communication plan designed to quickly publish locations of temporary and Red Cross shelters.

Land Use to Promote Resilience

Table 12:	Emergency	Vehicle Access & Fire Flow (Water)
Draft Safety Element Page	Reference	Recommended Modifications
32	Policy S1.11: Visibility and Access to Address Safety Concerns	Require that development be designed to permit maximum visibility and access to law enforcement, ambulance, and fire control vehicles consistent with privacy and other design considerations.
36	Policy S1.39: Emergency Vehicle Access	Require that all private roads be designed to allow access for emergency vehicles as a prerequisite to the granting of permits and approvals for construction.
New	Program: Public Notice: Insufficient Emergency Routes	Publicly disclose new development locations without sufficient emergency route access or capacity. Work with residents to develop plans designed to help mitigate for their risk. Ensure all are aware of their Zonehaven zone, and registered with SMC Alert and other alert systems.
New	Policy: Fire District Response Time	Ensure that new roadways are developed in accordance with Fire District adopted response time standards for emergency vehicle access. Publish these standards at City's website. Update Municipal Code as needed.
New	Program: Development Access to Emergency Vehicles	In all new development, require access to be provided in accordance with Fire District adopted response time standards for emergency vehicle access, including adequate widths, turning radii, hard standing areas, and vertical clearance.
New	Program: Widen Critical Right of Ways	Develop a plan to widen critical rights-of-ways that do not provide adequate clearance for emergency vehicles. For areas that are not feasibly accessible to emergency vehicles, develop a contingency plan for reaching and evacuating people in need of treatment.
New	Policy: Water Supplies and Fire Flow	Require adequate water supply and fire flow throughout the city to meet fire demand during times of peak domestic water demand through a cooperative relationship with the local water districts serving Menlo Park.
New	Policy: Higher Water Flow	Require Fire District approval for larger housing projects that require higher water fire flow demands on water infrastructure. Ensure needed mitigation efforts are incorporated into project design, and adhered to in the implementation.
New	Policy: Traffic Calming Devices & Emergency Vehicles	Require usage of Fire District approved traffic calming devices on non-primary Fire District response routes only.

Table 13: Location of New Development		
Draft Safety Element Page	Reference	Recommended Modifications
31	Policy S1: Location of Future Development	Permit development only in those areas where potential danger to the health, safety and welfare of the residents of the community can be adequately mitigated to moderate or below levels, as detailed in the City's risk classification chart.
33	Policy S1.14: Geotechnical Studies	Continue to require site-specific geologic and geotechnical studies, from certified engineering geologists or other qualified professionals, for land development or construction projects subject to geologic hazards, including fault rupture, severe ground shaking, liquefaction. Landslides and collapsible or expansive soils in areas of potential land instability as shown on the State and/or other local geologic hazard maps or identified through other means.
33	Policy S1.15: Potential Land Instability	Prohibit development in areas of potential land instability identified on State and/or local geologic hazard maps, or identified through other means, unless a geologic investigation by a qualified geologist demonstrates hazards can be mitigated to a moderate or below acceptable level as defined by the State of California in and/also consistent with any applicable State and local standard and requirement such as
New	Program: EIR Workshops	Hold public workshops on the Environmental Impact Report process, designed to educate the public on the process and procedure required by law and how to make effective comments.
37	Program S1.D Require Early Investigation of potential Hazard Conditions	Require that potential geologic, seismic, soils and/or hydrological problems confronting public or private development be thoroughly investigated at the earliest states of the design process, and that these topics be comprehensively evaluated in the environmental review process by technical experts.
31	Policy S1.3: Hazard Data and Standards.	Integrate hazard data (food, earthquake, sea level rise, etc.) from and risk evaluations that follow criteria into the development review process and maintain, develop and adopt up-to-date FEMA standards, such as, and to reduce the level of risk from natural and human caused hazards for all land uses.
New	Action: Risk Assessment Chart	Develop, maintain, and update a risk assessment chart, with any necessary references to State statues, and include it in the Safety Element.

37	Program S1.E	Modify the Zoning Ordinances as needed when new
	Modify the	information on natural hazards becomes available from
	Zoning and	, and to provide for hazard reduction
	Subdivision	measures such asas part of the design
	Ordinances as	criteria for development review. Review the Subdivision
	Needed to	Ordinance (No:) and modify as needed to
	Address Hazard	include hazard reduction in the process of dividing land
	Mitigation	for development.
37	Program S1.B:	Maintain databases and maps of geologic and other
	Maintain-Up-	hazards, and post links to these at the City's website, to
	to-Date Hazard	identify areas prone to hazards for planning purposes on
	Maps and	an on-going basis concurrently with updates to the
	Databases.	General Plan Housing Element.
31	Policy S1.5:	Require that all new habitable structures incorporate
	New Habitable	adequate hazard mitigation measures as detailed in
	Structures	to reduce identified risks from natural
		and human-caused hazards.

Tab	Table 14: Long-Range Hazard Considerations		
Draft Safety Element Page	Reference	Recommended Modifications	
New	Policy: Adequate Mitigation Measures	Periodically review trends and projections of future fire, flood and earthquake risk and corresponding hazard risk reduction capabilities to ensure that mitigation measures are adequate.	
New	Program: Review ConnectMenlo	Conduct an objective outside review of the ConnectMenlo Program-level EIR and zoning ordinances to determine if new information on hazards and risks warrants additional mitigation measures.	
New	Policy: Climate Change Trends	Incorporate forecasted impacts from climate change into trends and projections of future risks and consideration of policies to address identified risk.	
New	Program: National Policy and NFPA 1600 Review	Periodically review national policy and National Fire Protection Association NFPA 1600 standards for all hazards disaster/emergency management and business continuity programs and make relevant updates to the City's disaster/emergency preparedness efforts.	
New	Program: Update Risk Assessment Tool	Using best available data and tools, update the flood, fire and earthquake risk assessment regularly to account for climate change or other factors, and alert public and private landowners in future high-risk areas regarding changes in hazard severity or risk levels	
New	Program: Avoid Expansion in High-Risk Areas	Avoid significant expansion of new development, critical facilities, and infrastructure in areas subject to extreme threat or high risk from fires, flooding and/or earthquake-related risk unless all feasible risk reduction measures have been incorporated into project designs or conditions of approval	

Tabl	e 15: Public	Utilities & Critical Infrastructure
Draft Safety Element Page	Reference	Recommended Modifications
New	Policy: Strengthen Utilities	Promote the strengthening of planned utilities, the retrofit and rehabilitation of existing weak structures and lifeline utilities, and the relocation or strengthening of certain critical facilities to increase public safety and minimize potential damage from seismic and geological hazards.
31	Policy S1.2: Location of Public Improvements	Avoid Prohibit locating new public improvements, utilities and waste water treatment facilities in Menlo Park areas with identified flood, geologic and/or soil hazards to avoid any extraordinary maintenance and operating expenses, and risk to public health. When the location of public improvements utility is already there, establish and enforce effective mitigation measures.
32	Policy S1.6: Design and Location of Utilities	Monitor appropriate location, design, construction, maintenance and inspection standards for utility systems traversing hazard areas within the city limits. This would include evaluating and upgrading outdated systems and infrastructure, integrating green infrastructure as much as practical, coordinating with the State Public Utilities Commission and location new utility systems away from potential hazard areas.
37	Program S1.F Work with the Public utilities Commission	Work with the California Public Utilities Commission to require public utilities to apply the policies in this element to the planning and operation of their facilities, and to coordinate their activities with local planning agencies.
36	Policy S1.33: Location of Critical Facilities	Locate Menlo Park planned critical facilities (e.g., hospitals, schools, Emergency Operations Center (E.O.C.) to minimize impacts from hazards, and encourage critical facilities planned by outside agencies (e.g., hospitals or clinics, schools) to also locate these facilitates to minimize impacts from hazards.
36	Policy S1.34: Continued Functioning of Utilities and Critical Use Facilities (Essential Service Buildings)	Encourage local public utilities and service providers to locate and design facilities and systems to ensure continued service in emergency conditions. Ask utility providers to Maintain ensure structural and operational integrity of essential public facilities during flooding and other emergency conditions.

	Table 16	: Hazardous Materials
Draft Safety Element Page	Reference	Recommended Modifications
33	Policy S1.18: Potential Exposure of New Residential Development to Hazardous Materials	Minimize risk associated with hazardous materials by assessing exposure to hazardous materials of new residential development and sensitive populations near existing industrial and manufacturing areas.
New	Action: Increased notification of development sites with hazardous materials	In public notices, staff reports, and other targeted or relevant communications pertaining to a particular development site with known hazardous materials, include prominent links to the State's Department of Toxic Substances Control, Cortese List along with status of "clean up."
33	Policy S1.19: Potentially hazardous Materials Conditions Investigation	Continue to require developers to conduct an investigation, by a qualified specialist, of soils, groundwater, and buildings affected by hazardous materials potentially released from prior land uses in areas historically used for commercial or industrial uses, and identify and implement mitigation measures to avoid adversely affecting the environment or the health and safety of residents or new uses.
33	Policy S1.20: Disposal of Existing Hazardous Materials on Sites Planning for Housing	Continue to require that sites planned for housing be cleared of hazardous materials (e.g., paint, solvents, chlorine) and the hazardous materials disposed in compliance with State, county and federal laws.
33	Policy S1.17: Hazardous Materials Regulations	Review and strengthen, if necessary, regulations for the structural design and/or uses involving hazardous materials to minimize risk to local populations. Enforce compliance with current State and local requirements for the manufacturing, use, storage, transportation, and disposal of hazardous materials, and the designation of appropriate truck routes in Menlo Park.
34	Policy S1.21: Pipeline Safety	Require, to the extent practical, that new pipelines and other channels carrying hazardous materials be placed to avoid residential areas and in particular, areas where the population is less mobile.
38	Program S1.K Track Remediation Needs for Existing Known Hazardous Soils and Other Hazardous Materials.	Monitor remediation of existing known hazards, such as contaminated soils and clean-up of leaking or abandoned underground storage tanks, and publish findings at the City's website

38	Program S1.J Require health and Safety Plan for Hazardous Materials	Require the preparation of health and safety plans to be used to protect the general public and all workers in construction areas from potentially hazardous materials. The plan shall describe the practices and procedures to protect worker health in the event of an accidental release of hazardous materials or if previously undiscovered hazardous materials are encountered during construction. The plan shall include items such as spill prevention, cleanup and evacuation procedures. The plan will help protect the public and works by providing procedures and contingencies that will help reduce the exposure to hazardous materials.
----	---	--

Ta	Table 17: Improve City Mitigation Programs			
Draft Safety Element Page	Reference	Recommended Modifications		
New	Policy: Aircraft Safety	Work with the Federal Aviation Administration, the San Francisco Airport, and local airports to establish aircraft corridors which minimize the exposure of Menlo Park residents to excessive noise and potential harm from air traffic hazards.		
New	Policy: Train Crossing Safety	Use technology to improve safety at grade crossings while causing the least environmental harm, including Quiet Zone improvements such as upgraded and updated warning devices, additional gate arms, extended and raised mediums, improved signage, and coordinated traffic signals.		
38	Program S1.N Investigating Potential Impact of Train Derailment on Emergency Services	Coordinate with Caltrain and Union Pacific. Expand to encompass emergency plans for all transit and paratransit operations.		
36	Policy S1.41: Heat Adaptation	Support strategies to help reduce the heat island effect and minimize its effect on the Menlo Park Community.		
39	Program S1.S Public Heat Respite	Incorporate public respite areas from heat when remodeling or developing new public buildings and open space. This could include landscaping, architectural, or design features as well as policies to allow community members into public buildings on days and nights with extreme heat.		

39	Program S1.T Heat Island minimization	Develop street tree and landscaping policies that minimize heat islands within Menlo Park, particularly in Disadvantaged Communities (see Figure S.13.) Heat Island Effect Map. Incorporate innovative shade design, water features and cooling centers at parks. Identify opportunities to implement cool corridors and other interventions to improve pedestrian comfort. Install cool pavement material on city streets. Explore climate-adapted urban design principles particularly for high heat areas, such as crossventilation, enhanced open space, use of cool material, green roofing and requirements for both heating and cooling of buildings.
----	---	--

Reduce Seismic Hazards

Table 18	: Reduce Ris	sk from Seismic Related Hazards
Draft Safety Element Page	Reference	Recommended Modifications
New	Policy: Emergency Water Storage	Establish enough water storage to serve as an alternate drinking, sanitation, medical and fire-fighting water supply for at least 7 days in the event of a failure of water infrastructure delivery pipelines and/or local water districts serving Menlo Park.
32	Policy S1.7: Hazard Reduction	Reform building code to require higher standards for building safety and post-earthquake re-occupancy to reduce post-disaster displacement of residents, especially renters. Continue to require new development to reduce the seismic vulnerability of buildings and susceptibility to other hazards through enforcement of the California Building Standards Code and other programs.
37	Program S1.C: Review Building code updates	Work with a coalition of City officials, design professionals and community members to amend the City of Menlo Park's building code by to require higher standards for new buildings, considering not only basic safety but also post-disaster usage and occupancy. Continue to review State Building Code updates and incorporate local amendments as appropriate to require that new construction be designed under the most current safety standards. The review of updates should also consider requirements for facilities housing sensitive populations, such as seniors and persons living with disabilities.

38	Program S1.H Enforce Seismic Risk Analysis and Adequate Construction Standards	Enforce seismic risk analysis and adequate construction standards through the building permit and inspection process.
38	Program S1.I Review Approach to Buildings in High Seismic Risk Areas	Continue to support the California Residential Mitigation Program's (CRMP) Earthquake Brace & Bolt program and consider establishing a program to help both residential and non-residential property owners identify if they own a building in a high seismic hazards risk area or a seismically vulnerable building, including soft-story buildings, and identify what incentives exist to encourage repair or demolition.
New	Policy: Retrofit Soft Story Residential Buildings	Prioritize the retrofitting of the City of Menlo Park's most seismically vulnerable "soft-story" residential buildings. Soft story buildings have one of the highest risks of significant damage during a large earthquake.
New	Program: Soft- story retrofits	Work with a coalition of City officials, retrofit experts, landowners and community members to make recommendations designed to retrofit the hundreds of seismically dangerous Menlo Park "soft-story" buildings. Soft-story buildings share the following characteristics: 1) Wood-frame construction of two stories or more permitted according to building codes of 1978 and before. 2) Ground floor portion of the structure contains parking or other similar open walls, which cause soft or weak structural elements. Pursue State funding from new grant programs. Other ideas could include an Earthquake Retrofit fair, seismic retrofit ordinances, efforts to educate tenants on the risk, and to incent building owners to retrofit.
33	Policy S1.16: Funding Earthquake Resistance Improvements	Support State and Federal financial assistance or tax incentive programs to encourage repair, demolition or abatement of earthquake hazardous structures.
New	Policy: Strengthen Utilities	Promote the strengthening of planned utilities, the retrofit and rehabilitation of existing weak structures and lifeline utilities, and the relocation or strengthening of certain critical facilities to increase public safety and minimize potential damage from seismic and geological hazards.

Fire Hazards

7	Гable 19: Reduce	Fire Hazards & Risk
Draft Safety Element Page	Reference	Recommended Modifications
New	Policy: Meaningful Fire District Involvement	Meaningfully involve the Fire District in the major project design and review process.
New	Policy: Assist private landowners in home hardening	Use public and private funding, where available, to the greatest extent practical to assist private landowners in implementing defensible space and building retrofits to achieve a low-risk condition.
35	Policy S1.32: Fire Resistant Design	Encourage new homes to incorporate fire resistant design and strategies such as the use of fire-resistant materials and landscaping, and creating defensible space e.g., areas free of highly flammable vegetation.
New	Program: Reduce risk of wildfire-urban interface fires	Ensure public and private landowners minimize the risk of wildfire moving from wildland areas to developed properties, or from property to property (including from embers) by increasing structural hardening measures (e.g., fire-rated roofing and fire-resistant construction materials and techniques), maintaining and improving defensible space.
New	Program: Wildfire- Urban Interface risk- reduction program	Develop a comprehensive wildfire-urban interface risk reduction program and associated funding/financing for existing development to improve defensible space, increase home and structural hardening, and increase vegetation and fuels management in areas of Menlo Park at higher risk from fire.
32	Policy S1.10: Safety Review of Development Projects	Continue to require hazard mitigation, fire prevention and adequate access for emergency vehicles in new development. Make standards easily accessible to the general public.
35	Policy S1.30: Fire Equipment and Personnel Access.	Require adequate access and clearance, to the maximum extent practical, for fire equipment, fire suppression personnel, and evacuation for high occupancy structures. in coordination with the Menlo Park Fire Protection District. Publish these standards at the City's website.

38	Program S1.M Fire Sprinkler Requirements	Work with the Fire District to evaluate whether to encourage sprinkler requirements that are beyond State-Minimum Code.
New	Program: Sprinklers in downtown businesses	Work with the Fire District to develop an incentive and funding/financing program aimed at encouraging building owners to add sprinklers to downtown City of Menlo Park businesses that currently lack sprinklers. Extend program to other small business zones, as needed.

Flooding and Dam Failure

Table 20: Flooding and Water Storage Facilities Failure		
Draft Safety Element Page	Reference	Recommended Modifications
New	Policy: Minimize risk from flooding	Minimize injury, loss of life, property damage and economic and social disruption caused by flooding and inundation hazards.
New	Policy: Municipal Regulations	Ensure flood plain regulations in the municipal code meet the latest FEMA requirements regarding new construction, redevelopment and major remodels.
New	Action: Master Storm Drainage Report	Develop or update a Master Storm Drainage Report to identify areas of the City's drainage system that may require update or modification.
New	Action: Drainage Improvement Program	Develop a drainage improvement program that identifies culverts and pipes that do not meet current standards and/or natural drainages that can benefit from natural systems enhancements.
New	Policy: Impervious surface	Employ strategies and design features that will reduce the amount of impervious surface (i.e., paved area) within new development projects.
New	Policy: Owner Initiative and Proactiveness	Encourage owners of buildings in flood-prone areas to take appropriate measures to reduce the likelihood of flood damage to their property.
34	Policy S1.26: Creeks and Drainage Ways	Seek to retain San Francisquito and Atherton creeks/channels in their natural state in order to prevent undue erosion of creek banks. Protect creek-side habitat by limiting development near creek bank and provide maintenance access along creeks where appropriate.

	1	
35	Policy S1.28: Regional Water Quality Central Board (RWQCB) Requirements	Enforce stormwater pollution prevention practices and appropriate watershed management plans in the RWQCB general National Pollutant Discharge Elimination System requirements, the San Mateo County Water Pollution Prevention Program, and the City's Stormwater Management Program. Revise, as necessary, City plans so they integrate water quality and watershed protection with water supply, flood control, habitat protection, groundwater recharge, and other sustainable development principles and policies.
35	Policy S1.29: Sea Level Rise	Consider sea level rise in siting new facilities or residents within potentially affected areas and maintain up-to-date sea level rise inundation data from U.S. Geological Survey. Data should indicate the projected extent of flooding should the project experience one (1) percent annual chance storm with or without sea level rise. • The baseline scenario shows flooding with a 1 percent annual chance storm. • The mid-level scenario shows flooding with a 1 percent chance annual storm and 3.3 feet of sea level rise. • The high-end scenario shows flooding with a 1 percent annual storm and 6.6 feet of sea level rise.
34	Policy S1.22: Flood and Tsunami Hazard Planning and Mapping.	Consider the Actively monitor the threat of flooding and tsunamis in planning and management practices to minimize risk to life, environment, and property. and Maintain and publish tsunami hazard zones maps and flood maps as new information is provided by the Federal Emergency Management Agency (FEMA) and other regional agencies. Establish a detailed risk-assessment evaluation tool designed to objectively assess risk and to permit only-uses and development where damage and impacts to health and safety can be minimized to a pre-established level in the event of inundation.

		T
34	Policy S1.23: Flood Damage Prevention	Continue to apply standards for any construction projects (new structures and existing structures proposed for substantial improvement) in areas of special-100-year floodplain zone flood hazard in accordance with FEMA and the Flood Damage Prevention Ordinance, including the use of floodresistant construction materials and construction methods that minimize flood damage. To the extent practical, locate new essential public facilities outside of flood zones, such as City operations facilities, police and fire stations, and hospitals, unless risks are minimized.
New	Policy: Evacuation Planning	Require all essential and critical facilities in or within 200 feet of a 100-year or 500-year flood zones to develop disaster response and evacuation plans that address the actions that will be taken in the event of flooding.
34	Policy S1.24: Potential Dam Inundation	Consider potential of risks from dam inundation in the development approval process by
New	Program: Dam Education	Educate the public on the potential risks from "sunny day" Bear Gulch and Felt Lake dam inundation possibilities. Also educate the public as to what to be aware of when traveling in other areas with dams.
New	Policy: Water storage facilities	Evaluate and monitor water storage facilities to determine which facilities might pose an inundation hazard to downstream properties.
38	Program S1.L Evaluate New Community Facilities Proposed in Dam Inundation Zones	Require that new community facilities located within dam inundation zones evaluate the potential for flooding and the impact on evacuation during the development approval process and develop appropriate evacuation plans and other mitigation measures as part of the approval process.
34	Policy S1.25 Dam Safety	Support programs by the California Division of Safety of Dams to retrofit or replace dams or to increase earthquake resistance of dams and mitigate impacts of dam failures. State efforts to inspect dams and evaluate dam safety requirements shall also be supported. Notify residents living in potential dam inundation areas of dam retrofitting efforts, and their risks should the dams fail before the retrofitting is completed.
34	Policy S1.27: Erosion and Sediment Control	Continue to require the use of best management practices for erosion and sediment control measures with proposed development in compliance with application regional regulations.

Public Safety Services

Table 21: Public Safety Services		
Draft Safety Element Page	Reference	Recommended Modifications
32	Policy S1.9: Community Safety Services and Facilities	In Coordination with other agencies, maintain adequate and cost-effective levels of safety services, facilities and programs to address safety concerns in Menlo Park.
New	Policy: Adequate equipment, personnel and support	Provide the Police Department with adequate personnel, equipment and state-of-the art technology to effectively combat crime, meet existing and projected service demands and provide crime prevention programs. These resources should be provided before anticipated needs.
New	Policy; Police Involvement in Review Process	Involve the City of Menlo Park Police Department in the development project design and review process.
New	Policy: Community Programs	Continue to support, develop and implement programs that help to develop positive relationships between the Police Department and community members and increase mutual trust and respect.
32	Policy S1.12: Provide a Safe Transportation System	Aligning with Circulation Element policies CIRC-1 through CIRC-1.9, provide and maintain a safe circulation system that promotes a healthy, safe and active community throughout Menlo Park.
New	Policy: Reimagine Policing	Prioritize efforts to reimagine community-based policing in Menlo Park.
New	Program: Working Group	Continue the efforts begun in 2022 towards the idea of making transformational reforms to public safety. Create a small working group, that includes the Police Chief or delegate, designed to identify areas for greater synergy across long-range planning and activities. Consider ideas such as establishing a new Public Safety and Disaster Resilience Department.

	Table 22	2: Reduce Crime
Draft Safety Element Page	Reference	Recommended Modifications
New	Policy: Crime Preventative Characteristics and Design Features	Promote and integrate crime preventative characteristics into all phases of the planning and development process. Maximize natural surveillance through physical design features, such as visible entryways from surrounding structures and businesses; well-designed and visible walkways and gates; well-lighted driveways, walkways and exteriors, and landscaping that enhances visibility.
New	Policy: well-lit community areas	Ensure that community areas and amenities such as transit stopes, sidewalks, plazas, parks, trails and bike paths are appropriately lighted, free of hiding places, and frequently patrolled.
New	Policy: Complementary uses	Maximize security of public spaces, recreational facilities, and new development by encouraging complementary uses that support safety.
New	Policy: Crime Prevention Education	Provide crime prevention education programs, including how to prevent or reduce bike thefts.

Table	Table 23: Improve Pedestrian and Bicycle Safety		
Draft Safety Element Page	Reference	Recommended Modifications	
New	Policy: Circulation Improvements	Make circulation improvements, such as placing clear signs for bikers and pedestrians, and providing buffers and traffic calming to tame automobile traffic around pedestrians and cyclists. Work with the Fire District to ensure that traffic calming devices do not restrict emergency vehicle access.	
New	Policy: Encourage walking and biking	Furnish streets with bike racks, benches, lighting and landscaping, and repairing dangerous sidewalks, to encourage bicycle riding and walking	
New	Policy: Safe pedestrian and bicycle movement	Enhance and maintain safe pedestrian and bicycle movement through the integration of traffic control devices, crosswalks, and pedestrian-oriented lightning, into the design of streets, sidewalks, trails and school routes throughout Menlo Park.	
New	Policy Safe Routes for Kids	Support creation of safe routes that encourage children to walk or bike to schools and recreational facilities.	
New	Policy: Remove impediments	Identify and attempt to remove impediments to pedestrian and bicycle access associated with rail, street, freeway and waterway crossings, and poorly marked or maintained pathways and sidewalks.	

From: Lynne Bramlett <lynne.e.bramlett@gmail.com>

Sent: Monday, February 27, 2023 3:56 PM

To: _Planning Commission

Subject: Fwd: Prioritizing a Disaster Prepared Community -- Extensive Input into Safety Element

-- Resending

CAUTION: This email originated from outside of the organization. Unless you recognize the sender's email address and know the content is safe, DO NOT click links, open attachments or reply.

Dear Planning Commission,

I thought that I should also send you my input into the Safety Element. Pages 14-23 include a particular focus on matters pertaining to new development. Please see the below email to the Council. The items in red font are my suggestions. The Planning Commission is an important recommending body. While your role seems more focused on approving projects, I hope that you will consider adding more oversight to your role as it pertains to public safety as part of the development process. I spent considerable time researching what other jurisdictions have implemented and I incorporated ideas I thought particularly applicable to Menlo Park. We are concentrating our development in a multi-hazard area with high-density. This is known to increase the potential of loss of life, injury and property damage following disasters.

Please let me know if you have any questions. I would attend your meeting but I have a prior engagement. Thank you for your service to Menlo Park.

Lynne Bramlett
Organizing Member & President, MPC Ready
https://mpcready.org/
650-380-3028

----- Forwarded message -----

From: Lynne Bramlett < lynne.e.bramlett@gmail.com>

Date: Sun, Feb 26, 2023 at 11:45 AM

Subject: Prioritizing a Disaster Prepared Community -- Extensive Input into Safety Element -- Resending

To: <city.council@menlopark.gov>

Cc: Lynne Bramlett < lynne.e.bramlett@gmail.com>

Hello Council,

At your Feb 23 Emergency Meeting many members of the public expressed deep concerns about the City's response to the extended power outage situation and the prior one to the flooding in January. Better communication was frequently stressed along with a plan to reach the most vulnerable. Planning needs to be done BEFORE the disaster. Community-based groups want the City to follow the FEMA guidelines for a proactive Whole Community preparedness approach. Government efforts alone won't be nearly enough and the reactive approach is completely inadequate. I agree completely with the public's comments. A few mentioned earthquakes so I will link to the May 8, 2018 Study Session on the HayWired Scenario. That session included the direct warning of possible risk of litigation should enough people find out that the City could have done

more to prepare this disaster, but did not act. Yet, following the scary briefing I only heard the then Mayor's general advice related to personal go bags. I'm interested in action to reduce the risk of loss of life, injury and damage to property. We also want to quickly rebuild after a disaster. However, I point out that the risk of litigation is real and, possibly getting increased, because more people are realizing that he City isn't doing enough. However, if we start acting to do what's recommended, I believe the risk goes way down.

I am sending my input into the Safety Element because I did not see my post on CCIN. I have fixed a few typos. Otherwise, the input is the same. The knowledge of what we should be doing exists in terms of FEMA and disaster/emergency managers recommendations. We also have the NFPA 1600 standards for emergency/disaster management programs, which include the requirement of an Advisory Committee. We need a collaborative model that follows evidence-based practices.

Safety_Element_V23.pdf

Lynne Bramlett Organizing Member & President, MPC Ready https://mpcready.org/ 650-380-3028

From: Carolyn Ordonez <cardord@gmail.com>
Sent: Tuesday, February 28, 2023 2:08 PM

To: Chan, Calvin

Subject: Comments on environmental Justice draft

CAUTION: This email originated from outside of the organization. Unless you recognize the sender's email address and know the content is safe, DO NOT click links, open attachments or reply.

I want to start with the end of the draft. I live in the Flood Triangle and I consider myself interested in my neighborhood and how it fits into the city of Menlo Park. I receive a weekly newsletter from the city. I receive upcoming agenda items from councilwoman Nash weekly. I often attend city council meetings and planning commission meetings via zoom.

I never saw a survey who's results are presented in the draft. I would have taken the survey. I don't know what the outreach was but I surely was not informed.

Why is Flood Triangle, Lorelei Manor and Suburban Park always lumped together? All of Flood Triangle is directly adjacent to the 101 Freeway. A portion of Suburban Park is adjacent and Lorelei Manor is not adjacent to 101 at all. Flood Triangle is not in a flood zone. A portion of Lorelei Manor and Suburban Park are in a flood zone.

It is possible that Flood Triangle has a higher pollution Burden Score if the other two neighborhoods were not included in the average. The Pollution Burden score for the combined three neighborhoods is 71. 71 is incredibly close to the 75 that means so much to the environmental justice elements.

Please, separate the neighborhoods.

The Physical Description of Suburban Park, Flood Triangle and Lorelei Manor is incorrect on several points.

The bus service for the neighborhoods is only for the middle school students. No bus service for residents exists. I can not walk to Bay Road and stand at the bus stop and expect to get a ride anywhere. There is not a grocery store near by for all areas of the neighborhoods. There are not 'great transportation options' here unless you want to get in your car.

Flood park is definitely in the neighborhood but is not maintained and doesn't serve the neighborhoods. Soon the park will be under construction and not a useable space. Statements that are reality would be nice.

The description mentions Suburban Park as needing to exit on Bay Road. This is true for all three neighborhoods. I find a bias toward one neighborhood in the description.

I have felt since the day I moved to Menlo Park, 40 years ago, that the city of Menlo Park ignores the flood Triangle neighborhood. There is not 'city wide equity' and the housing element sites are reinforcing the inequality. We have a pollution burden rank of 18.6, a pollution burden score of 71. These numbers are JUST about there to be included in an underserved community.

Both numbers indicate a problem and and do not fit section 39711, Health and Safety Code. 'Areas disproportionately affected by environmental pollution and other hazards that can lead to negative public health effects, exposure or environmental degradation '.

Policy 1.4 Program 1.E

'Systematically assess neighborhood connectivity infrastructure.' If that means good quality roadways it is a frustrating exercise to get the City of Menlo Park to pay any attention to the streets of the Flood Triangle.

What does 'access to public facilities mean'? Libraries, community centers? Not in my neighborhood.

Flood Triangle is caught in the middle, not underserved enough and not served enough.

From: Naomi Goodman <nlgoodman@hotmail.com>

Sent: Tuesday, February 28, 2023 10:38 AM

To: _CCIN; _Planning Commission

Cc: Susan DesJardin

Subject: March 2 Webinar on Life Sciences/Biotech Safety Considerations for City Planning

CAUTION: This email originated from outside of the organization. Unless you recognize the sender's email address and know the content is safe, DO NOT click links, open attachments or reply. Members of the City Council,

I hope that members of the City Council and the Planning Commission will attend an upcoming webinar: *Planning For Life Sciences in Bay Area Communities*. This webinar, sponsored by the Sierra Club, will be informative for the Safety Element of the Housing Element Update.

https://www.sierraclub.org/loma-prieta/march-2-webinar-planning-life-sciences-bay-area-communities

Life sciences/ biotech developments are being proposed and constructed at many locations along the Bayshore, from South San Francisco to Sunnyvale. Builders prefer biotech to office and light industry uses due to the premium price that they can get for these buildings. Although I am not aware of any such developments proposed for Menlo Park at this time, it is important that the City have policies in place to protect residents and the environmental health of the Bay.

Naomi Goodman Menlo Park From: Lynne Bramlett < lynne.e.bramlett@gmail.com>

Sent: Wednesday, March 1, 2023 10:51 AM

To: _CCIN

Cc: __Planning Commission; Lynne Bramlett

Subject: Invitation to attend HayWired Scenario Exercise Toolkit Workshops this March

CAUTION: This email originated from outside of the organization. Unless you recognize the sender's email address and know the content is safe, DO NOT click links, open attachments or reply.

Hello,

Please see the forwarded invitation to attend one of three trainings on the new HayWired Scenario Exercise toolkit. I signed up for the March 27 training in SF. The USGS briefed Menlo Park on the HawWired Scenario on May 8, 2018 at a Council Study Session. An eruption of the Hayward fault, as described in the HayWired Scenario, is predicted to have a significant serious impact to Menlo Park -- especially District 1. I hope that some of you will join me in attending at least one of the workshops.

Dear colleagues,

You are invited to attend one (or more) of three workshops in March that will provide an orientation to a new <u>Haywired Scenario Exercise Toolkit</u>. The workshops are designed for individuals interested in holding discussion-based exercises within their organization in order to improve planning, mitigation, preparedness, and recovery.

The Toolkit is based on the <u>USGS HayWired Earthquake Scenario</u>, which explores a magnitude 7.0 earthquake on the Hayward Fault and the physical, technological, and societal impacts it will cause throughout the densely urbanized and interconnected Bay Area region. This comprehensive scenario report provides a wealth of information spanning many themes and topics.

To facilitate the use of this information, the United States Geological Survey, Earthquake Country Alliance, California Resiliency Alliance, and many other partners have designed a Toolkit for use by businesses, government agencies, non-profits, community groups, and other organizations to plan, lead, and learn from discussion-based exercises.

Each workshop will include an overview of the Toolkit and its accompanying Facilitator Tools that provide detailed guidance and useful imagery for many potential exercise ideas. This will be followed by group discussion-based exercises so that attendees can experience how they can put the Toolkit into action. Each workshop will use a different exercise idea from the Toolkit.

Workshop Locations and Dates:

United States Geological Survey, Menlo Park

Thursday, March 9, 2023

9 am - 12:30 pm

San Francisco Department of Public Works

Thursday, March 27, 2023

9 am - 12:30 pm

Federal Emergency Management Agency, Oakland

Thursday, March 29, 2023

1 pm - 4:30 pm

LEARN MORE AND REGISTER

We hope you can join us!

Monika Stoeffl, Executive Director, California Resiliency Alliance

Mark Benthien, Executive Director, Earthquake Country Alliance (@ SCEC)



Each year, the California Governor's Office of Emergency Services (<u>Cal OES</u>) applies to <u>FEMA</u> for <u>NEHRP</u> state assistance, a portion of which is then subawarded to the Southern California Earthquake Center (<u>SCEC</u>) to administer ECA's earthquake education, outreach, and mitigation activities. Additional ECA activities are supported through SCEC's funding from <u>NSF</u> and <u>USGS</u>, and at times other sponsors.

SCEC/ECA's mailing address is: University of Southern California

3651 Trousdale Parkway #169,

Los Angeles, CA 90089

To join ECA (free), complete our membership request form.

To discontinue your ECA membership and be removed from our email lists, please use our <u>unsubscribe</u> page.

From: Mark Schlocker <mschlocker@yahoo.com>

Sent: Thursday, March 2, 2023 11:04 PM

To: Chan, Calvin

Subject: Environmental Justice Element Feedback

CAUTION: This email originated from outside of the organization. Unless you recognize the sender's email address and know the content is safe, DO NOT click links, open attachments or reply.

Hi Calvin,

2 topics from somebody who has experienced "poor environmental conditions" and "low levels of homeownership" per slide 21 in the Environmental Justice Element Community Meeting slides.

Poor environmental conditions:

These exist West of 101 as well. I've spent the last 4 years living in various locations in Menlo Park along Caltrain. The horn creates poor environmental conditions. **My proposal is train grade separation** like San Carlos, Belmont, and Hillsdale. Safer too. Better for traffic, sustaining the higher population density you are trying to achieve without ruining the quality of life of vocal homeowners.

Low levels of homeownership:

Everybody who didn't buy over 5-10 years ago is economically burdened. It's never going to be cheap here but cheap(er) would benefit many.

My proposal is to satisfy extreme single family housing demand at SRI/Parkline. Abolish/waiver your 7,000 square foot lot requirement. People will be plenty happy with half that. See Coronado, CA which did exactly that and the houses are still worth \$2M-\$3M on 3,500 sqft lots because people like them. 100 new SFH would take up 10 acres and you have 53 acres left for everything else. Bonus if you can do this with NO HOA.

Even doctors or dual tech can't afford a single family house here anymore. Only elites. It's not worth living here long-term anymore. More SFH inventory can help more people want to stay.

The solution is not more apartments. Pre-covid I lived in an older apartment that was never at capacity. Post-covid you see Springline open up with 183 units and they are not even half full after 7 months of trying to fill it. Offering 2 months free, still not full.

How does anybody expect to fill 400+ more apartments/condos at Parkline?

Mark Schlocker

From: Naomi Goodman <nlgoodman@hotmail.com>

Sent: Thursday, March 9, 2023 1:33 PM

To: Chan, Calvin

Subject: Comment on Draft Environmental Justice Element

CAUTION: This email originated from outside of the organization. Unless you recognize the sender's email address and know the content is safe, DO NOT click links, open attachments or reply. Mr. Chan,

Subject: Comments on Draft Environmental Justice Element, Public Review Draft

Mr. Chan,

Please include the following considerations in the Environmental Justice Element.

- 1. Making a community welcoming to minorities requires not only policies to prevent displacement and gentrification, but also policies to <u>preserve cultural resources and businesses valued by those minorities</u>. The Housing Element proposes to replace the only two Hispanic groceries in Menlo Park west of the freeway (El Rancho Market and La Hacienda) with housing. These businesses provide essential services to Belle Haven and East Palo Alto. <u>If they are displaced, there needs to be city assistance to help them relocate in the same general area</u>.
- 2. The rapid growth of the Life Sciences District, with five new projects in the works and many existing facilities in operation, poses risks to the health and safety of residents in Belle Haven and East Palo Alto. Please see my March 9, 2023 comments on the Draft Safety Element for details. In addition, many life sciences facilities are bad neighbors: they operate 24/7 with accompanying truck traffic, have noisy HVAC systems, and loom over neighboring houses (1). Added facilities will encourage highly-paid technical staff to move to the area, worsening gentrification. The placement of biotech facilities immediately adjacent to East Palo Alto homes poses an environmental justice concern. This should be recognized in the Environmental Justice Element even if these homes are not in Menlo Park.
 - (1) Webinar: Life Sciences/Biotech Safety Considerations for City Planning. Hosted by Loma Prieta Chapter of the Sierra Club, March 2, 2023. https://sites.google.com/view/lifescienceswebinarinfo/home

Please contact me if you have any questions.

Naomi Goodman, MSPH 897 Woodland Ave

Menlo Park, 94025

650-322-2124

To: Menlo Park City Council

From: Naomi Goodman, MSPH

Subject: Comments on Safety Element: 2022-2023 Update, Public Review Draft

Councilors,

The Draft Safety Element of the Housing Update is missing several critical measures needed to protect the residents of Menlo Park from natural and manmade hazards. Please add these elements to the Safety Element with sufficient detail to define needed steps and a timeline for action.

1. Address impacts of legacy hazardous waste contamination on future land use

East Menlo Park has an extensive history of industrial land use, dating back to the 1940s. The Draft Safety Element contains a list of sites with potential chemical hazards from the California Department of Toxic Substances Control EnviroStor database and Water Resources Board Underground Storage Tank and Cleanup Program Sites list. However, the plan does not specify how these listings will be used to guide project review or to ensure safety. By themselves, these sources are not sufficient to evaluate future risk to residents or workers at these sites, for the following reasons:

- a. Sites that have been "closed" may have been cleaned up to levels that are not protective for a land use different from that evaluated in the closure action.
- b. Past site investigations did not test for chemicals that have recently been recognized as hazardous, such as per-and-poly-fluorinated alkyl substances (PFAS), or the sites may have residual contamination at levels above recent, more stringent cleanup standards.
- c. Soil and groundwater contamination often migrates beyond property boundaries; contaminated groundwater may underly land distant from the source, posing a risk via soil vapor migration into buildings.
- d. Sea level rise along the Bayshore has the potential to move buried contaminants to shallow soil or groundwater distant from the source.

Please add a requirement to the Safety Element to hire an independent consultant to review proposed projects in areas of the city with past industrial use, and to recommend whether further investigation is needed. The consulting firm should have expertise in the successive stages of a site assessment and cleanup: Phase 1/Phase 2 site investigations, chemical sampling and analysis, risk assessment, and hazardous waste site remediation. The Safety Element should define the criteria triggering each stage of the assessment. The Safety Element should provide for formation of a citizen task group to guide and review the results of the site assessments.

2. Address safety for existing and future Life Sciences developments

In 2002, Menlo Park created a Life Sciences District to attract life sciences research and development (R&D) facilities. These facilities are attractive to cities because they produce revenue; however, they pose <u>significant hazards that are not addressed in the Safety Element</u>, or in Chapter 16.44 of the Municipal Code that created the District.

It is critical that Menlo Park adopt language in the Safety Element to address the potential hazards of life sciences R&D, particularly with the proximity of the Life Sciences District to residential areas and schools in Belle Haven and East Palo Alto. The Safety Element should state the acceptable limits on the level of risk to human health and the environment as defined by allowable Biosafety Level (BSL), with increasing risk represented by BSL-1 to BSL-4¹. A Sierra Club, Loma Prieta Chapter, Nov 11, 2022 white paper² gives an apt summary of the risks:

"Bio-tech labs deal with a wide range of infectious agents from benign to lethal. Therefore, it comes with a certain level of risk. However, these risks are not well understood. Cities need to manage the risks with a clear understanding of differences between biosafety levels (BSL) 1-4. "

"In an urbanized setting, some of the biological infectious agents being studied, at BSL 2 and 3, and animal research could create a health emergency in the event of human error, accidents or in disasters such as serious seismic events. Furthermore, siting of such facilities in shoreline areas, identified as flood zones and high liquefaction zones, can create potential vulnerabilities for the regional Bay ecology and human health should public infrastructure be compromised and emergency protocols fail."

There are currently five proposed Life Sciences R&D projects under review in East Menlo Park, in an area that already has a high concentration of such facilities and is identified by the U.S. Geological Survey as a high liquefaction zone³:

- 1050 O'Brien Drive and 1320 Willow Road
- 1030 O'Brien Drive
- 1105 and 1165 O'Brien Drive
- 1350 Adams Court
- CSBio Phase 3 (1075 O'Brien Drive)

There are currently no policies or ordinances in Menlo Park, San Mateo County, or the State of California that regulate the risk level of activities in these facilities or give the city power to withdraw an operating permit if unsafe conditions exist.

I urge the Council to place a temporary ban on BSL-3 facilities until appropriate controls can be put in place at the City or County Level. BSL-4 facilities should never be situated near residential areas.

¹ See background on biosafety levels and regulatory approaches on Page 4 of this letter.

²Planning Review and Entitlements of Biotech Developments. Sierra Club Loma Prieta Chapter, Nov. 11, 2022 https://www.sierraclub.org/sites/www.sierraclub.org/files/2023-

^{02/}BioTech%20Biosafety%20Level%20Laboratories%20guidelines%2011-11-22.pdf

³ USGS Liquifaction Susceptibility Map,


https://earthquake.usgs.gov/education/geologicmaps/kml/liquefaction.kmz

<u>I concur with the recommendations of the Sierra Club white paper</u>. These points should be addressed in the Safety Element.

- Determine the Biological Safety Levels
 While Level 1 labs are generally considered safe, Level 2 labs are not advisable where there is the potential for structural failure. San Francisco Airport and all area airports do not permit Levels 2, or above, within some Land Use Safety Compatibility Zones. In addition, structural or infrastructure failure for biosafety lab buildings on soils subject to liquefaction in seismic events, such as bay fill, should be carefully considered as it could pose a community and/or environmental safety risk.
- Consider prohibiting Level 3 and Level 4 labs, entirely, in urban and shoreline areas, because of public safety.
- Consider risks from flooding and public infrastructure safety, including flooding and subsurface impacts from sea level and groundwater rise, for biosafety labs above Level 1.
- Require the applicant to submit in writing the BSL for the proposed project with a
 provision that changing to a higher level BSL will not be allowed without prior review and
 approval by the city and may not be allowed at all if so determined by the city.
- In the case of a speculative development where the final tenants or buyers may not be known during the city entitlements process, include the allowed BSL in the entitlements and in the EIR. After entitlement, require the developer to submit, in writing, the BSL for each company that is being considered for rental or purchase of space in the development, as they occur, before the lease or purchase is finalized, to ensure compliance.
- Any change to the BSL level will need review at City Council level and may not be allowed.
 In addition, re-evaluation under CEQA may be required.
- Require the applicant to identify the range of diseases to be studied and the agents to be used in the proposed facility.
- Require the applicant to define emergency protocols and safety design features for the building(s) and surrounding area, including Bay wetlands.
- Require the applicant to define safety redundancy measures for HVAC and air exhaust systems, waste disposal and storm water management systems, water quality safety, etc. in the building(s) design and long-term use
- Require the applicant to identify if animals will be used in the research and how they will be housed, secured, and protected.
- Require rigorous environmental assessments for any potential air or water pollution, or waste disposal materials generated by the facility, especially airborne particles or biohazardous materials.
- Include a biological safety analysis and health impact report on potential short and longterm safety impacts on the city, the bay, and the regional environment. This should be a key component of the Environmental Impact Review process.
- Require a monitoring and verification program to ensure that the facility is complying with
 the city requirements and the proponent's commitments to the city and all related
 regulatory agencies (e.g. fire dept, Cal-OSHA, CDC, USDA, etc.) including inspections and
 violations reports.

Biosafety Levels and Regulatory Approaches - Background

As detailed in a recent webinar⁴, The National Institutes of Health defines four risk groups (RG) for bioscience research. Examples of organisms in each risk group are shown below.



Four biosafety levels (BSL) are defined for life sciences laboratories, BSL-1 through BSL-4, in order of increasing requirements to prevent harm to humans and the environment through release of a living organism (e.g., inoculated test animal, infectious agent). The BSL for a particular laboratory is based on a risk assessment that considers the RG of the organism and the use to which it is put. As the BSL level increases, government laboratories must adhere to increasingly stringent standards for equipment, worker protection, decontamination, waste disposal, release incident reporting, etc.

Unfortunately, privately owned biotech R&D facilities, such as the development projects pending in District 1, are not required to adhere to the National Institute of Health requirements for BSL levels 1 through 3. Below the BSL-4 level, there are <u>no constraints</u> on the type of research that is conducted other than US-EPA and OSHA standards that apply to all industries that use hazardous chemicals.

Municipalities that host life sciences facilities have adopted two different paths to minimize risks. Some have placed a blanket ban on BSL-3 labs, while others have required review by an advisory committee of citizens with a life science background, trained in the NIH procedures. In general, smaller cities similar to Menlo Park have opted for a ban, given the difficulty of training volunteers in the review process and dealing with the required monitoring and auditing duties. The webinar page in Footnote 1 lists examples of towns and cities in the Boston, MA-area that have enacted policies and ordinances.

⁴ Webinar: Life Sciences/Biotech Safety Considerations for City Planning. Hosted by Loma Prieta Chapter of the Sierra Club, March 2, 2023. https://sites.google.com/view/lifescienceswebinarinfo/home

3. Seismic Risk

As a lifelong California resident, I am acutely aware of earthquake risks. Driving from my home in the Willows to downtown Menlo Park, I pass dozens of *soft-story* buildings. These are typically two- to eight-unit apartments or condominiums with residential areas built over parking, often supported by nothing more than a few poles. An example of a soft-story building is shown in Figure 1:



Figure 1 Example of a four-unit, soft-story building

Soft-story buildings can fail catastrophically in a strong earthquake, with possible loss of life and housing stock. Although the Safety Element mentions plans to encourage retrofit of these buildings, that will not result in timely action. We need to be more proactive.

To understand the magnitude of the problem, in November 2021 I undertook an informal survey to estimate the number of multi-unit buildings having residential units over parking, in the entirety of Menlo Park. This was done by viewing buildings in Google Maps Street View and 3D mode. I marked properties containing <u>potential</u> soft-story buildings on county parcel maps. The determination whether these are in fact soft-story requires inspection by a structural engineer.

An example of my survey output is shown in Figure 2, for the Mills Tract neighborhood; parcels containing apparent soft-story buildings are marked in purple. Similar maps were prepared for other neighborhoods with a high concentration of multi-unit buildings. A total of <u>239 parcels</u> were identified that contain potential soft-story buildings. This survey, while of uncertain accuracy, gives a sobering picture of the magnitude of the problem. Many of these parcels contain multiple buildings, and the units per building typically vary from two to eight. The count also includes much larger buildings with underground garages that may or may not meet current earthquake codes. Thus, the total number of <u>housing units</u> at risk may be several thousand and the number of <u>residents</u> potentially affected may be as high as 5,000.



Figure 2. Mills Tract parcels containing potential soft-story buildings (purple)

These results point to the need to conduct a more rigorous survey and to find ways to incentivize or require owners to retrofit or replace these buildings. A "soft-story" retrofit ordinance, such as those in Palo Alto and Berkeley, could be coupled with financial incentives to replace the buildings with taller structures, to help meet a future state housing allocation.

For the Safety Plan, please include the following actions to be undertaken as soon as possible:

- Hire a structural engineer to conduct a survey of soft-story units across Menlo Park
- Develop a soft-story retrofit ordinance applicable to multi-unit buildings
- Apply for state or federal funding to support loans or grants for building retrofits

Please contact me if you have any questions.

Naomi Goodman, MSPH 897 Woodland Ave Menlo Park, 94025 650-322-2124

Cc:

Calvin Chan, Senior Planner, City of Menlo Park Planning Commission, City of Menlo Park From: Tom Bolich <batholich@sbcglobal.net>
Sent: Thursday, March 9, 2023 12:31 PM

To: Chan, Calvin

Subject: COMMENTS ON DRAFT ENVIRONMENTAL JUSTICE PLAN

CAUTION: This email originated from outside of the organization. Unless you recognize the sender's email address and know the content is safe, DO NOT click links, open attachments or reply.

Back on May 31, 2022, I provided comments on your Draft Housing Element to the City Council relative to Site 38 on Sheridan Drive, adjacent to Suburban Park, and it appears that those concerns have not been fully addressed in your Draft Environmental Justice proposal. Specifically, in the following two sections: Element 5.3 - Housing Distribution, and in Housing Element-Chapter 8, Program H2.B - Protect Existing Housing.

As I pointed out in my previous correspondence, while I understand that SB-1 mandates require each city in California to update their General Plan Housing Element and your Environmental Justice Plan, I would question why you failed to keep your 2nd "Specific Purpose" – **Maintain Quality of Life**, in mind when you considered the various sites around Menlo Park for higher density housing. Quality of Life Point #9 clearly says that the city should only "encourage new housing in locations supported by existing or planned infrastructure."

Site 38 ia served by relatively narrow streets with only two outlets to Bay Road, and which is nowhere near any of the facilities or infrastructure required (as defined by your own Housing document) to serve high-density housing facilities such as schools, transit service or Caltrain, commercial businesses or grocery stores. As a result, Site #38 has an AFFH score of **only 2** out of a possible 7.

Placing a multi-story, high-density housing development on the old Flood School property Site #38 would therefore appear to be in direct opposition to your own stated Environmental Justice goals, as stated in Chapter 8 of the Housing Element under Program H2.B, to preserve and protect the quality and quantity of **existing** housing within Menlo Park neighborhoods. Adding between high density housing at the end of Sheridan Drive, whose only outlet would be Hedge Road, would severely impact the existing quality of life on this existing neighborhood.

I would therefore urge you to please focus the Environmental Justice Plan's Housing Distribution on those sites located closer to downtown Menlo Park where they would be in proximity to major transportation corridors (El Camino Real) and public transit (Caltrain), along with all the other required infrastructure described under AFFFH goals. By selecting sites closer to the downtown area, you would also better address your Policy LU-2.1 on Neighborhood Compatibility, ensuring that the new residential development is compatible with the scale, look, and feel of the surrounding neighborhood and the city's character.

Yours truly,

Thomas Bolich

From: Katherine Dumont <khdumont@gmail.com>

Sent: Friday, March 10, 2023 4:50 PM

To: Chan, Calvin

Subject: Feedback on EJE & SE

CAUTION: This email originated from outside of the organization. Unless you recognize the sender's email address and know the content is safe, DO NOT click links, open attachments or reply.

Dear Senior Planner Chan,

I support prioritizing the EJ&S Element policies and programs that were identified by city-sponsored outreach to Belle Haven and Bayfront--the two communities most adversely affected by climate change and past discriminatory policies.

These include:

Support for Complete streets and funding of transportation infrastructure improvements to support cyclist and pedestrian safety and to mitigate automobile congestion and air pollution.

Support and funding for programs aimed at providing Safe and Healthy Housing for underserved communities, including:

- Anti-Displacement Policies to protect low-income residents, including tenant protection programs
- Zoning and land use decisions that support affordable housing being distributed throughout the city
- Protecting residents from the effects of sea-level rise, groundwater rise, and extreme heat.

Support and fund programs to support equitable access to healthy food and community resources.

In the meeting I attended, there was a lot of frustration expressed about the lack of action by the City; community members felt the city had ignored their feedback in the past. Therefore, ongoing community engagement and outreach, done in a culturally sensitive and appropriate manner, is especially important.

Thank you, Katherine Dumont Menlo Park resident From: Lynne Bramlett < lynne.e.bramlett@gmail.com>

Sent: Friday, March 10, 2023 1:06 PM

To: _CCIN

Cc: Chan, Calvin; Lynne Bramlett

Subject:Environmental Justice Element InputAttachments:Memo_EJ_Input_LynneBramlett.pdf

CAUTION: This email originated from outside of the organization. Unless you recognize the sender's email address and know the content is safe, DO NOT click links, open attachments or reply.

Dear City Council and Staff,

Please see my attached input into the Environmental Justice Element. The input focuses on these key areas:

- 1. The document should be more concisely written and better organized. I offer my services to help.
- 2. The history portion should be fact-based. It omitted key details.
- 3. The elephant in the room is the development pipeline in District 1. This is a major cash cow for the city. Development needs addressing.
- 4. Outreach. I would like a table with public meetings and the numbers attending, and perhaps categorization. While I realize the EJ element rightly focuses on District 1, it is also a way to educate residents across all of Menlo Park. To me, many are unaware of the City's concentration of development in District 1. Getting them informed would be important to later efforts focused on reducing the development revenue stream. More residents need to know about the direct harm development is causing to people.
- 5. Goals, Policies and programs. I believe these need major work. I did not focus on these as I know the Climate Resilient Communities led effort has done so. I have been unable to join their efforts due to my travel schedule. However, I agree with their ideas. I also agree with the input you have received from resident Naomi Goodman.

I would like the city to form a working group composed of staff and representatives from Belle Haven focused community organizations and then work to revise the draft before the next revision goes out for public review.

Lynne Bramlett 650-380-3028

To: City Council of Menlo Park

Cc: Calvin Chan

Re: Public Input into City's Draft EJ Element

Date: March 10, 2023

Overall Comments:

- 1. The document should be more concisely written and better organized. It includes repetitive information, wordy sentences and "self-congratulatory" statements. A capable editor is needed. All unnecessary information should be removed. Less important information should go into an Appendix. The Neighborhood Profiles seem unnecessary. They took up much space and I think they could confuse people into believing that injustice has been spread, more or less evenly, throughout Menlo Park. Many residents, I believe, have no idea as to the extent of the development and past injustices. So, I would remove the neighborhood profiles. I offer my services to help improve this document as a written piece.
- 2. The history portion should be fact-based. It omitted financial and other relevant details of the City's history with its former Las Pulgas Redevelopment agency. It also omitted the ConnectMenlo exercise, which did not follow State requirements for an authentic general plan update. It presented Menlo Park as a City voluntarily interested in preparing an Environmental Justice Element. However, Menlo Park is required to prepare one, or to revise its existing General Plan Elements to include Environmental Justice features. The document referred to the ConnectMenlo Guiding Principles as meaningful. Unfortunately, these are platitudes only that lack measurement and reporting.
- 3. The elephant in the room is the development pipeline in District 1. This shows no sign of abating. Efforts to slow or temporarily halt the development have not succeeded. For decades, the District 1 development has been a major "cash cow" for Menlo Park. The development is creating most of the environmental injustices. If the City sincerely cared about environmental justice for District 1, I would expect to see specific draft policies, programs or actions focused on fixing the root-cause of the problem: development. The development represents a major conflict of interest between the public good and the city's desire for the revenue. It's time for the city to evaluate ways to reduce the city's dependence on development revenue coming from District 1. Policies related to same would be appropriate to include in this EJ Element.
- 4. Outreach. Please add concise table with public meetings and how many attended.
- 5. **Goals, Policies and Programs**. These were often vaguely worded. There were so many, they needed prioritization and a plan to implement them. As noted above, I saw none directly related to fixing the root-cause of the injustice: development in District 1.

The Climate Resilient Communities efforts have led to many valuable suggestions for improving the EJ Element. I support these efforts. I also ask the City to take a more collaborative approach to the next revision. Work with a core team to revise the draft.

From: Lynne Bramlett < lynne.e.bramlett@gmail.com>

Sent: Monday, March 13, 2023 12:58 PM

To: Chan, Calvin Lynne Bramlett

Subject: Re: Environmental Justice Element Input

Attachments: CMP_Email_Logo_100dpi_05d92d5b-e8e3-498f-93a6-d0da509bd6021111111111.png

CAUTION: This email originated from outside of the organization. Unless you recognize the sender's email address and know the content is safe, DO NOT click links, open attachments or reply.

Thank you Calvin. The Safety Element input that I submitted earlier has suggested policies and programs related to development in District 1. They could be added to the EJ Element. The EJ Element is also supposed to be community driven with significant public engagement and leadership from the impacted community. CRC is not based in Belle Haven. They are paid by Menlo Park. I see a conflict of interest.

We need local Belle Haven leadership to drive further input and the revision process. A coalition of stakeholders should take this process over. The lack of any development related policies, in the city's draft is extremely troublesome.

Based on my understanding of the SB1000 legal requirements, Menlo Park is grossly out of compliance. This needs rectifying.

Lynne

On Mon, Mar 13, 2023, 12:11 PM Chan, Calvin < CChan@menlopark.gov > wrote:

Hello Lynne,

Thank you for the correspondence. I have shared with other members of the project team.

Calvin



Calvin Chan Senior Planner City Hall - 1st Floor 701 Laurel St. tel 650-330-6763

menlopark.gov

*Note our emails have changed to @menlopark.gov

From: Lynne Bramlett [mailto:lynne.e.bramlett@gmail.com]

Sent: Friday, March 10, 2023 1:06 PM
To: _CCIN <<u>city.council@menlopark.gov</u>>

Cc: Chan, Calvin < CChan@menlopark.gov>; Lynne Bramlett < lynne.e.bramlett@gmail.com>

Subject: Environmental Justice Element Input

CAUTION: This email originated from outside of the organization. Unless you recognize the sender's email address and know the content is safe, DO NOT click links, open attachments or reply.

Dear City Council and Staff,

Please see my attached input into the Environmental Justice Element. The input focuses on these key areas:

- 1. The document should be more concisely written and better organized. I offer my services to help.
- 2. The history portion should be fact-based. It omitted key details.
- 3. The elephant in the room is the development pipeline in District 1. This is a major cash cow for the city. Development needs addressing.
- 4. Outreach. I would like a table with public meetings and the numbers attending, and perhaps categorization. While I realize the EJ element rightly focuses on District 1, it is also a way to educate residents across all of Menlo Park. To me, many are unaware of the City's concentration of development in District 1. Getting them informed would be important to later efforts focused on reducing the development revenue stream. More residents need to know about the direct harm development is causing to people.
- 5. Goals, Policies and programs. I believe these need major work. I did not focus on these as I know the Climate Resilient Communities led effort has done so. I have been unable to join their efforts due to my travel schedule. However, I agree with their ideas. I also agree with the input you have received from resident Naomi Goodman.

I would like the city to form a working group composed of staff and representatives from Belle Haven focused community organizations and then work to revise the draft before the next revision goes out for public review.

Lynne Bramlett

650-380-3028



SAN MATEO, SANTA CLARA & SAN BENITO COUNTIES

April 26, 2023

Menlo Park Planning Commission and David Hogan, Sr. Contract Planner Community Development 701 Laurel St. Menlo Park, CA 94025

Via email: dwhogan@menlopark.gov
Cc: city.council@menlopark.gov

Subject: Sierra Club Comments on prohibiting BSL-3 and BSL-4 labs in Menlo Park

Dear Mr. Hogan and Menlo Park Planning Commissioners,

The Sierra Club Loma Prieta Chapter's Sustainable Land Use Committee advocates for land use issues and the Chapter's Bay Alive campaign advocates for the ecological health of San Francisco Bay. We are concerned about the potential safety hazards of life sciences projects situated close to residential areas and to the Bay. The Menlo Park Life Sciences District is of particular concern because it is in an area of moderate to high liquefaction susceptibility¹ and one that could be impacted in the future by sea level rise. We also note its adjacency to residential neighborhoods in East Palo Alto.

We strongly recommend that no Biosafety Level (BSL)-3 labs be permitted in Menlo Park, and that BSL-4 labs also be excluded. We recommend that, if this project is approved, the permit stipulate that the facility not be equipped or permitted for Biosafety Level (BSL)-3 or BSL-4 activities, which pose the greatest risk if there is a release of dangerous, contagious organisms. We understand from comments at the Planning Commission study session on this project that Menlo Park does not currently have any BSL-3 labs. There are currently no BSL-4 labs in California.

Four biosafety levels (BSL), BSL-1 through BSL-4, are defined for all life sciences laboratories, in order of increasing requirements, to prevent harm to humans and the environment through

MTC/ABAG Hazard Map:

https://mtc.maps.arcgis.com/apps/webappviewer/index.html?id=4a6f3f1259df42eab29b35dfcd086fc8

¹CA Dept of Conservation Regulatory Maps, CGS Warehouse, Zones of Required Investigation https://maps.conservation.ca.gov/cgs/informationwarehouse/regulatorymaps/

release of a living organism (e.g., inoculated test animal, infectious agent, infected worker, accidents).² The BSL is determined based on the inherent danger of the organism and the type of research conducted. As the BSL level increases, <u>federally funded</u> laboratories must adhere to increasingly stringent National Institute of Health (NIH) standards for equipment, worker protection, decontamination, waste disposal, release incident reporting, and so forth._Unfortunately, <u>privately funded research and privately owned biotech R&D facilities</u>, such as that proposed for 1125 O'Brien, <u>are not required to adhere to the NIH requirements</u> for BSL levels 1 through 3. BSL-4 labs, which work with highly lethal agents such as Ebola, should never be allowed near residential areas.

Recently, the Sierra Club Loma Prieta Chapter organized a webinar titled <u>Planning for Life Sciences Development for Bay Area Cities</u>.³ The event featured experts from the Boston/Cambridge area, a historic hub for life sciences in the US, and included biosafety experts. <u>An important fact emerged</u>: several cities in the greater Boston/Cambridge metropolitan area have reversed their biosafety policies to no longer allow BSL-3 or BSL-4 labs in their cities, and more are joining their ranks. Some do not even allow BSL-2 labs. Please see a list of cities and links to their ordinances included <u>HERE</u>.

Why have they made these changes? With decades of experience with the industry and the growing awareness of the increasingly lethal agents used in BSL-3 "high-containment" labs, cities are now "walking-back" from allowing the high-risk labs into their communities.⁴

BSL-3 "high-containment" labs involve the higher-risk pathogens that are relatively very difficult to control, as they are usually airborne and very contagious when released. They require complete dependence on mechanical systems that can fail through human error, mechanical failure or disasters⁵. They work better in institutions such as universities that have layers of safety oversight committees to ensure an understanding of risks, transparency, regular reporting and inspections, and biosafety procedures for worker, public and environmental safety.

_

² Activities and projects conducted in biological laboratories are categorized by biosafety level. The four biosafety levels are BSL-1, BSL-2, BSL-3, and BSL-4, with BSL-4 being the highest (maximum) level of containment. There are additional specific rules and designations for animal research (ABSL), agricultural research (BSL-Ag), and other types of research. These other types of labs require their own specific set of rules and regulations, because they are dealing with larger organisms, such as plants, animals, and insects. https://www.phe.gov/s3/BioriskManagement/biosafety/Pages/Biosafety-Levels.aspx

³ "Planning for Life Sciences Development for Bay Area Cities," a Webinar for Municipal Leaders, March 2, 2023

⁴ "The asymmetric threat posed by biological weapons will continue to increase as new tools and techniques are developed ...by the society-wide economic, emotional, and government-destabilizing impacts caused by the COVID-19 pandemic. Indeed, it can be argued that the total cost of this pandemic—including the loss of life and the stress to the economy—could be rivaled only by the deployment of an atomic bomb."

https://www.hstoday.us/subject-matter-areas/counterterrorism/engineered-pathogens-and-unnatural-biological-weapons-the-future-threat-of-synthetic-biology/

⁵ Boston University, June 1, 2016: "A malfunctioning network switch at BU's National Emerging Infectious Diseases Laboratories (NEIDL) resulted in a shutdown of parts of the lab's ventilation monitoring system ...The University has suspended BSL-3 research until the outside engineers' review recommended remedial work to prevent future ventilation system malfunctions."

Menlo Park <u>does not have processes in place</u> to protect residents and the environment from risks at these facilities, nor are there any other local or state regulatory agencies with responsibility for ensuring that private biotech labs do not impact the community.

- There is no mention of biohazards, biosafety, or biosecurity in the Menlo Park Safety Element⁶, in Connect Menlo⁷, or in the zoning ordinance that established the Life Sciences District. The City is completely unprepared for a biohazard release incident.
- San Mateo County Environmental Health staff have reported⁸ that they have no authority or responsibility for biohazard incidents, with the exception of the Coronavirus pandemic. The State hazardous materials databases, which the fire department and emergency responders depend upon, include chemical and radiological hazards but do not include biological hazards. The federal government does not regulate or oversee privately funded biotech labs and the research they do other than licensing companies to work with hazardous organisms.
- The City's Life Sciences zone heavily impacts the East Palo Alto and Menlo Park's Belle
 Haven neighborhoods, already impacted and vulnerable residential areas and school sites,
 potentially endangering children and other residents with unknown infectious agents.
- This facility would be located within a few hundred yards of sensitive natural ecosystems
 that affect the Bay itself. Flooding and seismic events are known hazards in this part of the
 Bay Area, therefore ecological impact concerns of BSL-3 labs are a critical issue.

The federal government and the scientific community are expressing increasing concern about the growth of new risky research in privately funded BSL-3 labs and the lack of oversight⁹. Several recent news articles have elaborated on these concerns.¹⁰ ¹¹ Without

⁶ https://menlopark.gov/Government/Departments/Community-Development/Planning-Division/Comprehensive-planning/Housing-Element/2023-2031-Housing-Element-Update/Safety-Element

⁷https://menlopark.gov/Government/Departments/Community-Development/Planning-Division/Comprehensive-planning/ConnectMenlo

⁸ In a meeting with the San Mateo County Office of Environmental Health and the Sierra Club Biosafety working group on January 9, 2023 and including San Mateo County Supervisor Pine and staff on February 2, 2023.

⁹ The National Institutes of Health (NIH) have formed an advisory committee, the <u>National Science</u> <u>Advisory Board for Biosecurity</u> (NSABB). The NSABB has held meetings in 2022 and 2023 about Biosafety, with specific focus on Potential Pandemic Pathogen Care and Oversight (PC3O) and Dual Use Research of Concern (DURC). In a transcript of a NSABB Sept 2022 meeting a board member notes: "We have to deal with the problem of domestic research that's not funded by the US government. That's a big chunk right now, <u>especially out here in the west with Silicon Valley.</u>"

¹⁰ You should be afraid of the next "lab leak", NY Times Nov 23, 2021. " In fact, the most concerning aspect about high containment biolabs is that, considered as a collective, they may only be as safe as the worst lab among them. A breach or a breakdown at one could imperil us all."

¹¹ "Research with exotic viruses risks a deadly outbreak, scientists warn" Washington Post, April 11, 2023.

proper regulation or oversight required by the NIH or other public health agencies, allowing the proliferation of these facilities without appropriate controls presents a significant risk to public safety.

In Summary

- We strongly urge you to reject the establishment of any BSL-3 and BSL-4 labs in Menlo Park.
- 2. With respect to the 1125 O'Brien EIR, which does not address the concerns expressed in this letter, we request that the EIR evaluate the potential impacts on human health and the environment of an accidental release of a spectrum of biological agents that would potentially be allowed <u>based on the BSL levels that Menlo Park decides to allow for the building and that the building infrastructure will be designed to accommodate in the future. For example, if HVAC systems could be designed to include BSL-2 or BSL-3 with its positive air pressure requirements, the EIR should evaluate the consequences of a failure of that system and its impact on nearby residents and ecological receptors.</u>

Please note that, besides biosafety, this letter does not address any of the other issues which should be reviewed regarding this project, such as impacts on the nearby communities of EPA and Belle Haven, including noise (the city's noise standards for labs' HVAC equipment will need setbacks greater than in Menlo Park's current Life Sciences ordinance or sound barrier enclosures for rooftop equipment), lab lighting (requiring shades after hours for neighbors' protection), air quality of lab exhausts, shading by tall HVAC equipment, climate action plan impacts due to requests to allow gas-fired HVAC equipment and exemption from reach codes needed for climate action plan goals, excessive water and energy consumption, and other sustainability and environmental concerns.

Respectfully submitted,

Cc: Menlo Park City Council members

James Eggers, Executive Director, Sierra Club Loma Prieta Chapter Jennifer Chang Hetterly, Campaign Lead, Bay Alive, Sierra Club Loma Prieta

Dave Pine, Chair, Board Of Supervisors, San Mateo County < <a href="mailto:documents-super

Ray Mueller, Board of Supervisors District 3, San Mateo County < rmueller@smcgov.org

Gita Dev, Co-Chair, Sustainable Land Use Committee, Sierra Club Loma Prieta Chapter Gladwyn d'Souza, Chair, Conservation Committee, Sierra Club Loma Prieta Chapter

Len Materman, OneShoreline, San Mateo County < Len@oneshoreline.org >

A growing number of scientists are reconsidering the dangers of prospecting for unknown viruses and conducting other high stakes work with pathogens



Menlo Park Fire Protection District

170 Middlefield Road • Menlo Park, CA 94025 • Tel: 650.688.8400 • Fax: 650.323.9129

Website: www.menlofire.org • Email: mpfd@menlofire.org

#12 Chief
Mark Lorenzen

Board of Directors

Chuck Bernstein Gary Bloom Virginia Chang-Kiraly Robert Jones Robert J. Silano

March 30, 2023

Deanna Chow – Assistant Community Development Director

Re: Response to comment for the City of Menlo Park Safety Element: 2022-2023 Update.

Please find the following recommendations for consideration and inclusion to the Safety Element for building future resiliency for the City of Menlo Park.

Pg. 9 SB99 – City of Menlo Park and MPFPD shall identify and prioritize residential development without two evacuation routes and determine applicable solutions.

AB747. Even though we have an adopted LHMP, we recommend determining viability of the evacuation routes with projected population increases, continued road sharing and reducing road width or lanes.

Menlo Park Fire Protection District strongly recommends that the Fire District adopted Primary Response Routes, which are also recognized in the City of Menlo Park Housing/Safety Element be adopted as evacuation routes. These evacuation routes shall then be prioritized to be maximized for traffic flow and not allow restrictions be placed on them. Flexibility can be designed for safe traffic flow and then be optimized easily for evacuations.

Pg 31 – Safety Goal. The safety goal S1 – Assure A Safe Community. This includes community emergency preparedness. Being aware of the risks and potential is key to implementing community preparedness. The City of Menlo Park is immediately adjacent and in an area of influence to a High Severity Wildland Interface Zone. Highway 280 is the physical barrier. We need to recognize that we have a community that is at risk to the WUI and should be identified to be prepared as such. We recommend that the area West of Alameda de las Pulgas be identified as an adjacent area of influence to the WUI and incorporate safety measures to aid in prevention and conflagration in this community.

We strongly recommend a new Policy that would require Class A roofing and non-combustible siding for all new construction. S1.32 states this and should be stronger in identification.

Pg 35 – Fire Safety Policies.

S1.30 – Require adequate access and clearance, to the maximum extent practical, for fire equipment, fire suppression personnel, and evacuation for high occupancy structures in coordination with the MPFPD. Practice has been to be minimum with continued road width reductions, and reducing traffic lanes and increasing traffic calming. Maximum needs to be practiced and encouraged in high density development areas and wildfire areas of influence.

S1.38 Emergency Connectors and Evacuation Routes. Menlo Park is bifurcated by the railroad tracks and does not have any major arteries that connect West/East. Planning for increased mobility across the City, evacuation routes that can accommodate increased traffic flows need to be a priority along with slowing traffic for safety concerns.

The background is clear in identification of fire hazard severity areas and maintaining operation of essential public facilities, designing adequate infrastructure, evacuation routes with capacity and locations. This Safety Element addresses climate change and requires climate adaptation and resiliency strategies.

The MPFPD strongly recommends this identification and recommends stronger building code requirements for areas of influence to WUI, improved evacuation routes, reduction of hazardous trees and improved vegetation planning and management.

Pg 77 survey results show that residents' main concerns are drought and wildfire and smoke respectively. We need to address those concerns proactively within the City of Menlo Park.

Pg 101 – Economic Assets. Climate change may disrupt development through impacts to infrastructure and building. Without upgrades to infrastructure, issues such as strained power grid, rising costs for construction, or worsening roads could become more common due to wildfires, more frequent droughts, and less precipitation. Identify improving adopted and recognized primary response and evacuation routes.

Pg 102. The Menlo Park Fire District facilities are not identified as Vulnerable facilities.

Thank you for your consideration!

Jon Johnston
Division Chief/Fire Marshal

Environmental Justice Goal 1: Address unique and compounded health risks

Policy 1.1: Prioritize programs that address the unique and compounded health risks in Underserved Communities.

Policy 1.2: Reduce climate vulnerability in Underserved Communities.

Policy 1.3: Strengthen efforts to collaborate with residents in Underserved Communities on public improvement projects.

Policy 1.4: Prioritize active transportation (walking, bicycling, wheelchair, etc.) improvements, transit incentives, and neighborhood connectivity in Underserved Communities.

Program 1.A: Prioritize addressing the needs of Underserved Communities in the development of the City's 5-year Capital Improvement Plan.

Program 1.B: Prioritize the needs of those in Underserved Communities when developing Department workplans and budget recommendations. The departments shall coordinate to ensure consistency and reduce duplication of programs and services for the Underserved Communities and streamline efforts where feasible. Workplans should have specific, measurable goals with achievable deadlines.

Program 1.C: Seek grants that will specifically help address issues in Underserved Communities such as safe housing, increased tree coverage, recreational resources, active transportation, environmental concerns, air quality, and other

issues. Apply for at least three of these grants annually, beginning in the year following adoption of this element.

Program 1.D: Ease the permitting process for temporary street closures in Underserved Communities to facilitate farmers' markets, arts and craft fairs, bicycle and pedestrian events, and other public events. Inform residents and organizations in Underserved Communities of the permitting process and how to apply.

Program 1.E: Prioritize infrastructure funding allocated to the City from regional, statewide, and federal entities towards public improvement needs in Underserved Communities and to address climate change.

Program 1.F: In urban forest management planning, focus efforts for planting street trees in Underserved Communities.

Program 1.G: Consider community solutions for addressing concerns related to parking (e.g., idling and noise, parking availability challenges) and explore the creation of Residential Preferential Parking (RPP) programs.

Program 1.H: Ensure that disaster preparedness planning as described in the Safety Element includes multilingual and multimodal outreach in Menlo Park's Underserved Communities.

Program 1.I: An analysis of spending in Underserved Communities versus the city at-large should be prepared every two years and the results presented publicly to City Council by 2025.

Program 1.J: Create an Urban Forest Master Plan for the City of Menlo Park by 2026, which includes goals and milestones for Urban Canopy Expansion with a focus on Underserved Communities. Plant at least 75 trees in









Underserved Communities annually and expand City watering capacity until the UFMP is adopted.

Program 1.K: Within one year of Element approval and for each subsequent year of the planning period, issue a public report measuring progress, outcomes, and implementation of Environmental Justice Element Policies and Programs. Present the progress report publicly to City Council.

Program 1.L: Map tree canopy gaps in underserved areas within one year of element adoption and prioritize urban canopy expansion in communities vulnerable to urban heat effects, utilizing tools such as the Tree Equity Score.

Program 1.M: Within two years of Element adoption, begin renovating and retrofitting candidate public buildings in Underserved communities to serve as Climate Resilience Hubs as outlined by the California Strategic Growth Council. Candidate buildings should be places where the community already regularly gathers, such as libraries, community centers, or the Belle Haven Substation.

Program 1.N: By 2026, create policy for land under the jurisdiction of the Department of Public Works to require preservation of mature trees (defined as any species greater than 11.5" in diameter measured 54" above grade) during infrastructure modifications using solutions to retain them such as bulb-outs, basin expansion, and sidewalk re-routing.

Program 1.0: Immediately following Element adoption, review any ongoing, approved, or pending plans for development and proactively coordinate with developers to help preserve existing trees, immediately replace any that require removal, and explore opportunities to transplant trees and vegetation that has to be removed for development to other

places within Underserved Communities. Consider requiring multiple new trees be planted foreach mature tree removed.

Program 1.P: Support grant applications and projects from CBOs, non-profits, and research institutions that will specifically help address issues in Underserved Communities such as safe housing, increased tree coverage, recreational resources, active transportation, environmental concerns, air quality, and other issues.

Program 1.Q: Build city capacity, by hiring additional staff and dedicating additional resources, within the City Arborist department to implement equitable canopy expansion procedures and promote and maintain healthy and vibrant trees.

Environmental Justice Goal 2: Reduce pollution exposure and eliminate environmental inequities

Policy 2.1: Prioritize pollution reduction, air quality, and water quality programs that reduce inequitable exposure in Underserved Communities.

Policy 2.2: Maximize the positive impacts on environmental quality of Menlo Park's planning efforts.

Policy 2.3: Advance jurisdiction-wide collaboration to continually refine nature-based climate solutions that sequester carbon, restore ecosystems, mitigate flooding, and conserve biodiversity.

Policy 2.4: Implement regenerative land management practices at the city scale. Practice drawdown, reduce emissions, and improve watershed and human health.









Policy 2.5: Integrate urban greening into planned and future city infrastructure projects, including road improvements, parks, and private development, such as bioswales, raingardens, and habitat restoration.

Policy 2.6: Focus urban greening projects in areas lacking tree canopy and other urban greenery to provide health and safety benefits to residents, with a focus on underserved communities.

Program 2.A: Work with the Bay Area Air Quality Management District (BAAQMD) and other agencies to improve quality of local air quality monitors and to minimize exposure to air pollution and other hazards in Underserved Communities.

Program 2.B: Work with any identified significant stationary pollutant generators to minimize the generation of pollution through best available control technologies.

Program 2.C: Work with Caltrans to evaluate potential mitigation measures to reduce noise and air quality impacts from adjacent freeways and highways, particularly those impacting Underserved Communities.

Program 2.D: Review existing standard conditions of approval for discretionary projects and consider potential additions/enhancements that could further mitigate environmental issues that may arise during construction

Program 2.E: Consider amending the Zoning Code to allow neighborhood-serving retail uses within neighborhoods at key nodes to provide opportunities for retail services and microfulfillment within one-quarter mile of all residences. Permit these

neighborhood-serving uses with reduced parking requirements to encourage non-motorized travel to neighborhood retail.

Program 2.F: Within 3 years of Element adoption, work with Caltrans and other agencies to review truck routes and otherwise pursue reductions to diesel emissions in Underserved Communities.

Program 2.G: Implement and periodically update the City's 2030 Climate Action Plan to improve air quality and reduce greenhouse gas emissions.

Program 2.H: Ensure that zoning and other development regulations require adequate buffering between residential and industrial land uses.

Program 2.1: Ensure the sustained engagement and involvement of underserved communities in long term adaptation planning projects related to sea-level rise and coastal flooding. Maintain membership of and partnership with the San Francisquito Creek Joint Powers Authority during their oversight of levee installations and expansions protecting underserved communities.

Program 2.J: Require and incentivize green infrastructure in future developments and when possible, use green infrastructure as a preferred alternative.

Program 2.K: Develop a program to work with public and private landowners to decrease the risk of flooding by advancing watershed management projects that reduce and/or store runoff during rainfall events, including the installation of green infrastructure and Low Impact Development (LID) practices, and improve the condition in the floodplain, for example through floodplain restoration or improvement.









Program 2.L: Restore and enhance parks, natural lands and large open spaces and explore expansion of the City's natural areas preservation system through land transfers and acquisitions of undeveloped/unprotected private and public lands by 2030.

Program 2.M: Adopt a comprehensive and multidepartmental strategy to integrate greening into new city project planning and development.

Program 2.N: Design roadway projects to be attractive and, where possible, to include trees, landscape buffer areas, public art, public space, and other visual enhancements. Emphasize tree planting and landscaping along all streets.

Program 2.0: Establish requirements for major development and redevelopment projects to construct and maintain urban greening projects in the adjacent public right of way.

Program 2.P: Within two years of element adoption, require greening in all new development and redevelopment that supports other community benefits, such as shade for walking and biking routes. Include greening elements as a primary project scoring criteria for bike improvements.

Program 2. Q: Focus green stormwater improvements for areas at risk of flooding with an emphasis on underserved communities.

Program 2.R: Coordinate with responsible parties to prevent sewage discharges near the community during large stormwater events. In the event of occurrence, conduct proactive, extensive, and prolonged community outreach and education to inform underserved communities of protective actions and risks. Report instances of discharge to City Council promptly.

Program 2.S: Within two years of Element adoption convene a Disaster Preparedness and Response commission or working group dedicated to improving coordination between volunteer groups, area CERTs, Menlo Park Fire Protection District, Schools, Faith leaders, City Staff and other first response organizations.

Program 2.T: After element adoption, conduct annual disaster preparedness fairs in Underserved Communities and regularly conduct proactive outreach and engagement to encourage residents to sign up for emergency alert systems.

Program 2.U: Provide material and logistical support to volunteer organizations, NGOs, and CBOs active in times of disaster.

Program 2.V: Within 3 years of Element adoption, update floodplain management regulations to align with the latest State and OneShoreline recommendations and incorporate future conditions brought on by climate change, including future increases in flooding, sea level rise, and groundwater rise.

Program 2.W: Within two years, maximize the Benefits of the National Flood Insurance Program's Community Rating System (CRS) to the greatest extent possible to reduce the costs of flood insurance on Underserved Communities. The City should establish participation in CRS and realize the full extent of the program's benefits, which reduce flood insurance premiums and can help save lives and property when a flood occurs.

Program 2.X: Within one year of element adoption, work with SAMTrans, Meta, and any other large employers who use buses within city jurisdiction to ensure only electric buses are running through communities or create a feasible path to earliest possible implementation. Coordinate with School Districts to support their adoption and use of electric buses.









Program 2.Y: Within 3 years create an illegal dumping hotline or reporting website to streamline responses and amelioration of illegal dumps. Coordinate with Recology to ensure illegal trash dumps are cleared within 72 hours. Conduct proactive outreach to ensure families are aware of free trash pickup days.

Program 2.Z: Ensure efforts by other agencies to ameliorate hazardous, polluted, or toxic sites are incorporating sea-level rise and groundwater rise in their remediation decisions. Report progress on site cleanup annually to City Council and affected communities.

Program 2.AA: Within one year of Element adoption, begin proactive education and outreach about Air Quality and protective actions that can be taken to minimize exposure. Support the distribution of air purifiers or other air cleaning devices within underserved communities and vulnerable residents and include reports on progress every other year.

Program 2.AB: Within two years of Element adoption, install cameras in areas where garbage is regularly dumped. Post signs outlining the consequences of illegal dumping in locations where it regularly occurs.

Program 2.AC: Encourage shared commute programs and alternative methods of travel for city events, meetings, and official business.

Program 2.AD: Consider installing distributed solarpanels and battery storage over city owned parking lots for resiliency and heat reduction.

Program 2.AE: Reduce Minimum Parking Requirements and Set parking Maximums for commercial development.

Program 2.AF: Work with public utilities to identify opportunities to move electrical cables underground to promote resilience during storms.

Explore reclassification of streets in disadvantaged communities to reduce speed limits and limit cut-through traffic and allowed uses.

Program 2.AG: Within three years of Element Adoption, coordinate with Caltrans to install improved vegetative buffers between adjacent freeways and highways to reduce noise and air quality impacts.











Environmental Justice Goal 3: Equitably provide appropriate public facilities to individuals and communities

Policy 3.1: Prioritize public facility programs that provide appropriate public facilities in Underserved Communities.

Policy 3.2: Public facilities shall be accessible to all community members, especially those in Underserved Communities.

Policy 3.3: Support community health programs and best practices that increase access to public health resources for Underserved Communities in collaboration with County health services.

Policy 3.4: Encourage a range of health services in locations that are convenient and accessible to the community.

Policy 3.5: Coordinate with local school districts, transit agencies, and other public agencies to provide adequate public facilities, improvements, and programs in Underserved Communities

Program 3.A: Ensure the City provides equitable public improvements (e.g., siting and funding) to Underserved Communities.

Program 3.B: Consider high-speed internet access as essential infrastructure to be provided in Underserved Communities. This is critical to reduce/eliminate inequities in communication and educational opportunities. Work with internet service providers to support affordable access for low-income households, potentially in partnership with neighboring jurisdictions or state agencies. Conduct community workshops to improve internet literacy and technological skills.

Program 3.C: Work with local stakeholders (such as school districts or companies) to analyze joint use agreements at local schools to

enable recreational fields to be used by the community at appropriate times within one year of Element adoption.

Program 3.D: Consider affordable childcare and after school care (particularly on-site after school care) as community amenities eligible for City funding support in Underserved Communities.

Program 3.E: Provide a park system that provides all residents of all ages, income levels, genders, and lifestyles, with access to parks, community centers, sports fields, trails, libraries, and other amenities.

Program 3.F: Ensure that new public facilities are well designed, energy efficient, maintained, and compatible with adjacent land uses.

Program 3.G: Fully implement the City's Transportation Master Plan in Underserved communities within four years of Element Adoption. Support citywide efforts to create a network of safe, accessible (including ADA accessible where appropriate) and appealing pedestrian and bicycle facilities. Issue a report on progress two years following element adoption.

Program 3.H: Encourage local transit providers to establish and maintain routes and services that provide Underserved Communities with convenient access to health service facilities.

Program 3.1: Continue to pursue strategies including partnerships with other transportation providers to provide a comprehensive system of para-transit service for seniors and people of all abilities and enhance service within the city and to regional public facilities, especially for access to health care and other needs.

Program 3.J: Identify means of support for a city-wide paramedicine program providing health care delivery, pop-up clinics, and home visits, especially to those most vulnerable or underserved, such as seniors and residents of Underserved Communities through partnering with health care services.









Program 3.K: Provide a community health clinic in Belle Haven through partnerships or other agreements with a health care specialist within 5 years of Element Adoption. Work with developers to prioritize the inclusion of a pharmacy in addition to plans to develop a grocery store.

Program 3.L: Offer yoga classes at new community center.

Program 3.M: Offer substantially reduced costs for recreation activities, particularly to residents of underserved communities.

Program 3.N: Explore opportunities to sponsor regular community physical activites, such as walking groups or hiking programs for each age group.

Program 3.0: Provide a community bank or banking services in Belle Haven through partnerships or other agreements with a banking specialist within 8 years of Element Adoption.

Program 3.P: Provide public restroom facilities at all parks within 3 years of Element Adoption.

Program 3.Q: Ensure equitable access to programs at the new community center by ensuring subsidized rates and proactive, multilingual, and multimodal outreach for residents of underserved communities.

Program 3.R: Expand hours for public recreation facilities to at least 9pm Monday through Friday to allow working people to take advantage of the facilities and remain open on weekends.

Program 3.S: Work with relevant departments to install infrastructure allowing for easily disposal of pet and animal waste at parks and along highly trafficked streets.

Program 3.T: Monitor programming at community centers for usage, popularity, and equitable accesss. Update programming and outreach methods to address inequitable access.

Program 3.U: Ensure there is a safe, well-lit, and highly visible path connecting residential areas to the new community center.

Program 3.V: Include murals that reflect the diversity and culture of underserved communities at community centers and throughout the neighborhood. Include community artifacts and testaments to community history in the community center.

Program 3.W: Ensure community programming for all age groups, including older teens and older adults not considered seniors.

Program 3.X: Honor all culturally relevant holiday events at the community center to foster a feeling of belonging among all residents.

Program 3.Y: Work with schools to understand preferred amenities and activities that can be included at community center.









Environmental Justice Goal 4: Promote access to affordable healthy and high-quality foods

Policy 4.1: Prioritize adequate food access to fresh and healthy foods for all residents, particularly those in Underserved Communities.

Program 4.A: Work with grocery stores and online food service delivery and meal providers to provide increased access to high-quality affordable and healthy food. Encourage and support the acceptance of SNAP (Supplemental Nutrition Assistance Program), CalFresh, and any other governmental food assistance program and reduced or waived delivery fees to combat food insecurity.

Program 4.B: Encourage and facilitate the establishment and operation of a farmer's market(s), farm stands, ethnic markets, mobile health food markets, and convenience/corner stores (that sell healthy foods including fresh produce) in Underserved Communities. Within one year, coordinate and implement a recurring physical farmer's market at the Community Center or Library in underserved communities.

Program 4.C: Encourage healthy food options including vegan and vegetarian options at all municipal buildings and at City events where food is made available by the City. Prefer providing food from local small businesses or local farmers.

Program 4.D: Encourage and simplify the process of developing community gardens within or adjacent to neighborhoods and housing development sites. This could include allowing community gardens as an amenity in required open space areas of new multifamily and mixed-use

development projects, identifying properties suitable for community gardens on vacant or undeveloped lots, or other opportunities for community-supported agriculture within the community. Facilitate the creation of one new community garden within three years of Element adoption.

Program 4.E: Facilitate the installation of community gardens at senior centers and senior housing facilities. Facilitate the completion of at least one such installation within three years of Element adoption.

Program 4.F: Inform low-income households and people experiencing homelessness about food assistance programs through multilingual fliers, community events, information at shelters and food banks, as well as other appropriate outreach methods and the Homeless Outreach Team. Connect them with CBOs or non-profits who can help them apply and receive assistance.

Program 4.G: Offer free or subsidized space at Farmer's Markets for local farmers who offer healthy, fresh, and affordable food for Underserved Communities. Conduct widespread outreach and engagement to advertise these markets.

Program 4.G: Create programs that make smaller planter boxes or garden beds accessible for apartment dwellers.









Environmental Justice Goal 5: Provide safe and sanitary homes for all residents

Policy 5.1: Prioritize housing programs that provide safe and sanitary homes in Underserved Communities.

Policy 5.2: Maintain and develop safe and sanitary housing across all locations and affordability ranges.

Policy 5.3: Support housing development distribution throughout the city and not concentrated within Menlo Park's Underserved Communities.

Program 5.A: Identify and resolve, to the extent feasible, any potential toxic soil contamination, particularly in Underserved Communities.

Program 5.B: Support the Low Income Household Water Assistance Program (LIHWAP) administered by the California Department of Community Services and Development with outreach to potentially eligible households.

Program 5.C: As part of an anti-displacement strategy, create a rental inventory to determine renter stability, monitor price fluctuations and evictions in the community, and determine the number of vacant homes by the first quarter of 2025.

Program 5.D: Create or partner with providers to provide a multilingual tenant protection hotline for renters with questions. If such resources already exist, conduct proactive outreach and education to inform the community of available resources. Hold culturally competent, in-language outreach workshops at least three times per year, beginning no later than 2024. Provide an annual update on progress.

Program 5.E: As part of an anti-displacement program and to ensure stable housing, create a right to legal counsel for tenants facing eviction. Conduct community outreach, education, an engagement to ensure renters are aware of this resource. Include progress reports on usage annually.

Program 5.F: Create a Community Land trust or other fiscal vehicle to purchase land to develop for deeply affordable housing.

Program 5.G: Create a program/conduct community outreach to help prospective first-time homeowners navigate the process. Reach out to NGOs/CBOs who conduct this work to facilitate workshops for residents in underserved communities.

Program 5.6: Within two years of Element adoption, conduct a feasibility analysis to determine the potential to expand current rent control laws to apply to single family homes and newer construction. Explore possibilities for exceeding rent control standards established by state law.

Program 5.7: As a condition for City-level incentives for electrification of rental properties, that any upfront investment costs are not passed along to tenants through rent increases, or by other means. This ordinance should go into effect by January 2024, along with other high priority Housing Element anti-displacement programs, as described in Housing Element Program H2.E**Program 5.8**: Explore the creation of a new ordinance to prohibit rent increases for a period of time following a code enforcement against a landlord.

Environmental Justice Goal 6: Encourage physical activity and active transportation









Policy 6.1: Prioritize programs that encourage physical activity in Underserved Communities.

Policy 6.2: Support physically active lifestyles through investment in complete streets and active transportation (walking, bicycling, wheelchair, etc.) and safety in Underserved Communities

Policy 6.3: Prioritize the implementation of traffic and transit improvements in Underserved Communities that reduce the speed of vehicles, limit cut through traffic, and make streets comfortable and accessible places for everyone to use.

Policy 6.4: Integrate green stormwater infrastructure into traffic calming improvements.

Program 6.A: Identify and eliminate, barriers to outdoor physical activity, such as damaged, incomplete, blocked, or littered sidewalks and bike paths, lack of safe street crossings and direct connections, excessive speeding, insufficient lighting, and lack of landscaping and shade trees along streets in Underserved Communities.

Program 6.B: Develop and implement education campaigns to increase the safety and comfort of people waking, bicycling and taking transit. These efforts should include education for people using all modes.

Program 6.C: Within two years of Element adoption, install on lvy Dr., Hamilton Avenue, and at public buildings and parks, adequately bright lighting to encourage walking and safe travel. Subsequently, conduct community outreach to identify other streets and locations with inadequate lighting.

Program 6D: Within two years of Element Adoption, create safe pedestrian street crossings at all Willow Road intersections.

Program 6E: Within one year of Element Adoption, coordinate with CalTrans to change traffic light timing for left turns into the neighborhood when there is no West bound traffic.

Program 6F: Install barriers to excessive speeds and stop signs that flash when car approaches

Program 6G: Within one year of element adoption, begin the process of removing polls, signs, or other impediments in the center of sidewalks and place in street or in the public right of way. Coordinate with relevant agencies and authorities or seek waivers for instances of conflict with state mandates.

Program 6H: Work with RCSD to hire crossing guards.

Program 6I: Install bike lanes on lvy Drive.

Program 6.J: Within a year of Element Adoption, improve the enforcement of speed limits in Underserved communities, particularly around schools during drop-off and pick-up periods.

Program 6.K: When upgrading or installing transportation infrastructure, prioritize the usage of Universal Design principles and design strategies that allow access for all people.

Program 6.M: Prioritize opportunities to expand pedestrian connections within and between neighborhoods.

Environmental Justice Goal 7: Create equitable civic and community engagement

Policy 7.1: Prioritize civic and community engagement programs that enhance the participation and inclusion of Underserved Communities.

Policy 7.2: Keep residents informed about governmental meetings and actions.









Policy 7.3: Treat all members of the community fairly and promote equity and capacity building toward creating a healthy environment and just community.

Policy 7.4: Ensure transparency and accessibility in government and decision making.

Program 7.A: Promote and evaluate capacity-building efforts to educate and involve traditionally underrepresented populations and those in Underserved Communities, in the public decision-making process.

Program 7.B: Partner with community-based organizations that have relationships, trust and cultural competency with target communities to outreach on local initiatives and issues.

Program 7.C: Distribute City information such as numbers to call for enforcement, programs, housing needs, and general City information in Underserved Communities and in appropriate languages.

Program 7.D: Create internal policies to ensure representation from all districts on City boards and commissions within one year of Element adoption.

Program 7.E: Ensure that all City activities are conducted in a fair, predictable, and transparent manner.

Program 7.F: Inform the public on decisions – and seek feedback on decisions – using multiple communication methods, including traditional and online forms of communication.

Program 7.G: Proactively engage the community in planning decisions that affect their health and well-being.

Program 7.H: Evaluate protocols around scheduling of public meetings to allow for a wide range of participation options.

Program 7.I: Initiate outreach efforts as early as possible in the decision-making process before significant resources have been invested.

Program 7.J: Support local media, including alternative media, in publicizing accurate information and the community's opinions about planning efforts in the city.

Program 7.K: Inform the public on City-run and other programs that provide support for household rehabilitation, utility bill expenses, and other costs that put low-income households at risk of displacement.

Program 7.L: Utilize culturally appropriate approaches to public participation and involvement.

Program 7.M: Conduct broad outreach on public hearings that affect the environment in languages used by the community.

Program 7.N: Provide all written notices and other announcements in multiple languages.

Program 7.O: Offer interpretation services at all meetings and workshops on issues affecting the environment.

Program 7.P: Consider offering childcare at key meetings and workshops on environmental issues affecting entire neighborhoods and the city as a whole.

Program 7.Q: Annually evaluate the City's progress in involving the broader community in decisions affecting the environment and quality of life.

Program 7.R: Conduct open meetings on issues affecting land use and the environment.

Program 7.S: Coordinate outreach efforts between City departments to avoid duplication and ensure that all Menlo Park community stakeholders receive notification and information.

Program 7.T: Develop educational workshops for City staff to understand social injustice and housing needs pertaining to equity, diversity, and inclusion.

Program 7.U: Consistently provide training for decision makers, City staff, applicants, and public on social justice issues that affect community members.

Program 7.V: Fund bias and sensitivity training for law enforcement who may interact with historically discriminated groups, particularly people with disabilities and developmental disabilities by 2025. Include an annual progress report.

Program 7.W: Continually evaluate City laws, ordinances, practices that hinder equity.

Program 7.X: Within two years of Element adoption, hire and train two dedicated outreach worker to connect residents in underserved communities with pre-existing city and state resources as well as encourage resident participation in public meetings, events, and decision making.

Program 7.Y: Within two years of Element adoption develop and implement a system to compensate City Councilors and Planning









Commissioners for the time they spend in their positions to make the positions more accessible to residents of Underserved Communities.

Program 7.Z: Twice annually, beginning immediately following Element Adoption, conduct City Council meetings in Underserved Communities. Program 7.AA: When a meeting will have a disproportionate effect on an Underserved Community, look to schedule all public meetings regarding that topic in underserved communities.

Program 7.AB: Within two years, establish policies and practices to fairly compensate residents from underserved communities for their time and expertise in service of city projects.

Program 7.AC: Conduct annual evaluations of outreach methods to ensure equitable engagement in public processes from residents of underserved communities. Adjust outreach strategies to reflect best practices and results.

Program 7.AD: Consider the creation of a Para-Transit services like shuttles to help residents attend public functions.









ATTACHMENT Q

Sample Refinement Framework Matrix												
Goal #	Program #	Sample Program Text	Program Topics	Sample Program#	Lead City Department or Division	Supporting City Deparment or Division and other resources	Funding Source	Urgency	Effort/Cost	Impact	Program Score	Staff Recommendation
Goal # the program will fall under in the Revised Public Review Draft EJ Element	Review	Program text in the CRC-generated document that collected community suggestions and was published for June 20, 2023 Study Session (Staff Report Attachment Q)	Topic(s) that the program can be categorized by (e.g., healthy food access, climate change, transportation)	Program # in the CRC-generated document that collected community suggestions and was published for June 20, 2023 Study Session (Staff Report Attachment Q)	City department/division with primary lead responsibility	Supporting City department/division or other resources such as community- based organizations	Potential primary funding source	Level of urgency or need for the action (especially including community input about needs) Rating of 1-3 with 3 being the highest urgency	necessary to implement the action) Rating of 1-3	impact or value of the action to the community (which can be qualitative)	+ Impact rating A higher score generally - but not always -	Staff recommendation for program text and prioritization based on refinement of community feedback and program scoring
4	В	Inform low-income households and people experiencing homelessness about food assistance programs through multilingual fliers, community events, information at shelters and food banks, as well as other appropriate outreach methods and the Homeless Outreach Team. Connect them with CBOs or non-profits who can help them apply and receive assistance.	Healthy Food Access; Public- Private Partnerships	4 .F	Housing Division	Outreach Partners, Homeless Outreach Team, Non-Profit Organizations	General Fund, Outside Grants	3	1	1	5	Collaborate with community-based organizations and/or nonprofits to inform low-income households and people experiencing homelessness about food assistance programs Begin outreach by mid-2024.



GENERAL PLAN ENVIRONMENTAL JUSTICE AND SAFETY ELEMENTS STUDY SESSION

June 20, 2023





STUDY SESSION PURPOSE



- Review the Environmental Justice (EJ) and Safety Elements and their regulatory context
- Revisit community outreach completed so far and common feedback received
- Introduce a recommended refinement framework
- Receive guidance/confirmation from the City Council and Planning Commission regarding the recommended refinement framework
- Receive community feedback







GENERAL PLAN ELEMENTS



The General Plan guides planning decisions across the community

* Housing Element Update Project component



IMPLEMENTING GENERAL PLAN ELEMENTS



Goals

Broad desired results

Policies

Principles or approaches to achieve goals

Programs

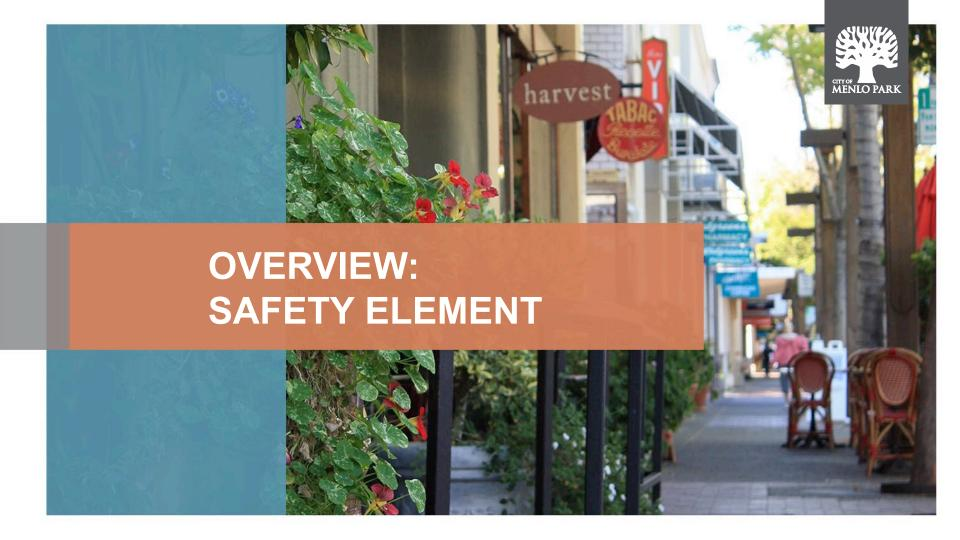
Precise actions to implement policies and goals





MAJOR MILESTONES

- Dec. 2022: Draft EJ and Safety Elements published
- Jan. 2023: Housing Element adopted and SEIR certified (Upcoming June 27 City Council meeting to review draft revisions to Housing Element)
- Feb. 2023: Two community meetings at Belle Haven Branch Library to introduce the draft EJ and Safety Elements
- June 2023: Study Session 1
- Fall 2023: Study Session 2 will present additional community feedback refinement results and recommended policies, programs, and prioritization with revised Draft EJ and Safety Elements







SAFETY ELEMENT UPDATE

- Element purpose: To identify and appraise risks in the community and provide high-level strategies for mitigating risks and ensuring the wellness of the community, city services, and infrastructure
- Last update: 2013
- Current update: Focused update to address new State-required topics
 - Climate change adaptation and resiliency
 - Wildfire hazards and risks
 - Identify residential developments without at least 2 emergency evacuation routes
- Aligned with:
 - San Mateo County Multijurisdictional Local Hazard Mitigation Plan (2021)
 - City's 2030 Climate Action Plan (CAP)
 - San Mateo County's 2015 Emergency Operations Plan (EOP)





LOCAL HAZARD MITIGATION PLAN

- Collaborative effort:
 - 36 planning partners, including all 20 cities/townships in the county
- Community involvement:
 - Over 2,000 survey responses received
- Contents specific to Menlo Park:
 - Risk and vulnerability assessment
 - Mitigation actions to reduce injury and damage
 - Assessment of capability to implement mitigation actions
 - Hazards risk ranking: 1) flood, 2) earthquake, and 3) sea level rise/climate change





SAFETY ELEMENT IMPLEMENTATION

City Code Updates

Development Application Review

Organizations (e.g., Police, Fire) Collaboration with County and State Agencies



SAFETY ELEMENT GOAL: ASSURE A SAFE COMMUNITY



Safety Element policies cover the topic areas listed below.

Specific implementing programs are associated with these topics.

- General Safety Policies
 - New Policy: Mitigation and Disaster Recovery Funding
- Geologic and Seismic Safety Policies
- Hazardous Materials Policies
- Flood Control, Tsunami and Dam Safety Policies
- Fire Safety Policies
- Public Safety and Emergency Response Policies
 - New Policies: Public Health; Heat Adaptation
 - New Programs: Senior Outreach; Public Communication; Public Heat Respite;
 Heat Island Minimization; Emergency Preparedness for Sensitive Populations







WHAT IS ENVIRONMENTAL JUSTICE?

The fair treatment of people of all races, cultures, and incomes with respect to the development, adoption, implementation, and enforcement of environmental laws, regulations, and policies.

- State of CA Assembly Bill No.1628 (2019)



WHAT IS THE OBJECTIVE OF PLANNING FOR ENVIRONMENTAL JUSTICE?



To foster well-being and eliminate unique, unequal, and unfair public health risks in the Menlo Park neighborhoods where those risks are concentrated.



REGULATORY CONTEXT: SENATE BILL 1000 (SB 1000)



Local governments are required to analyze whether they have "Disadvantaged Communities" in their jurisdictions and develop an EJ Element if they are present.

Based on community outreach, these neighborhoods are being called "Underserved Communities" in Menlo Park.



REGULATORY CONTEXT: GOVERNMENT CODE 65302(H)(1)



EJ Element required topic areas:

- 1. Prioritize the Needs of Underserved Communities
- 2. Reduce Pollution Exposure
- 3. Improve Access to Public Facilities
- 4. Promote Food Access
- 5. Promote Safe and Sanitary Housing
- 6. Promote Physical Activity
- 7. Promote Civic Engagement





HOW DO WE PLAN FOR ENVIRONMENTAL JUSTICE?

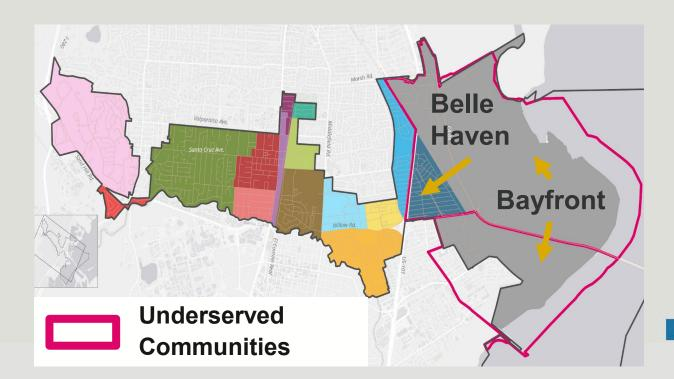
Menlo Park Neighborhoods

- Allied Arts Stanford Park
- Bayfront
- Belle Haven
- Central Menlo
- Downtown
- El Camino Real Corridor
- Felton Gables
- Linfield Oaks
- Park Forest Spruce San Antonio
 - **Sharon Heights**
- South of Seminary Vintage Oaks
- Stanford Hills
- Suburban Park Lorelei Manor -Flood Triangle
- The Willows
- **VA Medical District**
- West Menlo
- City Boundary



MENLO PARI

1. LOCATE COMMUNITIES THAT **FACE UNIQUE, UNEQUAL, AND UNFAIR HEALTH RISKS**





2. TAKE ACTION TO REDUCE THOSE UNIQUE, UNEQUAL, AND UNFAIR HEALTH RISKS





1. Address unique and compounded health risks.



2. Reduce pollution exposure and eliminate environmental inequities.



3. Equitably provide appropriate public facilities to individuals and communities.



4. Promote access to affordable healthy and high-quality foods.



5. Provide safe and sanitary homes for all residents.



6. Encourage physical activity and active transportation.



7. Create equitable civic and community engagement.



COMPLETED OUTREACH AND MILESTONES



March - June 2021

Countywide LHMP Outreach Events (12)

June 2021

CRC LHMP Community
Event

July 2021

Housing Element Update Project Introduction Webinar

August 2021

Community Housing Element Update Survey August 2021

Community Meeting:
Housing Equity, Safety, and
Environmental Justice

August 2021

Pop-up Meetings: Downtown Farmers Market (2) Belle Haven Shopping Center Mi Tierra Linda

April 2022

Neighborhood Profiles Released April 2022

Community Meeting: Introduction to Environmental Justice and Safety May 2022

CRC Outreach Meetings Belle Haven (3)

May – July 2022

Menlo Park Environmental Justice and Safety Survey

December 2022

Draft EJ and Safety Elements Released

February 2023

Community meetings: Environmental Justice and Safety Elements (2)



SAFETY ELEMENT COMMUNITY FEEDBACK THEMES



General Safety

Develop policies for and manage risks from life sciences and bio-tech industry

Geologic and Seismic Safety

- Acknowledge the presence and regulatory impact of earthquakerelated maps prepared by the CA Geological Survey
- Address concerns for the HayWired Scenario and its potential impacts

Public Safety and Emergency Response

- Follow FEMA guidance for a Whole Community Approach to Emergency Management
- Emphasize collaboration following evidence-based practices



EJ ELEMENT GOAL 1: ADDRESS UNIQUE AND COMPOUNDED HEALTH RISKS COMMUNITY FEEDBACK THEMES



- Asthma and other respiratory issues are community concerns due to the increase in construction
- Heat-related health issues are concerns that can be supported with increased access to air-conditioned public spaces
- Danger to pedestrians, particularly children, can be minimized with more school crossing guards



EJ ELEMENT GOAL 2: REDUCE POLLUTION EXPOSURE AND ELIMINATE ENVIRONMENTAL INEQUITIES COMMUNITY FEEDBACK THEMES



- Rapid development in Belle Haven and Bayfront increases concerns for pollution and traffic congestion
- Address traffic congestion by increasing signage and reevaluating signal light timing
- Address illegal dumping and increase area security
- Noise pollution is a concern, particularly from speeding cars/Highway 101
- Address flooding and pothole issues in Belle Haven and Bayfront
- Interest in incentives and support for air purification tools



EJ ELEMENT GOAL 3: EQUITABLY PROVIDE APPROPRIATE PUBLIC FACILITIES TO INDIVIDUALS AND COMMUNITIES COMMUNITY FEEDBACK THEMES



- Increase the tree canopy in and around Belle Haven and the Bayfront area
- Menlo Park Community Campus (MPCC) should prioritize affordable educational classes and training programs for the community
- Encourage local hiring for MPCC
- Desire for a health clinic, pharmacy, bank, and an affordable grocery store
- Concerns for less school-access opportunity for Belle Haven students
- Provide animal waste disposal stations, enhanced street cleaning, and more stop signs



EJ ELEMENT GOAL 4: PROMOTE ACCESS TO AFFORDABLE HEALTHY AND HIGH-QUALITY FOODS



COMMUNITY FEEDBACK THEMES

- Interest for a subsidized farmer's market near MPCC is desirable
- The relatively high cost and low-quality food provided at schools is a concern
- Stores and services geared toward persons of color and seniors are desirable



EJ ELEMENT GOAL 5: PROVIDE SAFE AND SANITARY HOMES FOR ALL RESIDENTS COMMUNITY FEEDBACK THEMES



- Build new housing sensibly and spread-out higher density housing citywide
- Interest in accessory dwelling units (ADUs) but concern about lengthy, complicated, and expensive process
- City should help with pest management
- Concern for the unhoused
- City should explore rent control and/or tax breaks
- City should prioritize anti-displacement measures and affordable housing



EJ ELEMENT GOAL 6: ENCOURAGE PHYSICAL ACTIVITY AND ACTIVE TRANSPORTATION COMMUNITY FEEDBACK THEMES



- Repair sidewalks and potholes and increase accessibility
- Increase lighting along streets and at parks (especially important for kids and seniors)
- Increase bike lanes and safe walkways



EJ ELEMENT GOAL 7: CREATE EQUITABLE CIVIC AND COMMUNITY ENGAGEMENT COMMUNITY FEEDBACK THEMES



- Prioritize resources/information for low-income individuals, especially important for persons living with disabilities
- A desire for greater communication by the City regarding upcoming construction projects and their potential impacts
- A desire for greater programs and services to help the communities engage/participate, especially those north of Highway 101
- Hold more public meetings in Belle Haven





EJ ELEMENT REFINEMENT FRAMEWORK OBJECTIVES



- 1. Translate community feedback into a list of actionable policies and programs that reflect:
 - Robust community input
 - City resources, capacity, and authority
- 2. Practice transparent decision-making
- 3. Establish accountability processes for EJ Element implementation and tracking over time



INTEGRATING COMMUNITY FEEDBACK INTO EJ POLICIES AND PROGRAMS Goal Proposed Policy or Program



Cross-reference across other elements to omit duplicates

32





ioal

Proposed Policy or Program

Theme

Group proposed policies/programs by theme/topic

Put programs in logical order for implementation





ioal

Proposed Policy or Program

Theme

Example: Tree Canopy

- 1. Map tree canopy gaps in underserved areas
- 2. Require preservation of mature trees
- 3. Proactively coordinate with developers to help preserve, replace, and/or transplant trees
- 4. Focus efforts for planting street trees in Underserved Communities
- 5. Create an Urban Forest Master Plan





Goal	Proposed Policy or Program	Theme	Timeframe
------	----------------------------------	-------	-----------

- 1. Short Term
- 2. Medium term
- 3. Long Term

Include specific time horizons





	Urgency	Timeframe		Proposed Policy or Program	Goal
--	---------	-----------	--	----------------------------------	------

Score programs

Including community-identified needs/levels of urgency





Score programs





Goal	Proposed Policy or Program	Theme	Timeframe	Urgency	Effort/Cost	Impact
------	----------------------------------	-------	-----------	---------	-------------	--------

Score programs

Highest priorities =
high need
low cost
high impact



REFINEMENT FRAMEWORK CONSIDERATIONS



- Prioritize policies/programs that directly shape City decision-making processes to ensure Underserved Communities in Menlo Park are being prioritized in program implementation and across City functions
- Policies/programs with highest urgency and/or that require less effort or less funds should be prioritized as short-term
- Long-term and/or high-cost policies/programs can be a high priority if they are high impact. These programs may require phased implementation
- Some community-identified needs may require long term policies/programs to allow time for the thinking, collaboration, and outreach that is needed to determine how to best address those needs through actionable programs





IMPLEMENTATION PLAN MAY INCLUDE:

- Departments Responsible for Implementation
- Potential Partners
- Funding Sources
- Metrics for Tracking Progress
- Reporting Processes



EJ AND SAFETY ELEMENTS STUDY SESSION FEEDBACK PROMPTS



Is the recommended refinement framework for the EJ Element appropriate?

What community feedback themes, topic areas, or policies and programs have the greatest urgency/highest prioritization?





NEXT STEPS

- Study Session 1 feedback will help inform the revision of the draft EJ and Safety Elements
- Study Session 2 (tentatively fall 2023)
 - Present revised draft EJ and Safety Elements, which would further incorporate the community, City Council, and Planning Commission feedback, including recommended policies and programs and prioritization
 - Following Study Session 2, additional refinements, as needed, would be made to the EJ and Safety Elements
- Planning Commission recommendation and City Council action (tentatively winter 2023/2024)
 - Planning Commission would make a recommendation regarding adoption of the elements to the City Council and the City Council would be the final reviewing/approving body

