**City of Menlo Park** 

Introduction to Environmental Justice and Safety Community Meeting

April 5, 2022

Ciudad de Menlo Park

Introducción a la Justicia y Seguridad Ambiental Reunión Comunitaria

5 de abril de 2022

#### STEP 1

To activate the interpretation, you must find the world symbol at the bottom right of your control bar (INTERPRETATION) and click.



#### (Phone/Tablet Only)

If you have entered from your phone/tablet you must:

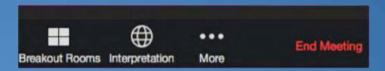
Look for the three dots or "MORE" and then look for the language interpretation and click English.

Press "DONE" / "LISTO" or "TERMINAR"



#### PASO 1

Para activar la interpretación en español, debes buscar el símbolo del mundo en la parte inferior derecha de tu barra de control (INTERPRETACIÓN) y dale clic.



#### PASO 2 Escoge tu idioma de preferencia



#### (Solo Teléfono/Tableta)

Si ha entrado desde su teléfono/Tableta, debe:

Buscar el símbolo de tres puntos o "MAS" y luego oprima el interpretación de idiomas y escoja Español

Presiona "DONE" / "LISTO" o "TERMINAR"



#### **Expanded team for enhanced community outreach**









**CLIMATE RESILIENT COMMUNITIES** 

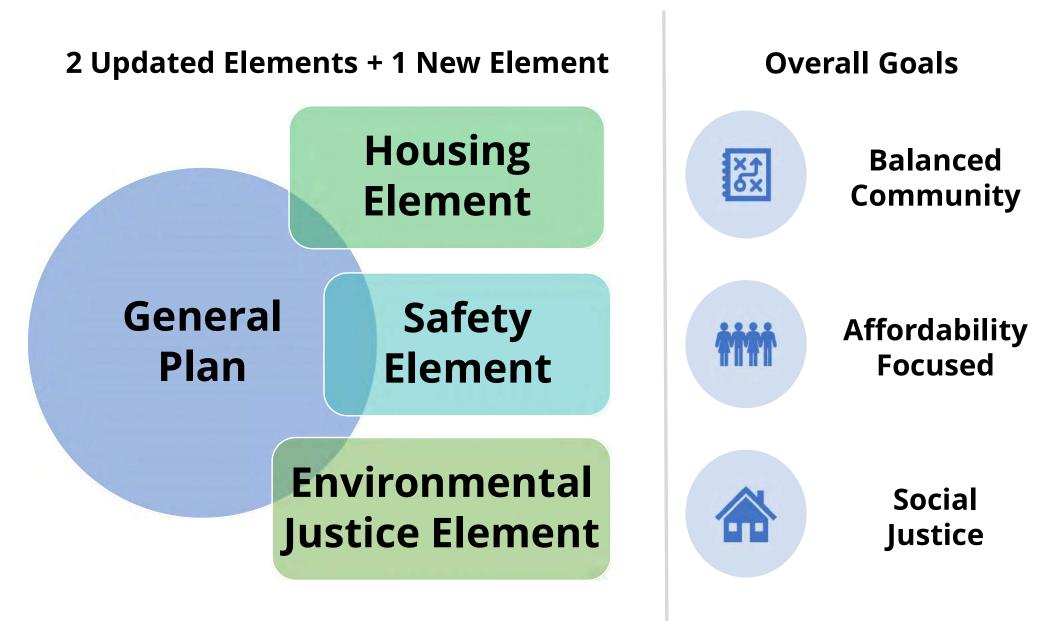
# Overview

- Background
- Environmental Justice (EJ) Element
  - EJ Planning Process
  - EJ Analysis Findings
- Safety Element
  - Local Hazard Mitigation Plan
- Listening Session & Gallery Walkthrough



- Outcomes: We are here to...
  - Provide a baseline understanding of EJ and Safety topics
  - Get community input on areas of Menlo Park with high health or hazard risks
  - Gather community perspectives that supplement technical analysis

### "Housing Element Update" Project





Safety

#### Housing

### **Environmental Justice**

- Updated on 8-year cycle
- Public Review Draft in April (tentative)

# **Environmental Justice**

Housing

### **Environmental Justice (EJ)**

Safety

- New for Menlo Park: Required by state law
- The EJ Element focuses on the neighborhoods in Menlo Park with greater health risks compared to the rest of the City and the State of California due to:
  - Pollution Exposure
  - Environmental Effects
  - Sensitive Populations
  - Socioeconomic Factors



Safety

#### Housing

#### Environmental Justice

- Updated for consistency with state law
- Incorporates countywide Local Hazard Mitigation Plan (referred to as LHMP)

# Outreach

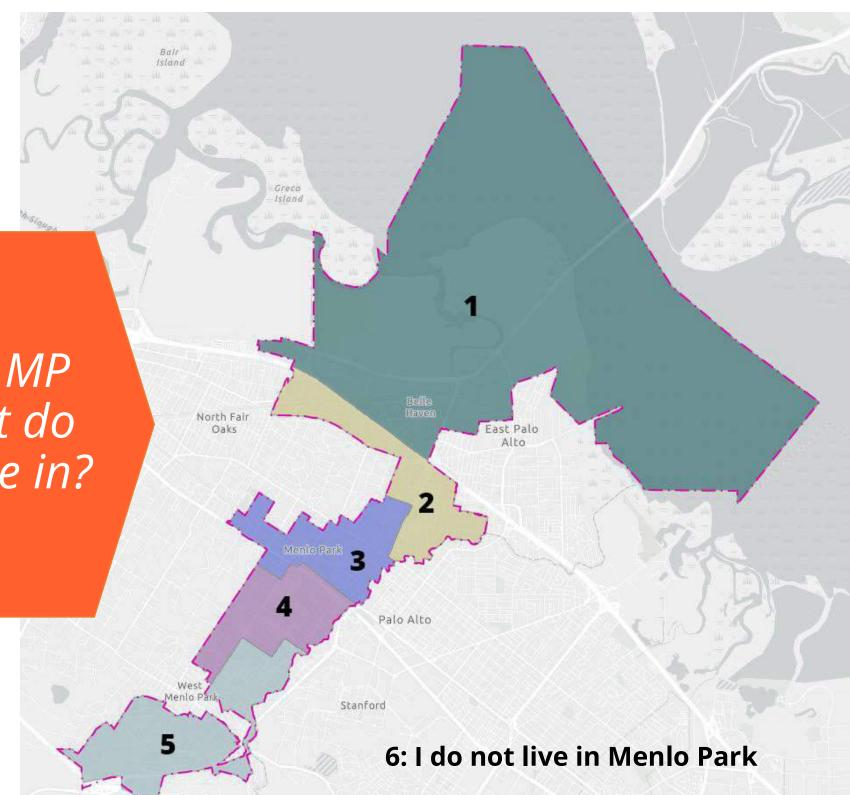


#### MenloPark.org/HousingElement


# LIVE POLLING



*Which MP District do you live in?* 



## **Environmental Justice Element**



# **Environmental Justice**

The fair treatment of people of all races, cultures, and incomes with respect to the development, adoption, implementation, and enforcement of environmental laws, regulations, and policies – AB 1628 (2019)

# Senate Bill 1000 (SB 1000)

The State requires cities to address Environmental Justice in their General Plan in order to reduce the **unique or compounded health risks** in disadvantaged communities.



### A state of complete **physical**, **mental** and **social** well-being and not merely the absence of disease or infirmity.

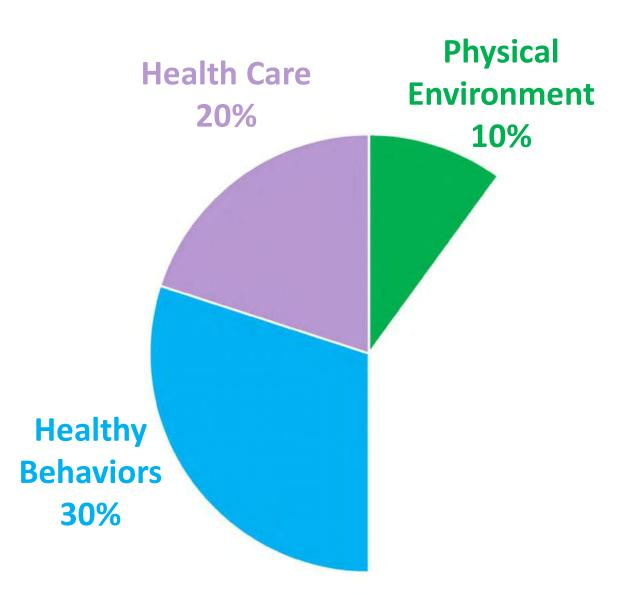
Source: WHO

### **Social Determinants of Health**



Source: CountyHealthRanking.org

## **Social Determinants of Health**

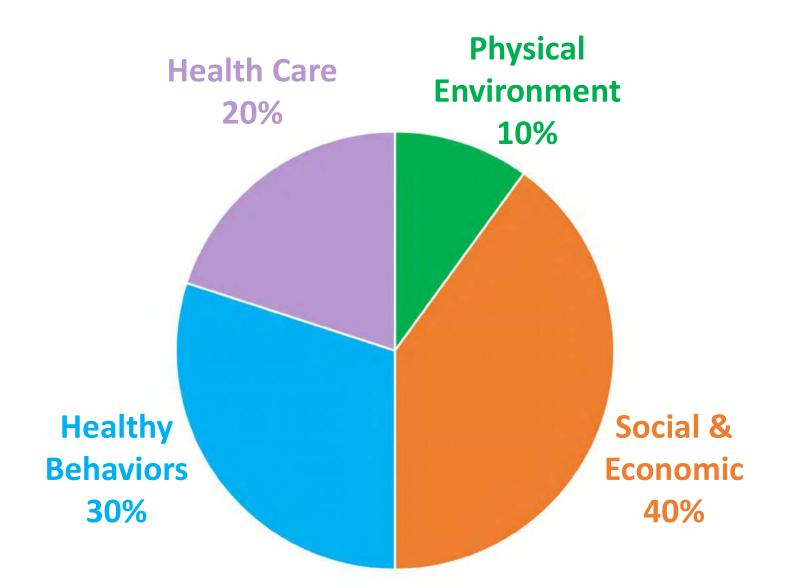


Source: CountyHealthRanking.org

## **Physical Environment**

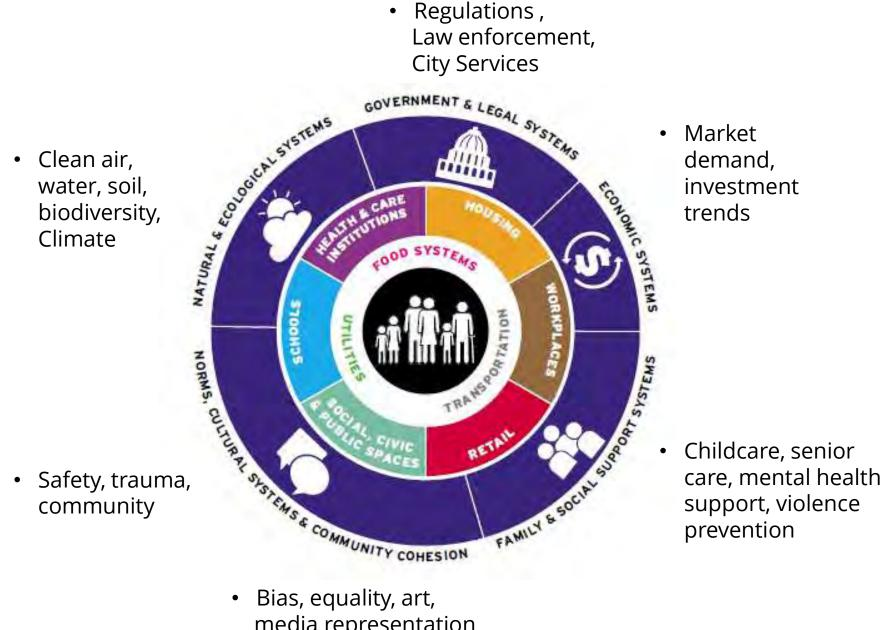


## **Social Determinants of Health**



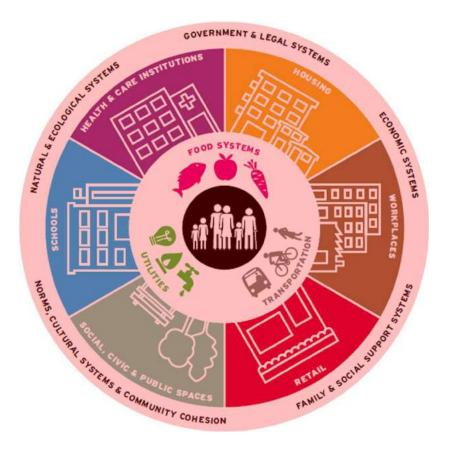
Source: CountyHealthRanking.org

# Systems, Policies, Norms



media representation

# **Environmental Justice**





### **Unhealthy Places**

### **Healthy Places**

# **Environmental Justice**

- Planning Process
  - Step 1: Identify "Disadvantaged Communities"

## "Disadvantaged Community"


# Socially or economically burdened groups of people

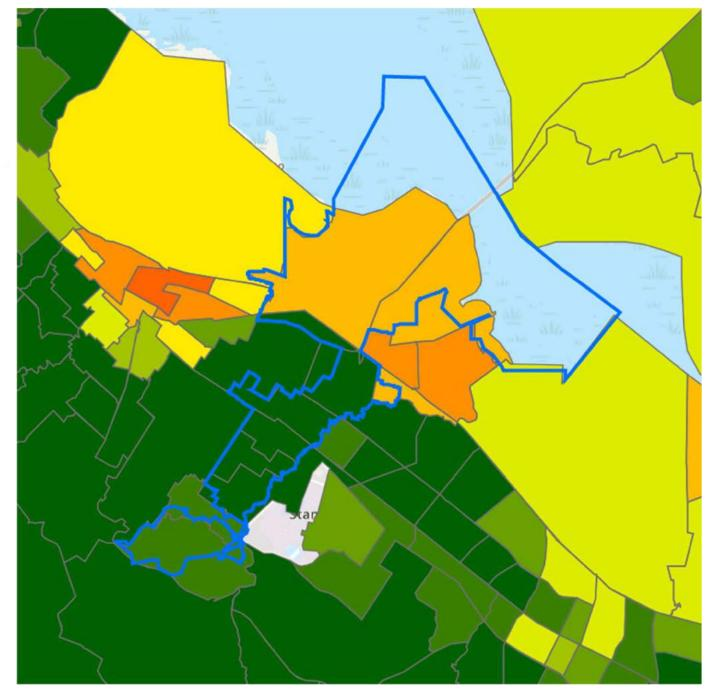
Concentrations of people that are of low income, high unemployment, low levels of homeownership, high rent burden, sensitive populations, or low levels of educational attainment.

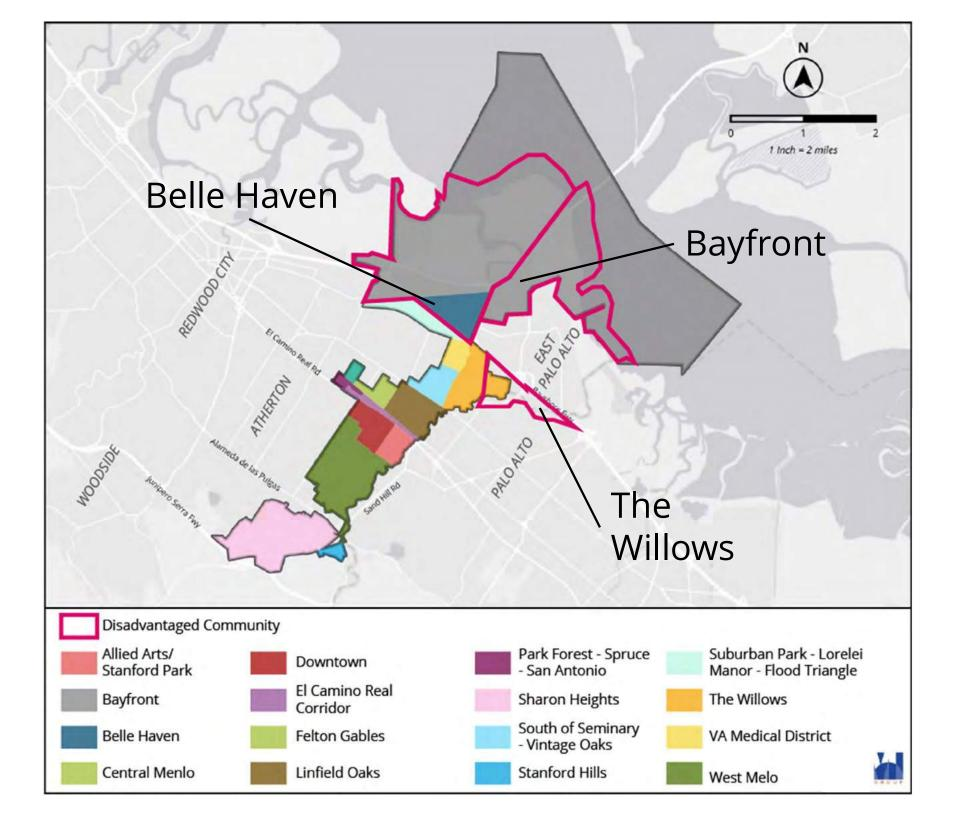
#### Poor Environmental Conditions

High levels of environmental hazards that can lead to negative public health effects, exposure, or environmental degradation.

#### **Overall Percentile**







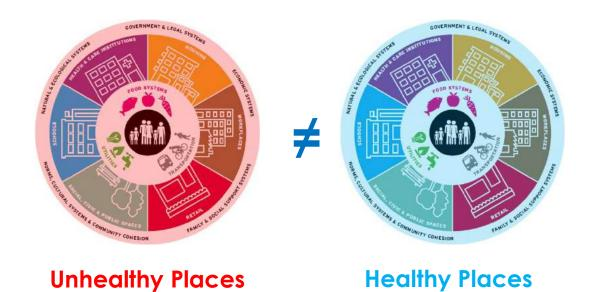
## "Disadvantaged Community"

- Other terms may be used in the EJ Element such as:
  - Underserved Community
  - Impacted Communities
  - EJ Neighborhoods
  - Environmentally Resilient
    Communities
- Same criteria and State status

# **Environmental Justice**

### Planning Process

- Step 1: Identify "Disadvantaged Communities"
- Step 2: Understand the "compounded health risks" in identified neighborhoods



# **Neighborhood Profiles**

#### Description

 Physical characteristics and existing uses

#### **Health Risks**

- Exposure and Environmental conditions
- Socioeconomic and population characteristics

#### **Environmental Conditions**

#### Primary Contributors to Pollution Burden and Major Disparities

Bayfront has overall Pollution Burden scores of 82 (West of Willow/CA-84) and 83 (East of Willow/CA-84), ranking 18<sup>th</sup> (26 points more than the citywide average) and 20<sup>th</sup> (27 points more than the citywide average), respectively.

The three highest indicators and three with greatest disparity from the citywide average, positive or negative, are indicated on the table below.

Indicator	Score				
	West of Willow/CA- 84	Difference from Citywide Average	East of Willow/CA- 84	Difference from Citywide Average	Citywide Average
Overall Pollution Burden	82	+26.2	83	+27.2	55.8
Air Quality: Ozone	9	-0.2	10	+0.8	9.2
Air Quality: PM2.5	16	+0.8	17	+1,8	15.2
Diesel Particulate Matter	88	+26.5	49	-12.5	61.5
Pesticide Use	0	-3.6	0	-3.6	3,6
Toxic Releases from Facilities	32	+4.4	28	+0.4	27.6
Traffic Impacts	94	+33.7	60	-0.3	60.3
Drinking Water Contaminants	69	+2,6	87	+20.6	66.4
Children's Lead Risk from Housing	96	+28.6	99	+31.6	67.4
Cleanup Sites	89	+25.3	82	+18.3	63.7
Groundwater Threats	61	-1.7	98	+35.3	62.7
Hazardous Waste Generators and Facilities	83	+7,4	85	+9.4	75.6
Impaired Water Bodies	0	-37.8	84	+46.2	37.8
Solid Waste Sites and Facilities	63	+45.2	21	+3.2	17.8

Mulphantand Profilms: Bayfroot

the water bodies are considered impaired. These impairments are related to the amount of pollution that has occurred in or near the water body. Groups


Maghdorhood Public Methodology

#### View at MenloPark.org/HousingElement

### Belle Haven + Bayfront District (West): Exposure & Environment Indicators




### **Belle Haven + Bayfront District (West): Population & Socioeconomic Indicators**



### **Bayfront District (East): Exposure & Environment Indicators**




### Bayfront District (East): Population & Socioeconomic Indicators



### The Willows (West): Exposure & Environment Indicators



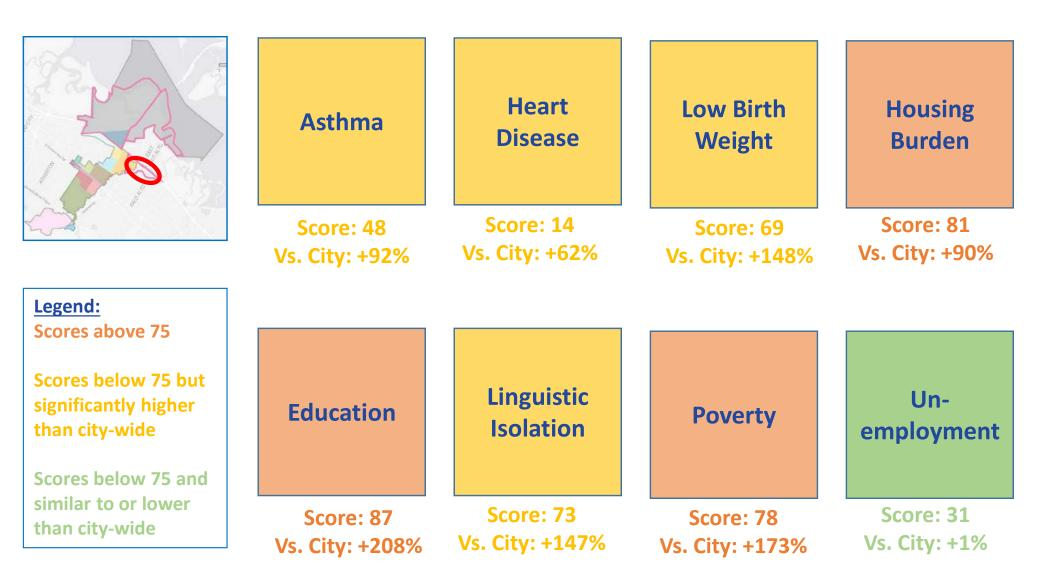
### The Willows (West): Population & Socioeconomic Indicators



### The Willows (East): Exposure & Environment Indicators



## The Willows (East): Population & Socioeconomic Indicators



# Environmental Justice

### Planning Process

- Step 1: Identify "Disadvantaged Communities"
- Step 2: Understand the compounded health risks in identified neighborhoods
- Step 3: Plan for Environmental Justice



Increase Civic Engagement & Prioritize Investments

Reduce Pollution Exposure



Enhance Public Facilities & Incentivize Physical Activity



Improve Healthy Food Access



## Approaches to Achieving Environmental Justice



Reduce Pollution Exposure & Improve air quality

## Approaches to Achieving Environmental Justice





Reduce Pollution Exposure

## Approaches to Achieving Environmental Justice



Improve Healthy Food Access



Reduce Pollution Exposure

## Approaches to Achieving Environmental Justice

Enhance Public Facilities & Incentivize Physical Activity



Improve Healthy Food Access



Increase Civic Engagement & Prioritize Investments

Reduce Pollution Exposure



Achieving Environmental Justice

**Approaches to** 

Enhance Public Facilities & Incentivize Physical Activity



Improve Healthy Food Access

44

# LIVE POLLING



Which of these is the greatest community health need in your neighborhood?


- Ensuring Safe & Sanitary Homes
- Reducing Pollution Exposure
- Improving Healthy Food Access
- Enhancing Public Facilities & Incentivizing Physical Activity
- Other

Do you believe the "Disadvantaged Communities" currently identified are accurate?

- No, there are more
- No, there are fewer
- Yes
- I am not sure

What term could be used in place of "Disadvantaged Communities"?

- a) Frontline Communities
- b) Underserved Communities
- c) Underserved Populations
- d) Impacted Communities
- e) Equity-Priority Communities
- f) I prefer we use the term Disadvantaged Communities





- Senate Bill 379 (2015) requires Safety Element to integrate climate adaptation when updating General Plan
- Requires a vulnerability assessment, adaptation and resilience policies, and feasible implementation measures
- Less neighborhood-specific than EJ Element:
  Focuses on city and its relationship to county and region

### Goals

- Define measures to reduce potential risks from natural and human-made hazards
  - Address climate adaptation and resiliency strategies

## **Local Hazard Mitigation Plan**

San Mateo County's 2021 Multi-Jurisdictional Local Hazard Mitigation Plan (LHMP)

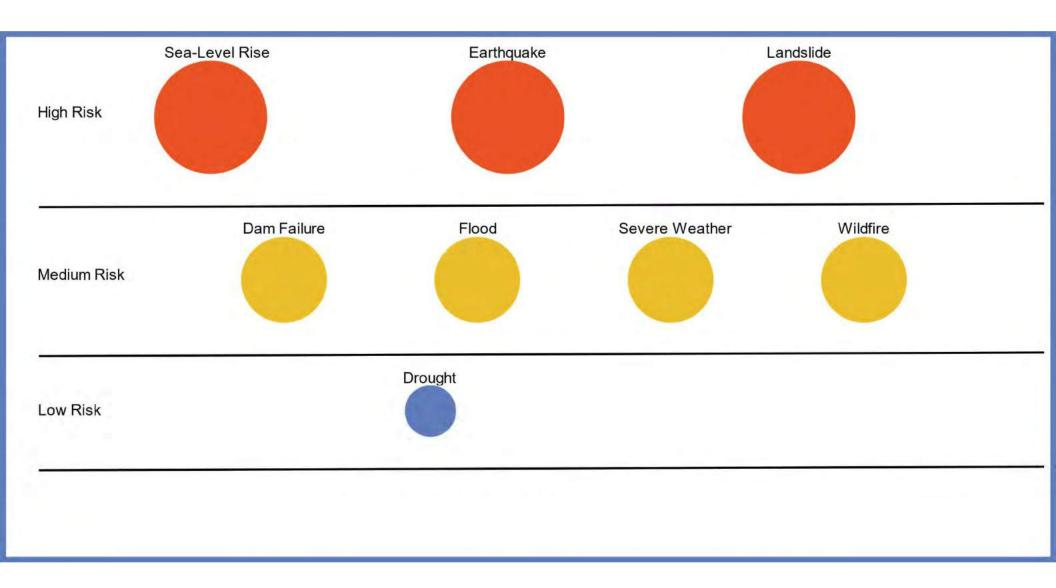
- 36 planning partners, including all 20 cities/townships in the county
- Over 2,000 survey responses received

**Contents – Specific to Menlo Park** 

- Risk and vulnerability assessment of hazards
- Identifies mitigation actions to reduce injury and damage
- Assessment of capability to implement mitigation actions

## Plan Local de Mitigación de Peligros

### **Countywide Hazard Risk Rating**



## LIVE POLLING



Which of these hazards concerns you the most?

- Wildfire and Smoke
- Heatwaves
- Drought Conditions
- Flooding
- Earthquakes
- Sea Level Rise
- Air Quality

## **Coming Soon**

### **Focus Groups in April 2022**

- Latinx community group
- •English-speaking group
- Youth and/or elderly group(s)

### **Community Survey for EJ and Safety Issues**

•Help us develop a survey that receives input for the Menlo Park community

Focus groups to be led by Climate Resilient Communities

MenloPark.org/HousingElement

## **Contact Us**

#### **Climate Resilient Communities**

Violet Wulf-Saena, Executive Director violet.saena@crc.acterra.org

#### **City of Menlo Park**

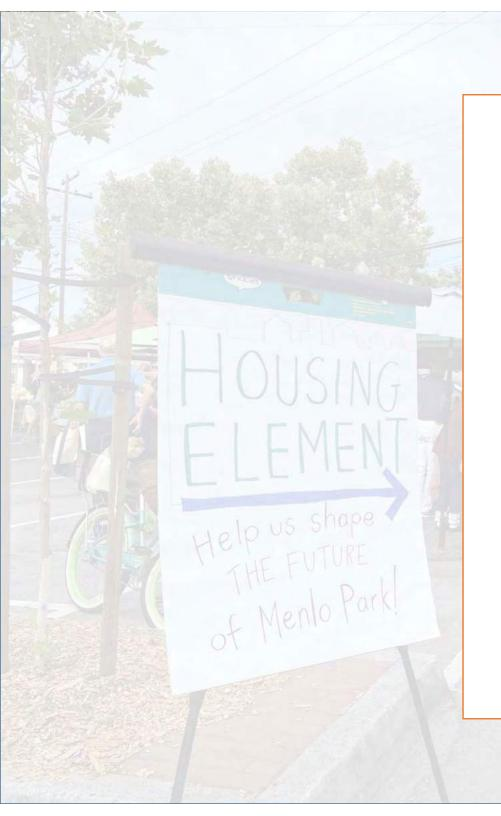
Deanna Chow, Assistant Community Development Director <u>dmchow@menlopark.org</u> Tom Smith, Acting Principal Planner <u>tasmith@menlopark.org</u> Calvin Chan, Senior Planner <u>cchan@menlopark.org</u>

MenloPark.org/HousingElement

## **Gallery Walkthrough**

### Take a look around!

- Several boards add more context to the presentation
- 4 boards ask for your input
- Explore the boards, give your responses, and talk to your neighbors
- <u>tinyurl.com/AprilMPCM</u>



### Thank you for your time!





Questions

**Comments** 

MenloPark.org/HousingElement